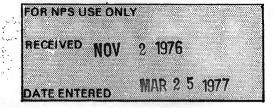


#### UNITED STATES DEPARTMENT OF THE INTERIOR NATIONAL PARK SERVICE

## NATIONAL REGISTER OF HISTORIC PLACES PROPERTY PHOTOGRAPH FORM



### SEE INSTRUCTIONS IN HOW TO COMPLETE NATIONAL REGISTER FORMS TYPE ALL ENTRIES -- IENCLOSE WITH PHOTOGRAPH

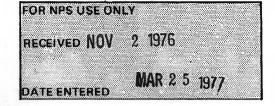
1 NAME		
HISTORIC		
Mobridge Masonic Temple		
2 LOCATION	X	
CITY. TOWN	COUNTY	STATE
Mobridge	Walworth	South Dakota
<b>3 PHOTO REFERENCE</b>		
PHOTO CREDIT Scott Gerloff, Photographer	DATE OF PHOTO	Sept. 1975
NEGATIVE FILED AT Historical Preservation Center Vermillion, South Dakota		
4 IDENTIFICATION		
DESCRIBE VIEW, DIRECTION, ETC. IF DISTRICT, GIVE BUILDING NAME & STREET	1	РНОТО NO. ]

Camera facing south.



#### UNITED STATES DEPARTMENT OF THE INTERIOR NATIONAL PARK SERVICE

### NATIONAL REGISTER OF HISTORIC PLACES PROPERTY PHOTOGRAPH FORM




SEE INSTRUCTIONS IN HOW TO COMPLETE NATIONAL REGISTER FORMS TYPE ALL ENTRIES -- ENCLOSE WITH PHOTOGRAPH

1 NAME	19	· · · · ·
HISTORIC Mobridge Masonic Temple		
AND/OR COMMON		
2 LOCATION		
city, townvicinity ofvicinity of		TATE h Dakota
3 PHOTO REFERENCE PHOTO CREDIT Scott Gerloff, Photographer	DATE OF PHOTO Sept. 19	75
NEGATIVE FILED AT Historical Preservation Center Vermillion, South Dakota		
4 IDENTIFICATION		
DESCRIBE VIEW, DIRECTION, ETC. IF DISTRICT, GIVE BUILDING NAME & ST	IREET PHO	TO NO. 2

Camora facing couthwost



# NATIONAL REGISTER OF HISTORIC PLACES PROPERTY PHOTOGRAPH FORM



SEE INSTRUCTIONS IN HOW TO COMPLETE NATIONAL REGISTER FORMS TYPE ALL ENTRIES -- IENCLOSE WITH PHOTOGRAPH

1 NAME		
HISTORIC		
Mobridge Masonic Temple AND/OR COMMON		
2 LOCATION	1	
CITY, TOWNVICINITY OF	COUNTY	STATE
Mobridge	Walworth	South Dakota
<b>3 PHOTO REFERENCE</b>		
PHOTO CREDIT Scott Gerloff, Photographer	DATE OF PHOTO	Sept. 1975
NEGATIVE FILED AT Historical Preservation Center Vermillion, South Dakota		
4 IDENTIFICATION		
DESCRIBE VIEW, DIRECTION, ETC. IF DISTRICT, GIVE BUILDING NAME & STREET		рното но. 3
Camera facing southwest.		