

Mill Could Zanja Paine Ranch - Crafton Cira - 1890

PROPERTY OF THE NATIONAL REGISTER

DUE MAY 12 1977

NOV 2 3 1976 1 Mill Creek Zanja 2. East of Redlands Calif.

3. photo by Robert Paine father of h. Paine 4. about 1890

5.negative at Mr. Paine's; 400 Walnut Rd. Redlands


6. Looking southerly across Zanja to Taine home. This was when Mill Creek water went all the way down the stream.

photo 1 of 7

San Bernardeno Co.



NOV 2 3 1976 The Mill Creek Zanja
Redlands and Mentone, California Photograph by M. M. Jennings Negative at Jennings, 2724 Mill Creek Road Mentone Cal. 92359 black and white photo taken at 2724 Mill Creek Road. 00 EMAY 12 1977 Photo 2 17 San Bernardino County



Mill Crack Zanja West of Sylva Pack near Free way - Rollands

San Bernardino County


1. Mill Creek Zanja po MAY 12 1977

2. "edlands, Galifornia
3. Photo by Robert Treat Paine NOV 2 3 1976
4. July 1976

5. Negative at home of Mr. Paine, 400, Walnut Rd. Redlands Cal. 92373

6. Looking west just west of Division St to when Zanja goes under Interstate 10. This portion to I 10 could be included, but is not beautiful.

proto 3/7



Mill Crub sanja Splan Park - Re Mands

PROPERTY OF THE NATIONAL REGISTER

D 0 € MAY 12 1977

1. Mill Creek Zania.
2. Redlands Callifornia
3. Photo by Robert Treat Paine - NOV 2 3 1976 14. July 1976
5. Negative at Paine home, 400 Walnut Road. Hedlands, Cal. 92373
6. Looking east where Zanja leaves Sylvan Park

just east of Division St. Park in background

Photo 4 of 7 San Bernardano County



Mill Cruy 29nja Pains Ranch - Crafton


PROPERTY OF THE MATIONAL REGISTER

Dan Bernardino County

DOE MAY 12 1977

- 1. Mill Creek Zanja
- 2. East of Redlands, California NOV 2 3 1976 3. Photo by Robert Treat Paine
- 4. July 1976
- 5. Negative at home of Mr. Paine, 400 Walnut Road, Redlands Cal. 92373
- 6. Looking east where Zanja crosses the Paine Ranch. The bridge is not part of original Zanja m 1820; but has been there

Photo 5 017



The Mill Creek Zanja Redlands and Mentone, California Photograph by Art Miller 1976 Negative at Art Miller, 455 Judson St. Redlands Cal. 92373 photo taken at University of Redlands Campus NOV 2 3 1976 MAY 1 2 1977



1. Mill Creek Zanja 2. Mentone, California NOV 2 3 1976

3. San Bernardino Municipal Water District

4. June 19, 1974

5. Negative at San Sernardino Valley Municipal Water District,1350 S. "E" St. San Bernardino Crafton

6. Near Garnet Ave. water destined for/reservoir

Mill Creek Zanja near Garnet Ave. Mentone, Calif. Looking East. Am Bernauden Ce.

SAN BERNARDINO VALLEY
MUNICIPAL WATER DISTRICT

DATE 6-19-74 PROJECT Dreenbelt Project

NEG. NO. 3976 PHOTOGRAPHER SUC

SBVMWD PHOTO CREDIT WOULD BE APPRECIATED

Photo 7 0/7