

# UNITED STATES DEPARTMENT OF THE INTERIOR NATIONAL PARK SERVICE

#### NATIONAL REGISTER OF HISTORIC PLACES

PROPERTY PHOTOGRAPH FORM

(Type all entries - attach to or en close with photograph)

Y. NAME Cades Cove Historic Di	lstri'ct	
СОММОЙ	AND/OR HISTORIC	NUMERIC CODE (Assigned by NPS)  JUL 13 1977
Tipton Oliver Apiary	Same	
2. LOCATION		
STATE	COUNTY	TOWN
Tennessee	Blount	Cades Cove
STREET AND NUMBER		
10 miles southwest o	f Townsend	
3. PHOTO REFERENCE		
PHOTO CREDIT	DATE	Sugarlands Visitor Cente
Menning	10/68	GSMNP
4. IDENTIFICATION		
DESCRIBE VIEW, DIRECTION, ETC.		RECEIVED
View of the structur	e from the south end	FEB 1 3 1976
		NATIONAL REGISTER
	7	William To
		GPO 932-009



### UNITED STATES DEPARTMENT OF THE INTERIOR NATIONAL PARK SERVICE

#### NATIONAL REGISTER OF HISTORIC PLACES

#### PROPERTY PHOTOGRAPH FORM

(Type all entries; - attach to or enclose with photograph)

1. NAME	-	
COMMON	AND/OR HISTORIC	NUMERIC CODE (Assigned by NPS)
Cades Cove Historic District Tipton Oliver House	Same .	JUL 13 15/7
2. LOCATION		
Tennessee	Blount	Cades Cove
STREET AND NUMBER		
10 miles southwest of	Townsend	
3. PHOTO REFERENCE	the special organic	
PHOTO CREDIT	DATE	NEGATIVE FILED AT
Madden	10/68	Sugarlands Visitor Cent
4. IDENTIFICATION		(3)
View of the southeast	t corner of the s	tructure FEB 1 3 1976
		MARTIONAL REGISTER
		GP0 932:009



UNITED STATES DEPARTMENT OF THE INTERIOR NATIONAL PARK SERVICE FORM 10-301 A (6/72) NATIONAL REGISTER OF HISTORIC PLACES PROPERTY PHOTOGRAPH FORM (Type all entries - attach to or enclose with photograph) 1. NAME Cades Cove Historic District NUMERIC CODE (Assigned by NPS) COMMON AND/OR HISTORIC Tipton Oliver JUL 1 3 1977 Same Blacksmith Shop 2. LOCATION COUNTY TOWN STATE Cades Cove Blount Tennessee STREET AND NUMBER 10 miles southwest of Townsend 3. PHOTO REFERENCE PHOTO CREDIT NEGATIVE FILED AT DATE Sugarlands Visitor Center 10/68 GSMNP Madden 4. IDENTIFICATION DESCRIBE VIEW, DIRECTION, ETC. RECEIVEL View of the southwest corner of the structure FEB 1 3 1976



UNITED STATES DEPARTMENT OF THE INTERIOR NATIONAL PARK SERVICE

NATIONAL REGISTER OF HISTORIC PLACES

	PROPERTY PHOTOGRAPH FORM	
	Il entries - attach to or en close with	photograph)
1. NAME		
СОММОЙ	AND/OR HISTORIC	NUMERIC CODE (Assigned by NPS)
Cades Cove Historic District		
Tipton Oliver Barn	Same	JUL 1 3 1977
2. LOCATION		Mark Control of the C
STATE	COUNTY	TOWN
Tennessee	Blount	Cades Cove
10 miles southwe	est of Townsend	
3. PHOTO REFERENCE		· · · · · · · · · · · · · · · · · · ·
PHOTO CREDIT	DATE	NEGATIVE FILED AT
Madden	10/68	Sugarlands Visitor Center
4. IDENTIFICATION		
View of southeast co	orner of the structure	RECEIVED FEB 1 3 1976
		MATION 1976



# UNITED STATES DEPARTMENT OF THE INTERIOR NATIONAL PARK SERVICE

# NATIONAL REGISTER OF HISTORIC PLACES

	PROPERTY PHOTOGRAP	
(Type al	ll entries - attach to or encl	ose with photograph)
1. NAME	;	
СОММОИ	AND/OR HISTORIC	NUMERIC CODE (Assigned by NPS)
Cades Cove Historic District		<b>JUL</b> 1 3 1977
Carter Shields House	Same	
2. LOCATION		
STATE	COUNTY	TOWN
Tennessee	Blount	Cades Cove .
STREET AND NUMBER		
10 miles southwest of	Townsend	
3. PHOTO REFERENCE		The state of the s
PHOTO CREDIT	DATE	NEGATIVE FILED AT
	440	Sugarlands, Visitor Center
Madden .	10/68	GSMNP 19
4. IDENTIFICATION		
DESCRIBE VIEW, DIRECTION, ETC.		
		RECEIVED .
Northeast corner of s	tructure	
		Z FEB 1 3 1976
		G FEB
		NATIONAL AS
		NATION REGISTER
		31 151
t —	<u> </u>	1 = 1 = 1 = 1 = 1 = 1 = 1 = 1 = 1 = 1 =



UNITED STATES DEPARTMENT OF THE INTERIOR NATIONAL PARK SERVICE FORM 10-301 A NATIONAL REGISTER OF HISTORIC PLACES PROPERTY PHOTOGRAPH FORM (Type all entries - attach to or enclose with photograph) 1. NAME Cades Cove Historic District COMMON AND/OR HISTORIC NUMERIC CODE (Assigned by NPS) Henry Whitehead JUL 1 3 1977 Smokehouse Same 2. LOCATION STATE COUNTY TOWN Blount Cades Cove Tennessee 10 miles southwest of Townsend DATE NEGATIVE FILED AT Sugarlands Visitor Center 10/68 GSMN Madden

STREET AND NUMBER 3. PHOTO REFERENCE PHOTO CREDIT 4. IDENTIFICATION DESCRIBE VIEW, DIRECTION, ETC. RECEIVED FEB 1 3 197**6** View of the northwest corner of the structure NATIONAL



### UNITED STATES DEPARTMENT OF THE INTERIOR NATIONAL PARK SERVICE

# PROPERTY PHOTOGRAPH FORM

(Type all entries - attach to or enclose with photograph)

1. NAME Cades Cove Historic D	istrict	
СОММОИ	AND/OR HISTORIC	NUMERIC CODE (Assigned by NPS)
Henry Whitehead House	Same	JUL 1 3 1977
2. LOCATION		
STATE	COUNTY	TOWN
<u>Tennessee</u>	Blount	Cades Cove
STREET AND NUMBER		
10 miles southwest	t of Townsend	
3. PHOTO REFERENCE		
PHOTO CREDIT	DATE	Sugarlands Vissitor Cente
Madden	10/68	GSMNP
4. IDENTIFICATION		
DESCRIBE VIEW, DIRECTION, ETC.		RECEIVED
View of southeast corr	ner of structure show	ving breezeway FEB 1 3 1976
	ng n	NATIONAL REGISTER
		Talle.



### UNITED STATES DEPARTMENT OF THE INTERIOR NATIONAL PARK SERVICE

# NATIONAL REGISTER OF HISTORIC PLACES

(Type	PROPERTY PHOTOGRAPH all entries - attach to or enclosed	
1. NAME	- area - area - to or en cros	se with photograph)
Cades Cove Historic District	AND/OR HISTORIC	NUMERIC CODE (Assigned by NPS)  JUL 1 3 1977
Peter Cable Granary	Same	JOL 19 13//
2. LOCATION		
STATE	COUNTY	TOWN
Tenn <b>e</b> ssee	Blount	Cades Cove
STREET AND NUMBER		
10 miles southwes	t of Townsend	
маdden	10/68	Sugarlande Visitor Cent
4. IDENTIFICATION .		
Northeast corner of	the structure	FEB 1 3 1976  NATIONAL REGISTIER



(6/72)

UNITED STATES DEPARTMENT OF THE INTERIOR NATIONAL PARK SERVICE

NATIONAL REGISTER OF HISTORIC PLACES

PROPERTY PHOTOGRAPH FORM


(Type all entries - attach to or enclose with photograph)

1. NAME		
COMMON	AND/OR HISTORIC	NUMERIC CODE (Assigned by NPS)
Cades Cove Historic District		JUL 1 3 1977
Peter Cable Smokehouse	Same	301 13 13/1
2. LOCATION		
STATE	COUNTY	TOWN
Tennessee	Blount	Cades Cove
10 miles sou	thwest of Townsend	
3. PHOTO REFERENCE		
PHOTO CREDIT	DATE	Sugarlands Visitor Center
Madden	10/68	GSMNP
4. IDENTIFICATION		

DESCRIBE VIEW, DIRECTION, ETC.

View of southwest corner of the structure

RECEIVED FEB 1 3 1976 NATIONAL REGISTER



FORM 10-301 A (6/72)

UNITED STATES DEPARTMENT OF THE INTERIOR NATIONAL PARK SERVICE

NATIONAL REGISTER OF HISTORIC PLACES

PROPERTY PHOTOGRAPH FORM

(Type al	I entries - attach to or enclose with	h photograph)
1. NAME		
соммон	AND/OR HISTORIC	NUMERIC CODE (Assigned by NPS)
Cades Cove Historic District		
Peter Cable House	Same	JUL 1 3 1977
2. LOCATION		
STATE	COUNTY	томи
Tennessee	Blount	Cades Cove
STREET AND NUMBER		
10 miles southwes	t of Townsend	
3. PHOTO REFERENCE		
PHOTO CREDIT	DATE	NEGATIVE FILED AT
· · · · · · · · · · · · · · · · · · ·		Sugarlands Visitor Center
Madden	10/68	GSMNP
4. IDENTIFICATION .		/37
DESCRIBE VIEW, DIRECTION, ETC.		FEB 1 3 1976
•		/S-7 - NECEIVED
Northeast corner	of the structure	H FEB 12
NOT OHERD COLLIE		1976
	·	11-1
	•	NATIONAL E8
•		REGISTER 18
	and the same of th	
	- A	12711110
	<i>5</i>	




### UNITED STATES DEPARTMENT OF THE INTERIOR NATIONAL PARK SERVICE

### NATIONAL REGISTER OF HISTORIC PLACES

PROPERTY PHOTOGRAPH FORM

(Type	all entries - attach to or enclose with	photograph)
1. NAMECades Cove Historic Dis	trict	
COMMON	AND OR HISTORIC	NUMERIC CODE (Assigned by NPS)
Cable Mill Drive-through Barn	Same	JUL 1 3 1977
2. LOCATION		
Tennessee	Blount	Cades Cove
STREET AND NUMBER		
10 miles southwest	of Townsend	
3. PHOTO REFERENCE		
PHOTO CREDIT	DATE	Sugarlands Visitor Cente
Madden	10/68	GSMNP GSMNP
4. IDENTIFICATION		0.5
View of northeast co	orner of structure	RECEIVED FEB 1 3 1976 NATIONAL REGISTER
		GPO 932-009



UNITED STATES DEPARTMENT OF THE INTERIOR FORM 10-301 A NATIONAL PARK SERVICE (6/72) NATIONAL REGISTER OF HISTORIC PLACES PROPERTY PHOTOGRAPH FORM (Type all entries, - attach to or enclose with photograph) 1. NAME COMMON AND/OR HISTORIC NUMERIC CODE (Assigned by NPS) Cades Cove Historic District 13 1977 Tipton Oliver Smokehouse Same 2. LOCATION STATE COUNTY TOWN Blount Tennessee Cades Cove STREET AND NUMBER 10 miles southwest of Townsend 3. PHOTO REFERENCE PHOTO CREDIT DATE NEGATIVE FILED AT Sugarlands Visitor Cente: 10/68 Madden GSMNP 4. IDENTIFICATION DESCRIBE VIEW, DIRECTION, ETC. View of the Southwest corner of the building RECEIVED FEB 1 3 1976 NATIONAL REGISTER




FORM 10-301 A (6/72)

#### UNITED STATES DEPARTMENT OF THE INTERIOR NATIONAL PARK SERVICE

#### NATIONAL REGISTER OF HISTORIC PLACES

PROPERTY PHOTOGRAPH FORM (Type all entries - attach to or en close with photograph)

1. NAME		K. o Marine
COMMON .	AND/OR HISTORIC	NUMERIC CODE (Assigned by NPS)
Cades Cove Historic District Tipton Oliver Wood Shed	Same	JUL 13 1977
2. LOCATION	The state of the s	C 1
Tennessee	Blount	Cades Cove
STREET AND NUMBER		
10 miles sout	hwest of Townsend	و المراج
3. PHOTO REFERENCE	- 3-	
PHOTO CREDIT	DATE	Sugarlands Visitor Cent
Easterby	6/73	GSMNP (1997)
4. IDENTIFICATION	·	(8)
View from the south	vest corner of the st	FED 13 19/0




#### UNITED STATES DEPARTMENT OF THE INTERIOR

## NATIONAL REGISTER OF HISTORIC PLACES

PROPERTY PHOTOGRAPH FORM

(Type all entries - attach to or enclose with photograph)

(1)000	the charge of the charge with particular par	- said-abil
1. NAME		
COMMON .	AND/OR HISTORIC	NUMERIC CODE (Assigned by NPS)
Cades Cove Historic District		1111 4 0 4077
Tipton Oliver Corn Crib	Same	JUL 1 3 1977
2. LOCATION		
STATE	COUNTY	TOWN
Tennessee	Blount	Cades Cove
STREET AND NUMBER		
		4
10 miles southwe	est of Townsend	
3. PHOTO REFERENCE	·	
PHOTO CREDIT	DATE	NEGATIVE FILED AT Sugarlands Visitor Cent
	The same and the s	
Madden	10/68	GSMNP
4. IDENTIFICATION		184
DESCRIBE VIEW, DIRECTION, ETC.		
	·	RECEIVED
Wiew of neathwest	corner of the structure	
view of northwest	corner or the structure	FEB 1 3 1976
		NATIONAL A
- 90		REGISTER
	- 6	WED MEDICAL STATE OF THE STATE
		10



# UNITED STATES DEPARTMENT OF THE INTERIOR NATIONAL PARK SERVICE

### NATIONAL REGISTER OF HISTORIC PLACES

(Type a	PROPERTY PHOTOGRAPH FOR 11 entries - attach to or en close wi	
1. NAME		- Francisco
Common Cades Cove Historic District	AND/OR HISTORIC	NUMERIC CODE (Assigned by NPS)
John P. Cable Mill	Same	JUL 1 3 1977
2. LOCATION		
Tennessee	Blount	Cades Cove
TETHICAGE	Diodito	. J. Jakes Jove
10 miles southwest 3. PHOTO REFERENCE PHOTO CREDIT  Madden	of Townsend	NEGATIVE FILED AT Sugarlands Visitor Cente
. IDENTIFICATION		Tooming to the state of the sta
View of the west face	of the structure	RECEIVED FEB 1 3 1976 NATIONAL REGISTER



### UNITED STATES DEPARTMENT OF THE INTERIOR NATIONAL PARK SERVICE

# PROPERTY PHOTOGRAPH FORM

(Type all entries - attach to or enclose with photograph)

· (1)po u		
1. NAME	/ TAND/OR HISTORIC'	NUMERIC CODE (Assigned by NPS)
Cades Cove Historic District	AND OR HISTORIC	
	G-wa	JUL 1 3 1977
John Cable Smokehouse	Same	
2. LOCATION		
STATE	COUNTY	TOWN
Tennessee	Blount	Cades Cove
STREET AND NUMBER		
	0.	
10 miles southwest of	Townsend	· · · · · · · · · · · · · · · · · · ·
3. PHOTO REFERENCE	1	
PHOTO CREDIT	DATE	NEGATIVE FILED AT
	Box - M. Consulting of the Section Sec	Sugarlands Visitor Cent
Madden	10/68	GSMNP
4. IDENTIFICATION		ć V
DESCRIBE VIEW, DIRECTION, ETC.		DECEMBE
		RECEIVED \(\frac{1}{2}\)
		7- FEB 1 3 1976 F
View of the north co	rner of the structure	- 1 LB ± 3 13/0
	•	1-8/
		\\\\\\\\\\\\\\\\\\\\\\\\\\\\\\\\\\\\\\
•	-2	REGISTER
	-	
	Ė	10
		(=110)
		GPO 932-009



#### UNITED STATES DEPARTMENT OF THE INTERIOR NATIONAL PARK SERVICE

#### NATIONAL REGISTER OF HISTORIC PLACES PROPERTY PHOTOGRAPH FORM

(Type all entries - attach to or enclose with photograph)			
1. NAME	· Aller		
Cades Cove Historic District	AND/OR HISTORIC	JUL 13 1977	
John Cable Corn Crib	Same	302 10 1077	
2. LOCATION			
STATE	COUNTY	TOWN	
Tennessee	Blount	Cades Cove	
STREET AND NUMBER	the second secon	And a superior and address of the superior and a su	
10 miles southwes	st of Townsend		
3. PHOTO REFERENCE			
PHOTO CREDIT	DATE	NEGATIVE FILED AT	
Madden	10/68	Sugarlands Visitor Center	

4. IDENTIFICATION . DESCRIBE VIEW, DIRECTION, ETC.

View of the southeast corner of structure

FEB 1 3 1976



FORM 10-301 A (6/72)

#### UNITED STATES DEPARTMENT OF THE INTERIOR NATIONAL PARK SERVICE

### NATIONAL REGISTER OF HISTORIC PLACES

PROPERTY BUOTOCOADU CODA

PROFERIT PHOTOGRAPH	
all entries - attach to or en clo	se with photograph)
AND/OR HISTORIC	NUMERIC CODE (Assigned by NPS)
Same	JUL 1 3 1977
COUNTY	. TOWN
Blount	Cades Cove.
of Townsend	*
DATE	NEGATIVE FILED AT
	Sugarlands Visitor Cente
10/68	GSMNP
	57
	RECEIVED F
of structure	
	2- FEB 1 3 1976 >
	日 19/6 / 15
	The surround for
•	NATIONAL
and "	REGISTER
	Same    COUNTY   Blount  Of Townsend



## UNITED STATES DEPARTMENT OF THE INTERIOR NATIONAL PARK SERVICE

### NATIONAL REGISTER OF HISTORIC PLACES

PROPERTY PHOTOGRAPH FORM

(T	ype all entries - attach to or enclos	e with photograph)
1. NAME Cades Cove Historic		
Missionary Baptist	AND/OR HISTORIC	NUMERIC CODE (Assigned by NPS)
Church	Same	JUL 1 3 1977
2. LOCATION		
STATE .	COUNTY	TOWN
Tennessee	Blount	Cades Cove
10 miles southwes 3. PHOTO REFERENCE PHOTO CREDIT	DATE	NEGATIVE FILED AT
Madden	10/68	Sugarlands Visitor Center
4. IDENTIFICATION .		
Southeast corner of		RECEIVED

GPO 932-009

NATIONAL REGISTER



FORM 10-301 A (6/72)

#### UNITED STATES DEPARTMENT OF THE INTERIOR NATIONAL PARK SERVICE

#### NATIONAL REGISTER OF HISTORIC PLACES

PROPERTY PHOTOGRAPH FORM

	(Type all entries - attach to or enclose wit	th photograph)
1. NAME		
Cades Cove Historic Di	strict AND/OR HISTORIC	NUMERIC CODE (Assigned by NPS)
Methodist Church	Same	JUL 1 3 1977
2. LOCATION		
Tennessee	Blount	Cades Cove
STREET AND NUMBER		
10 miles southwe	st of Townsend	
3. PHOTO REFERENCE		
Рното сверіт Madden	10/68	Sugarlands Visitor Center
4. IDENTIFICATION .		THE PARTY OF THE P
DESCRIBE VIEW, DIRECTION, ETC.  Northwest	corner of the structure	RECEIVED  FEB 1 3 1976  NATIONAL REGISTER
		THE THE



#### FORM 10-301 A (6/72)

#### UNITED STATES DEPARTMENT OF THE INTERIOR NATIONAL PARK SERVICE NATIONAL REGISTER OF HISTORIC PLACES

# PROPERTY PHOTOGRAPH FORM

(Type all entries - attach to or enclose with photograph)

1. NAME		
COMMON	AND/OR HISTORIC	NUMERIC CODE (Assigned by NPS)
Cades Cove Historic Dist	rict	1111 1 1 1077
Primitive Baptist Chu	arch same	JUL 1 3 1977
2. LOCATION		
STATE .	COUNTY	TOWN
Tennessee	Blount	Cades Cove
10 miles southwest	of Townsend	
3. PHOTO REFERENCE		
PHOTO CREDIT	DATE	Sugarlands Visitor Center
Madden	10/68	GSMNP
4. IDENTIFICATION .		
DESCRIBE VIEW, DIRECTION, ETC.		/SY

Northeast corner of structure

GPO 931.009



#### UNITED STATES DEPARTMENT OF THE INTERIOR NATIONAL PARK SERVICE FORM 10-301 A (6/72) NATIONAL REGISTER OF HISTORIC PLACES PROPERTY PHOTOGRAPH FORM (Type all entries - attach to or enclose with photograph) 1. NAME AND/OR HISTORIC NUMERIC CODE (Assigned by NPS) COMMON Cades Cove Historic District Elijah Oliver JUL 1 3 1977 Leige Oliver Springhouse Springhouse 2. LOCATION COUNTY STATE TOWN Cades Cove Blount Tennessee STREET AND NUMBER 10 miles southwest of Townsend NEGATIVE FILED AT DATE Sugarlands Visitor Center 10/68 Menning GSMNP 4. IDENTIFICATION DESCRIBE VIEW, DIRECTION, ETC. View of southeast corner showing dug-out log gutte leading

3. PHOTO REFERENCE PHOTO CREDIT FEB 1 3 1976 springhouse GPO 932-009



#### UNITED STATES DEPARTMENT OF THE INTERIOR FORM 10-301 A NATIONAL PARK SERVICE ...

# NATIONAL REGISTER OF HISTORIC PLACES

PROPERTY PHOTOGRAPH FORM

COMMON		
COMMON .	AND/OR HISTORIC	NUMERIC CODE (Assigned by NPS)
Cades Cove Historic District Leige Oliver Smokehouse	Elijah Oliver Smokeho	use JUL 1 3 1977
LOCATION		
STATE	COUNTY	TOWN
Tennessee	Blount	Cades Cove
STREET AND NUMBER		

	10	miles	southwest	of	Townsend
~					

3. PHOTO REFERENCE

PHOTO CREDIT

DATE

NEGATIVE FILED AT GSMNP

Sugarlands Visitor Center

Menning 4. IDENTIFICATION


10/68

DESCRIBE VIEW, DIRECTION, ETC. View of the South corner of the structure

(6/72)



UNITED STATES DEPARTMENT OF THE INTERIOR FORM 10-301 A NATIONAL PARK SERVICE (6/72)NATIONAL REGISTER OF HISTORIC PLACES PROPERTY PHOTOGRAPH FORM (Type all entries - attach to or enclose with photograph) 1. NAME Cades Cove Historic District COMMON AND/OR HISTORIC NUMERIC CODE (Assigned by NPS) JUL 13 1977 Elijah Oliver Corn Crib Leige Oliver Corn Crib 2. LOCATION STATE COUNTY TOWN Tennessee Blount Cades Cove STREET AND NUMBER 10 miles southwest of Townsend 3. PHOTO REFERENCE PHOTO CREDIT DATE NEGATIVE FILED AT Sugarlands Visitor Center Menning 10/68 GSMNP 4. IDENTIFICATION DESCRIBE VIEW, DIRECTION, ETC. View of the southwest corner of the structure RECEIVED FEB 1 3 1976 NATIONAL REGISTER GP.0 932-009



### UNITED STATES DEPARTMENT OF THE INTERIOR NATIONAL PARK SERVICE

# NATIONAL REGISTER OF HISTORIC PLACES PROPERTY PHOTOGRAPH FORM

PROPERTY PHOTOGRAPH FORM

1. NAME	* .	
COMMON	AND/OR HISTORIC	NUMERIC CODE (Assigned by NPS)
Cades Cove Historic District		
Leige Oliver Barn	Elijah Oliver Barn	JUL 13 1977
2. LOCATION		
STATE	COUNTY	TOWN
Tennessee	Blount	Cades .Cove
10 miles southwest		
3. PHOTO REFERENCE	of Townsend	
3. PHOTO REFERENCE		NEGATIVE FILED AT Sugarlands Visitor Cente
3. PHOTO REFERENCE	0.00	
3. PHOTO REFERENCE PHOTO CREDIT  Menning	DATE	Sugarlands Visitor Center
3. PHOTO REFERENCE PHOTO CREDIT  Menning  4. IDENTIFICATION	DATE	Sugarlands Visitor Center
3. PHOTO REFERENCE PHOTO CREDIT  Menning  4. IDENTIFICATION	DATE	Sugarlands Visitor Center
3. PHOTO REFERENCE PHOTO CREDIT	10/68	Sugarlands Visitor Cente

lew of the northeast corner of the structure

FEB 1 3 1976
MATIONAL
REGISTER



### UNITED STATES DEPARTMENT OF THE INTERIOR NATIONAL PARK SERVICE

# NATIONAL REGISTER OF HISTORIC PLACES

#### PROPERTY PHOTOGRAPH FORM

(Type all entries - attach to or enclose with photograph)

		. 9 17
1. NAME		
COMMON	AND/OR HISTORIC	NUMERIC CODE (Assigned by NPS)
Cades Cove Historic Distric	et	
Leige Oliver House	Elijah Oliver House	JUL 1 3 1977
2. LOCATION		
STATE	COUNTY	TOWN
Tennessee	Blount	Cades Cove
STREET AND NUMBER		
	has been added study. Applican	
10 miles southwe	est of Townsend	
3. PHOTO REFERENCE		+ -
PHOTO CREDIT	DATE	NEGATIVE FILED AT
		Sugarlands Visitor Cente
Menning	10/68	GSMNP STILL
4. IDENTIFICATION		
DESCRIBE VIEW, DIRECTION, ETC.		(3)
		PECTE
Southwest corner vi	lew of the structure	RECEIVED
		FEB 12 to
		FEB 1 3 1976
		NATIONAL A
		REGISTER
		100
	***	VISTORIA
_		GPO 932,000




#### UNITED STATES DEPARTMENT OF THE INTERIOR ,NATIONAL PARK SERVICE

#### NATIONAL REGISTER OF HISTORIC PLACES

PROPERTY PHOTOGRAPH FORM

(Type all entries - attach to or enclose with photograph

	e all entries - attach to or end	lose with pr	iotographi
1. NAME Cades Cove Historic I	)ISTRICT AND/OR HISTORIC		NUMERIC CODE (Assigned by NPS)
COMMON	AND/OR HISTORIC	1	
/			JUL 1 3 1977
John Oliver House	Same	(	302 2
2. LOCATION			
STATE	COUNTY		TOWN
Tennessee	Blount		Cades Cove
STREET AND NUMBER			
•	`		
10 miles sout	hwest of Townsend	- ' '	
3. PHOTO REFERENCE			-
PHOTO CREDIT	DATE		NEGATIVE FILED AT
			Sugarlands Visitor Cente
Madden	10/68		GSMNP (4)
4. IDENTIFICATION .			
DESCRIBE VIEW, DIRECTION, ETC.			159
			RECEIVED (1)
View of southwest	corner of cabin		[ <del>-</del> ]
			FEB 1 3 1976
	. •		J
The state of the s			NATIONAL E
	7 . <u></u> .		REGISTER
	**		LITTE
			GPO 932-009



UNITED STATES DEPARTMENT OF THE INTERIOR NATIONAL PARK SERVICE (6/72) . NATIONAL REGISTER OF HISTORIC PLACES PROPERTY PHOTOGRAPH FORM (Type all entries' - attach to or enclose with photograph) 1. NAME Cades Cove Historic District COMMON AND/OR HISTORIC NUMERIC CODE (Assigned by NPS) Cable Mill JUL 13 1977 Same Blacksmith Shop 2. LOCATION STATE COUNTY TOWN Blount Cades Cove Tennessee STREET AND NUMBER 10 miles southwest of Townsend DATE NEGATIVE FILED AT Sugarlands Visitor Center Madden GSMNP

3. PHOTO REFERENCE PHOTO CREDIT 4. IDENTIFICATION DESCRIBE VIEW, DIRECTION, ETC. RECEIVED FEB 1 3 1976 View of the southeast corner of the structure NATIONAL



Madden

4. IDENTIFICATION

DESCRIBE VIEW, DIRECTION, ETC.

#### UNITED STATES DEPARTMENT OF THE INTERIOR NATIONAL PARK SERVICE

#### NATIONAL REGISTER OF HISTORIC PLACES

PROPERTY PHOTOGRAPH FORM

(Type all entries - attach to or enclose with photograph) 1. NAME COMMON AND/OR HISTORIC NUMERIC CODE (Assigned by NPS) Cades Cove Historic District JUL 1 3 1977 John P. Cable Barn Same 2. LOCATION STATE COUNTY TOWN Tennessee Blount Cades Cove STREET AND NUMBER 10 miles southwest of Townsend 3. PHOTO REFERENCE PHOTO CREDIT DATE NEGATIVE FILED AT Sugarlands Visitor Center

View of northwest corner of the structure

10/68


GSMNP

RECEIVED

FEB 1 3 1976 NATIONAL

REGISTER

GPO 932-009



### UNITED STATES DEPARTMENT OF THE INTERIOR NATIONAL PARK SERVICE

### NATIONAL REGISTER OF HISTORIC PLACES

PROPERTY PHOTOGRAPH FORM

(Type	all entries - attach to or	r en close with photograph)
1. NAME		
Cades Cove Historic Dis	and/or Historic	NUMERIC CODE (Assigned by NPS)
Cades Cove	Same	JUL 13 1977
2. LOCATION		
STATE	COUNTY	TOWN
<u>Tennessee</u>	Blount	·
STREET AND NUMBER		
	uthwest of Town	send
3. PHOTO REFERENCE		
PHOTO CREDIT	DATE	NEGATIVE FILED AT
negative # 700	na	Sugarlands Visitor Cente
4. IDENTIFICATION .		
DESCRIBE VIEW, DIRECTION, ETC.	·	
View from motor nature Cobb and Horseshoe Rid	loop road look	ing southwest across to ands
		FEB 1 3 1976
		NATIONAL REGISTER 0
		77-1 70 932.009



#### UNITED STATES DEPARTMENT OF THE INTERIOR NATIONAL PARK SERVICE

#### NATIONAL REGISTER OF HISTORIC PLACES

PROPERTY PHOTOGRAPH FORM

$T_{2}$	una all'entrica estach to as an alone mit	
NAME Codog Corro Historia	pe all entries - attach to or en close wit	n pnotograph)
1. NAME Cades Cove Historic	AND/OR HISTORIC	
Noah Birchfield	AND ON HISTORIC	NUMERIC CODE (Assigned by NPS)
Pig Pen	Same	JUL 1 3 1977
2. LOCATION		
STATE	COUNTY	TOWN
Tennessee	Blount	Cades Cove
STREET AND NUMBER		
	<u>\</u>	
10 miles south	west of Townsend	
3. PHOTO REFERENCE	west of lownsend	
PHOTO CREDIT	DATE	
	DATE	NEGATIVE FILED AT
Menning	10/68	Sugarlands Visitor Cente
4. IDENTIFICATION .	•	(8)
View of the west	face of the structure	RECEIVED FEB 1 3 1976  NATIONAL REGISTER
		GPO 932-009