

Form No. 10-301a (Rev. 10-74)


UNITED STATES DEPARTMENT OF THE INTERIOR NATIONAL PARK SERVICE

NATIONAL REGISTER OF HISTORIC PLACES PROPERTY PHOTOGRAPH FORM

FOR NPS US	SE ON	ILY				
RECIEVED	.14	N 1	2 19	76		
NECIEVED						
		nc:	r 2 2	2 107	ne.	
DATE ENTE	RED	~~~		101	V	

SEE INSTRUCTIONS IN HOW TO COMPLETE NATIONAL REGISTER FORMS TYPE ALL ENTRIES -- ENCLOSE WITH PHOTOGRAPH

1 NAME			
HISTORIC Governor's Mansion			
AND/OR COMMON Same			
2 LOCATION			
CITY. TOWNVICINITY OF Carson City	Nevada	COUNTY Carson	City
3 PHOTO REFERENCE PHOTO CREDIT Wilbur Wieprecht	DATE OF PHOTO	October 23,	1975
NEGATIVE FILED AT NEVADA State Park System 201 South Fall Street, C	arson City, Nevada		
4 IDENTIFICATION DESCRIBE VIEW, DIRECTION, ETC. IF DISTRICT, GIVE BUILDING NAME & S	STREET AUA	PHOTO NO.	1
Head-on view looking west.			GPO 892-45



PROPERTY OF THE NATIONAL REGISTER

Drig . Form No. 10-301a (Rev. 10-74)

UNITED STATES DEPARTMENT OF THE INTERIOR NATIONAL PARK SERVICE


VERNOR'S MANSION

NATIONAL REGISTER OF HISTORIC PLACES PROPERTY PHOTOGRAPH FORM

FOR NP	S USE	ONLI	1			
DECIEV	ED					
RECIEV	CD (18)	N 1 2	e 1 971	6		
DATEE	NTERE	n ()	CT 2	2 19	76	

SEE INSTRUCTIONS IN HOW TO COMPLETE NATIONAL REGISTER FORMS TYPE ALL ENTRIES -- ENCLOSE WITH PHOTOGRAPH

1 NAME			
HISTORIC Governor's Mar	nsion		
AND/OR COMMON Same			
2 LOCATION	· ·		
CITY.TOWN Carson City		STATE Nevada	COUNTY Carson City
3 PHOTO REFERENCE PHOTO CREDIT Wilbur Wieg NEGATIVE FILED AT NEVADA Sta 201 South	precht		October 23, 1975
4 IDENTIFICATION			
DESCRIBE VIEW, DIRECTION, ETC. IF DIST			рното NO. 2
	PROFES		GPO 892-4
	EVADA STATE HIGHWAY	EEPT. PHSTGGRAPH	



UNITED STATES DEPARTMENT OF THE INTERIOR NATIONAL PARK SERVICE

Form No. 10-301a (Rev. 10-74)

NATIONAL REGISTER OF HISTORIC PLACES PROPERTY PHOTOGRAPH FORM


RECIEVED	JAN 1	2 19	76		
NECIEVED					
		~~~		1976	

#### SEE INSTRUCTIONS IN HOW TO COMPLETE NATIONAL REGISTER FORMS TYPE ALL ENTRIES -- ENCLOSE WITH PHOTOGRAPH

1	NAME				· · ·
	HISTORIC				
	GC	overnor's Man	sion		
	AND/OR COMMON	4			
		Same			
2	LOCATIO	DN			
	CITY, TOWN		VICINITY OF	STATE	COUNTY
	Carson	City		Nevada	Carson City
3	PHOTO R	REFERENCE	-		
	PHOTO CREDIT	Vilbur Wiepre	cht	DATE OF PHOTO	October 23, 1975
	NEGATIVE FILED A	T Nevada State 201 South Fa		rson City, Nevada	L
4	IDENTIFI	CATION			
	DESCRIBE VIEW, D	IRECTION, ETC. IF DISTRICT	GIVE BUILDING NAME & ST	REET	РНОТО NO. 3
	View to	the southwest	showing nort	h side	



OVIG Form No. 10-301a (Rev. 10-74) UNITED STATES DEPARTMENT OF THE INTERIOR FOR NPS USE ONLY NATIONAL PARK SERVICE IAN 1 2 1976 RECIEVED NATIONAL REGISTER OF HISTORIC PLACES **PROPERTY PHOTOGRAPH FORM** OCT 2 2 1976 DATE ENTERED SEE INSTRUCTIONS IN HOW TO COMPLETE NATIONAL REGISTER FORMS **TYPE ALL ENTRIES -- ENCLOSE WITH PHOTOGRAPH** NAME HISTORIC Governor's Mansion AND/OR COMMON Same LOCATION CITY, TOWN VICINITY OF STATE Nevada Carson City Carson City **PHOTO REFERENCE** PHOTO CREDIT Wilbur Wieprecht DATE OF PHOTO October 23, 1975 Nevada State Park System NEGATIVE FILED AT 201 South Fall Street, Carson City, Nevada **IDENTIFICATION** PHOTO NO 4 DESCRIBE VIEW, DIRECTION, ETC. IF DISTRICT, GIVE BUILDING NAME & STREET View to the northeast showing south side and rear. GPO 892-454





MPS Number 10.22.76 Title: Hovemon's Manais Lann Eity Co., Never before removation

# PROPERTY OF THE NATIONAL REGISTER NEVADA STATE HIGHWAY DEPT. PHOTOGRAPH

JUL 2 9 1976

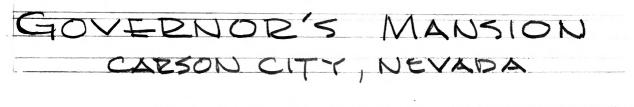


NPS Number 10-22-76 Title: Zovernor's Manzie Loc. view to NE showing south side



NPS Number _______ 10.22.76 Title: Dovernor's Manzin Loc. view to NE showing south side

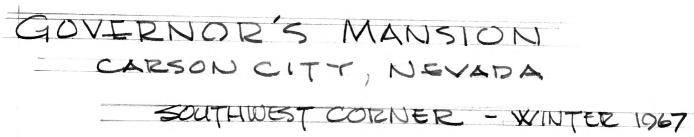




### NOETHWEST CORNER - WINTER 1967

иго нищее <u>10,22.76</u> Title: <u>Lovenor's</u> Marsin Carron City Co., nevada Goc.





NPS Nu	mber	10,22.7	6		
Title:	Dover	nor 2 .	Mand	um .	
<u>4</u> 00	Carren	- City	læ,	Neve	da

