

UNITED STATES DEPARTMENT OF THE INTERIOR NATIONAL PARK SERVICE

NATIONAL REGISTER OF HISTORIC PLACES **PROPERTY PHOTOGRAPH FORM**

FOR NPS USE		
RECEIVEDMAY	4. 1976	
RECEIVED		
	5100 d	A 4953
DATE ENTEREI	AUG 1	1 1976

SEE INSTRUCTIONS IN HOW TO COMPLETE NATIONAL REGISTER FORMS TYPE ALL ENTRIES -- IENCLOSE WITH PHOTOGRAPH

NAME

HISTORIC

Hunter's Bottom Historic District

AND/OR COMMON

Same

LOCATION

CITY, TOWN	VICINITY OF	COUNTY	STATE
Between Milton and Carrol	lton	Carroll and Trimble	Kentucky

PHOTO REFERENCE

January 1976 DATE OF PHOTO PHOTO CREDIT Don Shively, Dept. of Public Information

NEGATIVE FILED AT



IDENTIFICATION

DESCRIBE VIEW, DIRECTION, ETC. IF DISTRICT, GIVE BUILDING NAME & STREET PHOTO NO. Photo of the Giltner-Conway House taken from the west. #3 can be seen 10445 in the distance on the left.



UNITED STATES DEPARTMENT OF THE INTERIOR NATIONAL PARK SERVICE

NATIONAL REGISTER OF HISTORIC PLACES PROPERTY PHOTOGRAPH FORM

FOR N	PS USE (ONLY			
	VED MAY	4	1976		
HECEL	VED mint	-			
DATE	NTERED	AU	G 1 1	1970	

SEE INSTRUCTIONS IN HOW TO COMPLETE NATIONAL REGISTER FORMS TYPE ALL ENTRIES -- ENCLOSE WITH PHOTOGRAPH

1 NAME

HISTORIC

Hunter's Bottom Historic District

AND/OR COMMON

Same

2 LOCATION

CITY, TOWN	VICINITY OF	COUNTY		STATE	
Between Milton and Carro	llton	Carroll and Trimble		Kentucky	-
PHOTO REFERENCE			100		

PHOTO CREDIT Don Shively, Dept. of Public Information DATE OF PHOTO January 1976

NEGATIVE FILED AT

	ID	E	T	IFI		TI	ON	J
--	----	---	---	-----	--	-----------	----	---

DESCRIBE VIEW, DIRECTION, ETC. IF DISTRICT, GIVE BUILDING NAME & STREET PHOTO NO. Photo taken from the northwest of the Giltner-Conway House (#5). Notice 2 of 45 the mound on which the front portion of the house is constructed.



UNITED STATES DEPARTMENT OF THE INTERIOR NATIONAL PARK SERVICE

NATIONAL REGISTER OF HISTORIC PLACES **PROPERTY PHOTOGRAPH FORM**

FOR NPS	USE C	ONLY				
RECEIVE	BAY	4	1976			
DATEEN		A1	10 1	1. 100	~	

SEE INSTRUCTIONS IN HOW TO COMPLETE NATIONAL REGISTER FORMS TYPE ALL ENTRIES -- ENCLOSE WITH PHOTOGRAPH

NAME

HISTORIC

Hunter's Bottom Historic District

AND/OR COMMON

Same

LOCATION

CIT	ry, town -	VICINITY OF	COUNTY	STATE
	Between Carrollton and Milton		Carroll and Trimble	Kentucky

PHOTO REFERENCE

PHOTO CREDIT Don Shively, Dept. of Public Information

DATE OF PHOTO January 1976

NEGATIVE FILED AT

IDENTIFICATION


DESCRIBE VIEW, DIRECTION, ETC. IF DISTRICT, GIVE BUILDING NAME & STREET Photo taken from the south of two story-frame house (#3), located west of Locust Creek on the north side of Highway 36.

PHOTO NO. 3~1



> UNITED STATES DEPARTMENT OF THE INTERIOR NATIONAL PARK SERVICE

NATIONAL REGISTER OF HISTORIC PLACES **PROPERTY PHOTOGRAPH FORM**



SEE INSTRUCTIONS IN HOW TO COMPLETE NATIONAL REGISTER FORMS TYPE ALL ENTRIES -- IENCLOSE WITH PHOTOGRAPH

NAME

HISTORIC

Hunter's Bottom Historic District

AND/OR COMMON

Same

LOCATION

Between Milton and Carrollton	OF COUNTY Carroll and Trimble	state Kentuckv	
PHOTO REFERENCE			

JAEFERENUE

PHOTO CREDIT Don Shively, Dept. of Public Information

DATE OF PHOTO January 1976

NEGATIVE FILED AT

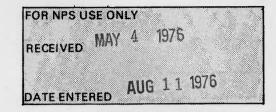
IDENTIFICATION

DESCRIBE VIEW, DIRECTION, ETC. IF DISTRICT, GIVE BUILDING NAME & STREET Photo taken from the northeast of a two-story frame house (#6). PHOTO NO. 4 m/ KJ-



UNITED STATES DEPARTMENT OF THE INTERIOR NATIONAL PARK SERVICE

NATIONAL REGISTER OF HISTORIC PLACES PROPERTY PHOTOGRAPH FORM



SEE INSTRUCTIONS IN HOW TO COMPLETE NATIONAL REGISTER FORMS TYPE ALL ENTRIES -- ENCLOSE WITH PHOTOGRAPH

1 NAME

HISTORIC

Hunter's Bottom Historic District

AND/OR COMMON

Same

2 LOCATION

city, town Between	Milton and Carrollt	VICINITY OF	Carroll	county and Trimble	state Kentucky	
3 PHOTO F	REFERENCE					
PHOTO CREDIT D	on Shively, Dept. o	f Public Informa	ation	DATE OF PHOTO	January 1976	

NEGATIVE FILED AT

IDENTIFICATION

DESCRIBE VIEW, DIRECTION, ETC. IF DISTRICT. GIVE BUILDING NAME & STREET PHOTO NO. Photo taken from the northeast of the Oakey Hoagland House (#7) showing the facade and brick slave quarters (modern frame structure between).



UNITED STATES DEPARTMENT OF THE INTERIOR NATIONAL PARK SERVICE

NATIONAL REGISTER OF HISTORIC PLACES PROPERTY PHOTOGRAPH FORM

FOR NPS U	SE ON	ILY		1	
RECEIVED	MAY	4	1976		
DATE ENTE	RED	AUG	11	1976	

SEE INSTRUCTIONS IN HOW TO COMPLETE NATIONAL REGISTER FORMS TYPE ALL ENTRIES -- ENCLOSE WITH PHOTOGRAPH

1 NAME

HISTORIC Hunter's Bottom Historic District

AND/OR COMMON Same

2 LOCATION			
CITY, TOWN	VICINITY OF	COUNTY	STATE
Between Milton and Carrollton		Carroll and Trimble	Kentucky

PHOTO REFERENCE

Don Shively, Dept. of Public Information DATE OF PHOTO January, 1976

NEGATIVE FILED AT



DESCRIBE VIEW, DIRECTION, ETC. IF DISTRICT, GIVE BUILDING NAME & STREET	ΡΗΟΤΟ ΝΟ.
Photo taken from the northwest of the Oakey Hoagland House (#7). N	Notice 6 44
the slender posts on square pedestals and the handsome cornice (pro	
later on gable ends).	INT: 2983-75



UNITED STATES DEPARTMENT OF THE INTERIOR NATIONAL PARK SERVICE

NATIONAL REGISTER OF HISTORIC PLACES PROPERTY PHOTOGRAPH FORM

FOR NPS USE	ONLY			
		40.50		
RECEIVED MAN	14	19/6		
DATE ENTERED	, AU	G 1 1	1976	

SEE INSTRUCTIONS IN HOW TO COMPLETE NATIONAL REGISTER FORMS TYPE ALL ENTRIES -- ENCLOSE WITH PHOTOGRAPH

NAME

HISTORIC

Hunter's Bottom Historic District

AND/OR COMMON

Same

2 LOCATION

CITY. TOWNVICINITY OF Between Milton and Carrollton	COUNTY STATE Carroll and Trimble Kentucky
PHOTO REFERENCE	
PHOTO CREDIT Karen Carnes	DATE OF PHOTO 1974

NEGATIVE FILED AT


IDENTIFICATION

DESCRIBE VIEW, DIRECTION, ETC. IF DISTRICT, GIVE BUILDING NAME & STREET Photo taken from the north of the facade of the Cornelius Deweese House (#14). Notice where the brick has caved in on the right side between the first floor windows. PHOTO NO. 7 04 45



> UNITED STATES DEPARTMENT OF THE INTERIOR NATIONAL PARK SERVICE

NATIONAL REGISTER OF HISTORIC PLACES PROPERTY PHOTOGRAPH FORM



SEE INSTRUCTIONS IN HOW TO COMPLETE NATIONAL REGISTER FORMS TYPE ALL ENTRIES -- IENCLOSE WITH PHOTOGRAPH

1 NAME

HISTORIC

Hunter's Bottom Historic District

AND/OR COMMON

Same

2 LOCATION

	CITY, TOWN	VICINITY OF	COUNTY	STATE	
	Between Milton and Carrollt	on Car	roll and Trimble	Kentucky	
3	PHOTO REFERENCE				
	PHOTO CREDIT DON Shively, Dept. o	f Public Information	DATE OF PHOTO	January 1976	

NEGATIVE FILED AT

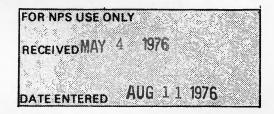
IDENTIFICATION

DESCRIBE VIEW. DIRECTION. ETC. IF DISTRICT. GIVE BUILDING NAME & STREET PHOTO NO. Photo taken from the north of the Deweese House (#14) showing details of 8 of 45 the cornice and iron porch.



> UNITED STATES DEPARTMENT OF THE INTERIOR NATIONAL PARK SERVICE

NATIONAL REGISTER OF HISTORIC PLACES PROPERTY PHOTOGRAPH FORM



SEE INSTRUCTIONS IN HOW TO COMPLETE NATIONAL REGISTER FORMS TYPE ALL ENTRIES -- ENCLOSE WITH PHOTOGRAPH

1 NAME

HISTORIC

Hunter's Bottom Historic District

AND/OR COMMON Same

2 LOCATION

CITY, TOWN	VICINITY OF	COUNTY	STATE
Between Milton and Carrollto	n	Carroll and Trimble	Kentuckv

PHOTO REFERENCE

PHOTO CREDIT Don Shively, Dept. of Public Information

DATE OF PHOTO January 1976

NEGATIVE FILED AT




DESCRIBE VIEW, DIRECTION, ETC. IF DISTRICT, GIVE BUILDING NAME & STREETPHOTO NO.Photo taken from the northeast of the Deweese House (#14). Notice that $9 < \sqrt{5}$ (on the right) the wall has completely caved in. $9 < \sqrt{5}$

INT: 2983-75



> UNITED STATES DEPARTMENT OF THE INTERIOR NATIONAL PARK SERVICE

NATIONAL REGISTER OF HISTORIC PLACES PROPERTY PHOTOGRAPH FORM



SEE INSTRUCTIONS IN HOW TO COMPLETE NATIONAL REGISTER FORMS TYPE ALL ENTRIES -- ENCLOSE WITH PHOTOGRAPH

1 NAME

HISTORIC

Hunter's Bottom Historic District

AND/OR COMMON

Same

2 LOCATION

	сіту, тоwn Between	Milton and C	arrollto	UICINI N			מזאטס and Trimble		TATE Centucky	
3	рното	REFEREN	CE	-						
	PHOTO CREDIT	Don Shively,	Dept.	of Public	Information	1	DATE OF PHOTO	January	1976	

NEGATIVE FILED AT


IDENTIFICATION

DESCRIBE VIEW. DIRECTION. ETC. IF DISTRICT. GIVE BUILDING NAME & STREET PHOTO NO. Photo taken from the southwest of the Deweese House (#14) showing the ell 10 of 45which extends off the main block.



> UNITED STATES DEPARTMENT OF THE INTERIOR NATIONAL PARK SERVICE

NATIONAL REGISTER OF HISTORIC PLACES PROPERTY PHOTOGRAPH FORM



SEE INSTRUCTIONS IN HOW TO COMPLETE NATIONAL REGISTER FORMS TYPE ALL ENTRIES -- ENCLOSE WITH PHOTOGRAPH

.1	NAME			
	HISTORIC			
	Hunter's Bottom Historic District			
	AND/OR COMMON			
	Same			
2	LOCATION			
	CITY, TOWNVICINITY OF	COUNTY	STATE	
	Between Milton and Carrollton	Carroll and Trimble	Kentucky	
3	PHOTO REFERENCE			
	PHOTO CREDIT Don Shively, Dept. of Public Informati	On DATE OF PHOTO	January 1976	

NEGATIVE FILED AT


IDENTIFICATION

DESCRIBE VIEW. DIRECTION. ETC. IF DISTRICT. GIVE BUILDING NAME & STREET Photo taken from the east of the Deweese House (#14) showing the double 11 M J gallery on the east side of the ell. Notice the partially enclosed exterior staircase in the foreground.



> UNITED STATES DEPARTMENT OF THE INTERIOR NATIONAL PARK SERVICE

NATIONAL REGISTER OF HISTORIC PLACES PROPERTY PHOTOGRAPH FORM



SEE INSTRUCTIONS IN HOW TO COMPLETE NATIONAL REGISTER FORMS TYPE ALL ENTRIES -- ENCLOSE WITH PHOTOGRAPH

.1	NAMI

HISTORIC

Hunter's Bottom Historic District

AND/OR COMMON

Same


2 LOCATION

CITY, TOWN	VICINITY OF	COUNTY	STATE	
Between Milton and C	Carrollton	Carroll and Trimble	Kentucky	
PHOTO REFEREN	CE			
PHOTO CREDIT Don Shively.	Dept. of Public Informat:	ion DATE OF PHOTO Jan	uary 1976	

NEGATIVE FILED AT


IDENTIFICATION

bescribe view. Direction. ETC. IF DISTRICT. GIVE BUILDING NAME & STREET Interior photo of the Deweese House (#14) which shows the traces of marbleizing which remains under later wall paper. рното NO. 12 оf 45



> UNITED STATES DEPARTMENT OF THE INTERIOR NATIONAL PARK SERVICE

NATIONAL REGISTER OF HISTORIC PLACES PROPERTY PHOTOGRAPH FORM



SEE INSTRUCTIONS IN HOW TO COMPLETE NATIONAL REGISTER FORMS TYPE ALL ENTRIES -- ENCLOSE WITH PHOTOGRAPH

1 NAME

HISTORIC

Hunter's Bottom Historic District

AND/OR COMMON

Same

2 LOCATION

CITY, TOWN	VICINITY OF	COUNTY	STATE	
Between Milton and Car	rollton	Carroll and Trimble	Kentucky	
B PHOTO REFERENCE	E			
PHOTO CREDIT Don Shively, De	pt. of Public Inform	ation DATE OF PHOTO	January 1976	

NEGATIVE FILED AT

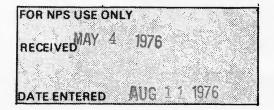
IDENTIFICATION

DESCRIBE VIEW. DIRECTION, ETC. IF DISTRICT. GIVE BUILDING NAME & STREET Interior photo taken from the east of the chimney in slave quarters located $13 \sim \sqrt{1}$ behind the Deweese House (#14).



> UNITED STATES DEPARTMENT OF THE INTERIOR NATIONAL PARK SERVICE

NATIONAL REGISTER OF HISTORIC PLACES PROPERTY PHOTOGRAPH FORM



SEE INSTRUCTIONS IN HOW TO COMPLETE NATIONAL REGISTER FORMS TYPE ALL ENTRIES -- IENCLOSE WITH PHOTOGRAPH

1	NAME			Ň
	HISTORIC			
	Hunter's Bottom Historic Dis	strict		
	AND/OR COMMON			
-	Same			
2	LOCATION			
	CITY, TOWN	VICINITY OF	COUNTY	STATE
-	Between Milton and Carrollto	on Ca	rroll and Trimble	Kentucky
3	PHOTO REFERENCE PHOTO CREDIT Don Shively, Dept. c	f Public Information	DATE OF PHOTO Ja	nuary 1976
	NEGATIVE FILED AT			

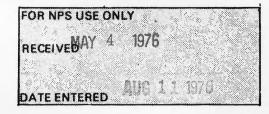
IDENTIFICATION

DESCRIBE VIEW, DIRECTION, ETC. IF DISTRICT, GIVE BUILDING NAME & STREET Photo of the gravel pit works taken from the north. РНОТО NO. 14 m/ 45



> UNITED STATES DEPARTMENT OF THE INTERIOR NATIONAL PARK SERVICE

NATIONAL REGISTER OF HISTORIC PLACES PROPERTY PHOTOGRAPH FORM



SEE INSTRUCTIONS IN HOW TO COMPLETE NATIONAL REGISTER FORMS TYPE ALL ENTRIES -- ENCLOSE WITH PHOTOGRAPH

NAME		
HISTORIC		
Hunter's Bottom Historic District		
AND/OR COMMON		
Same		
LOCATION		
CITY, TOWNVICINITY OF Between Milton and Carrollton	соимту Carroll and Trimble	state Kentucky
PHOTO REFERENCE		
PHOTO CREDIT Don Shively, Dept. of Public Information	ation date of photo Janu	ary 1976
NEGATIVE FILED AT		

IDENTIFICATION

DESCRIBE VIEW, DIRECTION, ETC. IF DISTRICT, GIVE BUILDING NAME & STREET


Photo taken from the west of Saint Peter Lutheran Church (#19).

рното NO. 15 ор 4



UNITED STATES DEPARTMENT OF THE INTERIOR NATIONAL PARK SERVICE

NATIONAL REGISTER OF HISTORIC PLACES PROPERTY PHOTOGRAPH FORM



SEE INSTRUCTIONS IN HOW TO COMPLETE NATIONAL REGISTER FORMS TYPE ALL ENTRIES -- ENCLOSE WITH PHOTOGRAPH

1	NAME

HISTORIC

Hunter's Bottom Historic District

AND/OR COMMON

Same

2 LOCATION

CITY, TOWN	VICINITY OF	COUNTY	STATE	
Between Milton and Carrol	lton	Carroll and Trimble	Kentucky	
				_

PHOTO REFERENCE

PHOTO CREDIT Don Shively, Dept. of Public Information

date of photo January 1976

NEGATIVE FILED AT

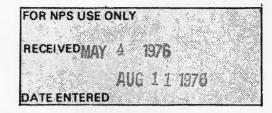
IDENTIFICATION

DESCRIBE VIEW, DIRECTION, ETC. IF DISTRICT, GIVE BUILDING NAME & STREET Photo taken from the northwest of the David Giltner House (#21). рното NO. 16 м/ 45



UNITED STATES DEPARTMENT OF THE INTERIOR NATIONAL PARK SERVICE

NATIONAL REGISTER OF HISTORIC PLACES PROPERTY PHOTOGRAPH FORM



SEE INSTRUCTIONS IN HOW TO COMPLETE NATIONAL REGISTER FORMS TYPE ALL ENTRIES -- ENCLOSE WITH PHOTOGRAPH

1	NAME

HISTORIC

Hunter's Bottom Historic District

AND/OR COMMON

Same

2 LOCATION

CITY, TOWN	VICINITY OF COUNTY		STATE	
Between Milton and Carrollton	Carroll and Trimble	•	Kentucky	

PHOTO REFERENCE

PHOTO CREDIT Don Shively, Dept. of Public Information DATE OF PHOTO January 1976

NEGATIVE FILED AT

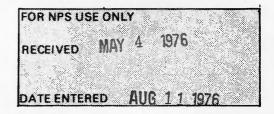
IDENTIFICATION

DESCRIBE VIEW, DIRECTION, ETC. IF DISTRICT, GIVE BUILDING NAME & STREET PHOTO NO. Photo taken from the west showing the side of the David Giltner House (#21). 17 + 45



> UNITED STATES DEPARTMENT OF THE INTERIOR NATIONAL PARK SERVICE

NATIONAL REGISTER OF HISTORIC PLACES PROPERTY PHOTOGRAPH FORM



SEE INSTRUCTIONS IN HOW TO COMPLETE NATIONAL REGISTER FORMS TYPE ALL ENTRIES -- ENCLOSE WITH PHOTOGRAPH

NAME		
HISTORIC		
Hunter's Bottom Historic District		
AND/OR COMMON		
Same		
LOCATION		
CITY, TOWNVICIN	NITY OF COUNTY	STATE
Between Milton and Carrollton	Carroll and Trimble	Kentuck

4 IDENTIFICATION

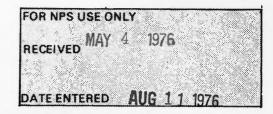
DESCRIBE VIEW. DIRECTION. ETC. IF DISTRICT. GIVE BUILDING NAME & STREETPHOTO NO.Photo taken from the northwest giving a close-up view of the facade of the18 445David Giltner House (#21).

INT: 2983-75



> UNITED STATES DEPARTMENT OF THE INTERIOR NATIONAL PARK SERVICE

NATIONAL REGISTER OF HISTORIC PLACES PROPERTY PHOTOGRAPH FORM



SEE INSTRUCTIONS IN HOW TO COMPLETE NATIONAL REGISTER FORMS TYPE ALL ENTRIES -- ENCLOSE WITH PHOTOGRAPH

1 NAME

HISTORIC

Hunter's Bottom Historic District

AND/OR COMMON

Same

2 LOCATION

CITY, TOWN	VICINITY OF	COUNTY	STATE	
Between Milton and Carrol	lton	Carroll and Trimble	Kentucky	
PHOTO REFERENCE				
PHOTO CREDIT DON Shively, Dept.	of Public Informat	tion DATE OF PHOTO	Januarv 1976	

NEGATIVE FILED AT

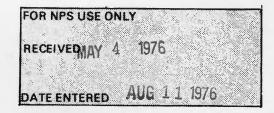
IDENTIFICATION

DESCRIBE VIEW. DIRECTION. ETC. IF DISTRICT. GIVE BUILDING NAME & STREET Photo taken from the north of the William White House (#22). Notice the $19 \text{ cm}/\sqrt{5}$ fanlights above the door and in the gable.



> UNITED STATES DEPARTMENT OF THE INTERIOR NATIONAL PARK SERVICE

NATIONAL REGISTER OF HISTORIC PLACES PROPERTY PHOTOGRAPH FORM



SEE INSTRUCTIONS IN HOW TO COMPLETE NATIONAL REGISTER FORMS TYPE ALL ENTRIES -- ENCLOSE WITH PHOTOGRAPH

1 NAME

3

HISTORIC

Hunter's Bottom Historic District

AND/OR COMMON

Same

2 LOCATION

CITY, TOWN	VICINITY OF	COUNTY	STATE	
Between Milton and Carr	rollton	Carroll and Trimble	Kentucky	
PHOTO REFERENCE				
PHOTO CREDIT DON Shively, Dep	ot. of Public Inform	nation DATE OF PHOTO	January 1976	

NEGATIVE FILED AT


IDENTIFICATION

DESCRIBE VIEW. DIRECTION, ETC. IF DISTRICT, GIVE BUILDING NAME & STREET PHOTO NO. Photo taken from the northwest of the Moses Hoagland House (#24). The $20 \alpha/\sqrt{3}$ portico is not original to the house, but was probably added at an early date.



> UNITED STATES DEPARTMENT OF THE INTERIOR NATIONAL PARK SERVICE

NATIONAL REGISTER OF HISTORIC PLACES PROPERTY PHOTOGRAPH FORM



SEE INSTRUCTIONS IN HOW TO COMPLETE NATIONAL REGISTER FORMS TYPE ALL ENTRIES -- ENCLOSE WITH PHOTOGRAPH

1	NAME		
	HISTORIC		
	Hunter's Bottom Historic District AND/OR COMMON Same		
2	LOCATION		
	CITY. TOWNVICINITY OF Between Milton and Carrollton	сочиту Carroll and Trimble	state Kentucky
3	PHOTO REFERENCE		
_	PHOTO CREDIT Don Shively, Dept. of Public Inform	ation DATE OF PHOTO	January 1976
	NEGATIVE FILED AT		

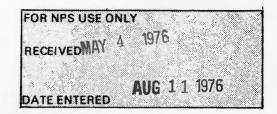
IDENTIFICATION

DESCRIBE VIEW. DIRECTION. ETC. IF DISTRICT. GIVE BUILDING NAME & STREET PHOTO NO. Photo taken from the south showing intrusions (#26) on the north side of $21 \swarrow 4^{1/3}$ Highway 36. Notice how close the road runs parallel to the river at this point.



> UNITED STATES DEPARTMENT OF THE INTERIOR NATIONAL PARK SERVICE

NATIONAL REGISTER OF HISTORIC PLACES PROPERTY PHOTOGRAPH FORM



SEE INSTRUCTIONS IN HOW TO COMPLETE NATIONAL REGISTER FORMS TYPE ALL ENTRIES -- ENCLOSE WITH PHOTOGRAPH

.1	NAME					
	HISTORIC					
	Hunter's	Bottom Historic Di	strict			
	AND/OR COMM	ON				
	Same					
2	LOCATI	ON				
	CITY, TOWN		VICINITY OF	COUNTY	STATE	
-	Between	Milton and Carrollt	con m	Carroll and Trimble	Kentuckv	
3	рното	REFERENCE				
	PHOTO CREDIT	Don Shively, Dept.	of Public Informa	tion date of photo	January 1976	
	NEGATIVE FILED	AT				



IDENTIFICATION

DESCRIBE VIEW, DIRECTION, ETC. IF DISTRICT, GIVE BUILDING NAME & STREET

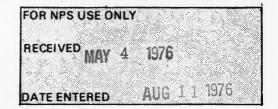
PHOTO NO.

Photo taken from the west showing the Owen-Miller House (#28) on the right $22 \sqrt{3}$ and the Ohio River bank on the extreme left. House trailers (#26) can be seen in the distance on the left side of Highway 36.



> UNITED STATES DEPARTMENT OF THE INTERIOR NATIONAL PARK SERVICE

NATIONAL REGISTER OF HISTORIC PLACES PROPERTY PHOTOGRAPH FORM



SEE INSTRUCTIONS IN HOW TO COMPLETE NATIONAL REGISTER FORMS TYPE ALL ENTRIES -- ENCLOSE WITH PHOTOGRAPH

1	NAME		
	HISTORIC Hunter's Bottom Historic District		
	and/or common Same		
2	LOCATION		
	CITY, TOWNVICINITY OF Between Milton and Carrollton	county Carroll and Trimble	state Kentucky c
3	PHOTO REFERENCE		
	PHOTO CREDIT Don Shively, Dept. of Public Infor	mation DATE OF PHOTO Jan	uary 1976
	NEGATIVE FILED AT		
4	IDENTIFICATION		

Photo taken from the northwest of the Owen-Miller House (#28).


DESCRIBE VIEW, DIRECTION, ETC. IF DISTRICT, GIVE BUILDING NAME & STREET

рното NO. 23 of 41-



> UNITED STATES DEPARTMENT OF THE INTERIOR NATIONAL PARK SERVICE

NATIONAL REGISTER OF HISTORIC PLACES PROPERTY PHOTOGRAPH FORM



SEE INSTRUCTIONS IN HOW TO COMPLETE NATIONAL REGISTER FORMS TYPE ALL ENTRIES -- ENCLOSE WITH PHOTOGRAPH

1	NAME		
	HISTORIC		
	Hunter's Bottom Historic District		
	AND/OR COMMON		
	Same		
2	LOCATION		
	CITY, TOWNVICINITY OF Between Milton and Carrollton	соилту Carroll and Trimble	Kentucky
3	PHOTO REFERENCE		
	PHOTO CREDIT Don Shively, Dept. of Public Informa	tion: DATE OF PHOTO Janua	ry 1976.
	NEGATIVE FILED AT		

IDENTIFICATION

DESCRIBE VIEW. DIRECTION. ETC. IF DISTRICT. GIVE BUILDING NAME & STREET Photo taken from the west of the Owen-Miller House (#28). Notice the cornice on the main block is different from that on the ell.

PHOTO NO.


24 m 15

INT: 2983-75



> UNITED STATES DEPARTMENT OF THE INTERIOR NATIONAL PARK SERVICE

NATIONAL REGISTER OF HISTORIC PLACES PROPERTY PHOTOGRAPH FORM



SEE INSTRUCTIONS IN HOW TO COMPLETE NATIONAL REGISTER FORMS TYPE ALL ENTRIES -- ENCLOSE WITH PHOTOGRAPH

1 NAME		
HISTORIC		
Hunter's Bottom Historic District		
AND/OR COMMON		
Same		
LOCATION		
CITY, TOWNVICINITY OF	COUNTY	STATE
Detropen Milton and Commellton	Commell and Trainable	Kentucky
Between Milton and Carrollton	Carroll and Trimble	Rentucky
PHOTO REFERENCE	Carroll and I rimble	Кепциску
		January 1976


4 IDENTIFICATION

DESCRIBE VIEW. DIRECTION. ETC. IF DISTRICT. GIVE BUILDING NAME & STREET Photo taken from the morthwest of the brick slave quarters and garage located $25 \neq 46$ southwest of the Owen-Miller House (#28).



> UNITED STATES DEPARTMENT OF THE INTERIOR NATIONAL PARK SERVICE

NATIONAL REGISTER OF HISTORIC PLACES PROPERTY PHOTOGRAPH FORM



SEE INSTRUCTIONS IN HOW TO COMPLETE NATIONAL REGISTER FORMS TYPE ALL ENTRIES -- ENCLOSE WITH PHOTOGRAPH

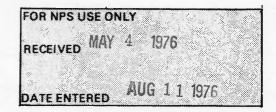
Hunter's Bottom Historic District ND/OR COMMON Same		
OCATION		
ITY, TOWNVICINITY OF Between Milton and Carrollton	соилту Carroll and Trimble	state Kentucky
PHOTO REFERENCE HOTO CREDIT Don Shively, Dept. of Public Inform	nation date of photo	January 1976

DESCRIBE VIEW. DIRECTION, ETC. IF DISTRICT, GIVE BUILDING NAME & STREET Photo of the Owen-Miller House (#28) taken from the George Fern House $26 \sqrt{45}$ (#29) looking eastward.



> UNITED STATES DEPARTMENT OF THE INTERIOR NATIONAL PARK SERVICE

NATIONAL REGISTER OF HISTORIC PLACES PROPERTY PHOTOGRAPH FORM



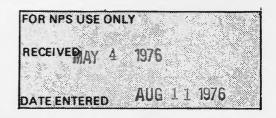
SEE INSTRUCTIONS IN HOW TO COMPLETE NATIONAL REGISTER FORMS TYPE ALL ENTRIES -- ENCLOSE WITH PHOTOGRAPH

NAME			
HISTORIC Hunter	's Bottom Historic District		
AND/OR COMMON Same			
LOCATION	J		
city, town Betwe		county Carroll and Trimb	state ole Kentucky
PHOTO CREDIT DO	CFERENCE on Shively, Dept. of Public Infor	mation DATE OF PHOTO	January 1976
NEGATIVE FILED AT			



> UNITED STATES DEPARTMENT OF THE INTERIOR NATIONAL PARK SERVICE

NATIONAL REGISTER OF HISTORIC PLACES PROPERTY PHOTOGRAPH FORM



SEE INSTRUCTIONS IN HOW TO COMPLETE NATIONAL REGISTER FORMS TYPE ALL ENTRIES -- ENCLOSE WITH PHOTOGRAPH

`. 1 `	NAME			
	HISTORIC			
	Hunter's Bottom Historic District			
	AND/OR COMMON			
	Same			
2	LOCATION		1/12/10/10	
	CITY, TOWNVICINITY OF	COUNTY	STATE	
	Between Milton and Carrollton	Carroll and Trimble	Kentucky	
3	PHOTO REFERENCE			
	PHOTO CREDIT Don Shively, Dept. of Public Inform	nation DATE OF PHOTO	January 1976	

NEGATIVE FILED AT

4


IDENTIFICATION

DESCRIBE VIEW. DIRECTION. ETC. IF DISTRICT. GIVE BUILDING NAME & STREET PHOTO NO. Photo taken from the west of the George Fern House (#29). Notice the shed 28 445 roof connecting the ell to the brick slave quarters. The smokehouse is in the foreground on the right.



> UNITED STATES DEPARTMENT OF THE INTERIOR NATIONAL PARK SERVICE

NATIONAL REGISTER OF HISTORIC PLACES PROPERTY PHOTOGRAPH FORM



SEE INSTRUCTIONS IN HOW TO COMPLETE NATIONAL REGISTER FORMS TYPE ALL ENTRIES -- ENCLOSE WITH PHOTOGRAPH

ND/OR COMMON Same			
OCATION			
ту, тоwn <u>Between Milton and Carrol</u>	VICINITY OF	соилту Carroll and Trimble	state Rentucky
HOTO REFERENCE			
HOTO CREDIT Don Shively, Dep	t of Public Inform	ation DATE OF PHOTO	January 1976
EGATIVE FILED AT			
ATIVE FILED AT			


taken from the south. Notice the slender Tuscan columns.

INT: 2983-75



UNITED STATES DEPARTMENT OF THE INTERIOR NATIONAL PARK SERVICE

NATIONAL REGISTER OF HISTORIC PLACES PROPERTY PHOTOGRAPH FORM



SEE INSTRUCTIONS IN HOW TO COMPLETE NATIONAL REGISTER FORMS TYPE ALL ENTRIES -- IENCLOSE WITH PHOTOGRAPH

1 NAME

HISTORIC

Hunter's Bottom Historic District

AND/OR COMMON

Same

2 LOCATION

CITY, TOWN	VICINITY OF	COUNTY	STATE
Between Milton and Carr	ollton	Carroll and Trimble	Kentucky

PHOTO REFERENCE

PHOTO CREDIT Don Shively, Dept. of Public Information DATE OF PHOTO January 1976

NEGATIVE FILED AT



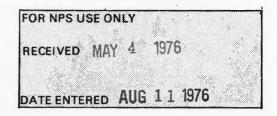
IDENTIFICATION

DESCRIBE VIEW, DIRECTION, ETC. IF DISTRICT, GIVE BUILDING NAME & STREET Photo of the slave quarters located behind (south) the George Fern House 30 mm south(#29). It is attached to the rear ell by the shed roof.



UNITED STATES DEPARTMENT OF THE INTERIOR NATIONAL PARK SERVICE

NATIONAL REGISTER OF HISTORIC PLACES PROPERTY PHOTOGRAPH FORM



SEE INSTRUCTIONS IN HOW TO COMPLETE NATIONAL REGISTER FORMS TYPE ALL ENTRIES -- ENCLOSE WITH PHOTOGRAPH

1 NAME

HISTORIC

Hunter's Bottom Historic District

AND/OR COMMON

Same

2 LOCATION

 Between Milton and Carrol	lton	COUNTY Carroll and Trimble	state Kentucky	
PHOTO REFERENCE				

PHOTO CREDIT Don Shively, Dept. of Public Information DATE OF PHOTO January 1976

NEGATIVE FILED AT

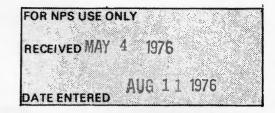


DESCRIBE VIEW, DIRECTION, ETC. IF DISTRICT, GIVE BUILDING NAME & STREET	PHOTO NO.
Photo of the rear (south) of the George Fern House (#29).	The smoke- $31 + 45$
house is on the left and another brick outbuilding on the right	
chrome Victorian slate roof on the main house.	INT: 2983-75



> UNITED STATES DEPARTMENT OF THE INTERIOR NATIONAL PARK SERVICE

NATIONAL REGISTER OF HISTORIC PLACES PROPERTY PHOTOGRAPH FORM



SEE INSTRUCTIONS IN HOW TO COMPLETE NATIONAL REGISTER FORMS TYPE ALL ENTRIES -- ENCLOSE WITH PHOTOGRAPH

1 NAME

HISTORIC

Hunter's Bottom Historic District

AND/OR COMMON

Same

2 LOCATION

	сіту, тоwn Between Milton and Carrollto	VICINITY OF	соилту nd Trimble	state Kentucky	
}	PHOTO REFERENCE			iscitutity	
	PHOTO CREDIT Don Shively, Dept. c	of Public Information	DATE OF PHOTO	January 1976	

NEGATIVE FILED AT

IDENTIFICATION

DESCRIBE VIEW, DIRECTION, ETC. IF DISTRICT, GIVE BUILDING NAME & STREET

Photo taken from the northwest of the George Barker House (#30).

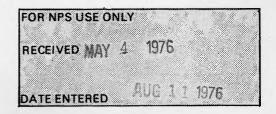
PHOTO NO.

32 0 45



UNITED STATES DEPARTMENT OF THE INTERIOR NATIONAL PARK SERVICE

NATIONAL REGISTER OF HISTORIC PLACES PROPERTY PHOTOGRAPH FORM



SEE INSTRUCTIONS IN HOW TO COMPLETE NATIONAL REGISTER FORMS TYPE ALL ENTRIES -- ENCLOSE WITH PHOTOGRAPH

l	NAME
---	------

HISTORIC

Hunter's Bottom Historic District

AND/OR COMMON

Same

2 LOCATION

CITY, TOWN	VICINITY OF	COUNTY	STATE
Between Milton and Carrollton		Carroll and Trimble	Kentucky

PHOTO REFERENCE

PHOTO CREDIT Don Shively, Department of Public Information January 1976

NEGATIVE FILED AT

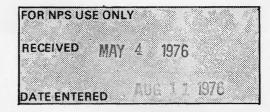
IDENTIFICATION

DESCRIBE VIEW, DIRECTION, ETC. IF DISTRICT. GIVE BUILDING NAME & STREET PHOTO NO. 33 - 45Photo taken from the west showing both sides of Highway 36. The George Barker House (#30) is in the distance on the right. The bank of the Ohio River can be seen on the far left. Notice the tri-color roof of the ell.



UNITED STATES DEPARTMENT OF THE INTERIOR NATIONAL PARK SERVICE

NATIONAL REGISTER OF HISTORIC PLACES PROPERTY PHOTOGRAPH FORM



SEE INSTRUCTIONS IN HOW TO COMPLETE NATIONAL REGISTER FORMS TYPE ALL ENTRIES -- ENCLOSE WITH PHOTOGRAPH

1	NAME									
	HISTORIC									
			Bottom	Histori	c District					
	AND/OR COM	Same								
2	LOCA'	TION								
1	CITY, TOWN			-	VICINITY OF		COUNTY		STATE	
_	Between	Milton	and Carr	ollton		Carroll	and Trimbl	e	Kentucky	
3	PHOT	O REF	ERENC	E						
	PHOTO CRED	Don Don	Shively,	Dept. o	f Public In	formation	DATE OF PHOTO	January	1976	
	NEGATIVE FI	LED AT								
						<u>`</u>				
4	IDENT	IFICA	TION							
	DESCRIBE VI	EW, DIRECTI	ON, ETC. IF DIS	STRICT, GIVE	BUILDING NAME 8	STREET		F	рното NO.34 су	145-

Photo taken from the northwest of the Fern-Detraz House (#30).



UNITED STATES DEPARTMENT OF THE INTERIOR NATIONAL PARK SERVICE

NATIONAL REGISTER OF HISTORIC PLACES PROPERTY PHOTOGRAPH FORM

8

SEE INSTRUCTIONS IN HOW TO COMPLETE NATIONAL REGISTER FORMS TYPE ALL ENTRIES -- ENCLOSE WITH PHOTOGRAPH

1 NAME

HISTORIC

Hunter's Bottom Historic District

AND/OR COMMON

Same

2 LOCATION

CITY, TOWN	VICINITY OF	COUNTY	STATE	
Between Milton and Carrollton		Carroll and Trimble	Kentucky	

PHOTO REFERENCE

PHOTO CREDIT Don Shively, Dept. of Public Information DATE OF PHOTO January 1976

NEGATIVE FILED AT

IDENTIFICATION

DESCRIBE VIEW, DIRECTION, ETC. IF DISTRICT, GIVE BUILDING NAME & STREET

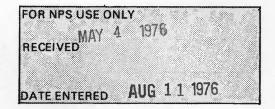
PHOTO NO. 35 and 45

Photo taken from the southwest of the Fern-Detraz House (#30).



> UNITED STATES DEPARTMENT OF THE INTERIOR NATIONAL PARK SERVICE

NATIONAL REGISTER OF HISTORIC PLACES **PROPERTY PHOTOGRAPH FORM**



SEE INSTRUCTIONS IN HOW TO COMPLETE NATIONAL REGISTER FORMS TYPE ALL ENTRIES -- IENCLOSE WITH PHOTOGRAPH

NAME

HISTORIC

Hunter's Bottom Historic District

AND/OR COMMON

Same

LOCATION

CITY, TOWN	VICINITY OF	COUNTY	STATE	
Between Milton and Carrollton	L.	Carroll and Trimble	Kentucky	
3 PHOTO REFERENCE				

PHOTO CREDIT Don Shively, Dept. of Public Information DATE OF PHOTO January 1976

NEGATIVE FILED AT

IDENTIFICATION

36 0-14 DESCRIBE VIEW, DIRECTION, ETC. IF DISTRICT, GIVE BUILDING NAME & STREET PHOTO NO. Photo taken from the east showing the fertile land of Hunter's Bottom in the foreground, the Samuel Fern House (#31) in the center, and the Ohio River in the distance on the right.



> UNITED STATES DEPARTMENT OF THE INTERIOR NATIONAL PARK SERVICE

NATIONAL REGISTER OF HISTORIC PLACES PROPERTY PHOTOGRAPH FORM

FOR NPS L	JSE ONLY			
RECEIVED	MAY 4	1976		
		atter 1	1 1071	
DATE ENTI	ERED	AUG 1	1 101	0

SEE INSTRUCTIONS IN HOW TO COMPLETE NATIONAL REGISTER FORMS TYPE ALL ENTRIES -- IENCLOSE WITH PHOTOGRAPH

1 NAME

HISTORIC

Hunter's Bottom Historic District

AND/OR COMMON

Same

2 LOCATION

between mitten and carronter	1	Carron and Trimble	Kentucky	
Between Milton and Carrollton	-	Carroll and Trimble	IZ a safer a loss	
CITY, TOWN	VICINITY OF	COUNTY	STATE	

PHOTO REFERENCE

PHOTO CREDIT Don Shively, Dept. of Public Information DATE OF PHOTO January 1976

NEGATIVE FILED AT

IDENTIFICATION

DESCRIBE VIEW, DIRECTION, ETC. IF DISTRICT, GIVE BUILDING NAME & STREET

Photo taken from the northeast of the Samuel Fern House (#31).

PHOTO NO. 37 a



> UNITED STATES DEPARTMENT OF THE INTERIOR NATIONAL PARK SERVICE

NATIONAL REGISTER OF HISTORIC PLACES PROPERTY PHOTOGRAPH FORM

FOR NPS USE ON	ILY
RECEIVED MAY	4 1976
DATE ENTERED	AUG 1 1 1976

January, 1976

DATE OF PHOTO

SEE INSTRUCTIONS IN HOW TO COMPLETE NATIONAL REGISTER FORMS TYPE ALL ENTRIES -- ENCLOSE WITH PHOTOGRAPH

1 NAME

HISTORIC Hunter's Bottom Historic District

Don Shively, Dept. of Public Information

AND/OR COMMON Same

2 LOCATION				
CITY. TOWN Between Milton and Carrollton	VICINITY OF	соиту Carroll and Trimble	state Kentucky	-
3 PHOTO REFERENCE				

NEGATIVE FILED AT

PHOTO CREDIT


IDENTIFICATION

bescribe view. Direction. Etc. IF DISTRICT. GIVE BUILDING NAME & STREET PHOTO NO. 38 of 75-Photo of the Samuel Fern House (#31) taken from the northwest. Notice evidence of an earlier porch, balcony, or continuation of the cornice across the central unit. The forward extension of the gable and two-story posts are recent additions.



> UNITED STATES DEPARTMENT OF THE INTERIOR NATIONAL PARK SERVICE

NATIONAL REGISTER OF HISTORIC PLACES PROPERTY PHOTOGRAPH FORM



SEE INSTRUCTIONS IN HOW TO COMPLETE NATIONAL REGISTER FORMS TYPE ALL ENTRIES -- ENCLOSE WITH PHOTOGRAPH

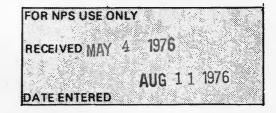
1 NAME	
HISTORIC	
Hunter's Bottom Historic District	
AND/OR COMMON	1 1 -
Same	
2 LOCATION	
CITY, TOWNVICINITY OF COUNTY ST	TATE
Between Milton and Carrollton Carroll and Trimble Kent	aeky
3 PHOTO REFERENCE	
PHOTO CREDIT Don Shively, Dept. of Public Information DATE OF PHOTO January	1976
NEGATIVE FILED AT	
4 IDENTIFICATION	

DESCRIBE VIEW, DIRECTION, ETC. IF DISTRICT, GIVE BUILDING NAME & STREET Photo taken from the northwest of the Victorian frame house (#39). РНОТО NO. 39 245



> UNITED STATES DEPARTMENT OF THE INTERIOR NATIONAL PARK SERVICE

NATIONAL REGISTER OF HISTORIC PLACES PROPERTY PHOTOGRAPH FORM



SEE INSTRUCTIONS IN HOW TO COMPLETE NATIONAL REGISTER FORMS TYPE ALL ENTRIES -- ENCLOSE WITH PHOTOGRAPH

`. 1 `	NAME			
	HISTORIC			
	Hunter's Bottom Historic District			
	AND/OR COMMON			
	Same			
2	LOCATION			
	CITY, TOWNVICINITY OF	COUNTY	STATE	
	Between Milton and Carrollton	Carroll and Trimble	Kentucky	
3	PHOTO REFERENCE			
	PHOTO CREDIT Don Shively, Dept. of Public Information	ON DATE OF PHOTO	January 1976	
	NEGATIVE FILED AT			

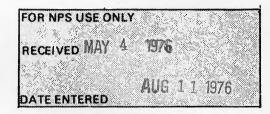
IDENTIFICATION

bescribe view, Direction, ETC. IF DISTRICT, GIVE BUILDING NAME & STREET Photo taken from the northeast of Richwood Plantation (#37). Notice the 40 of 4 slave quarter on the right.



UNITED STATES DEPARTMENT OF THE INTERIOR NATIONAL PARK SERVICE

NATIONAL REGISTER OF HISTORIC PLACES PROPERTY PHOTOGRAPH FORM



SEE INSTRUCTIONS IN HOW TO COMPLETE NATIONAL REGISTER FORMS TYPE ALL ENTRIES -- ENCLOSE WITH PHOTOGRAPH

1	NAME

HISTORIC

Hunter's Bottom Historic District

AND/OR COMMON

Same

2 LOCATION

CITY, TOWN	VICINITY OF	COUNTY	STATE
Between Milton and	Carrollton	Carroll and Trimble	Kentucky

PHOTO REFERENCE

PHOTO CREDIT Don Shively, Dept. of Public Information DATE OF F

DATE OF PHOTO January 1976

NEGATIVE FILED AT


IDENTIFICATION

DESCRIBE VIEW, DIRECTION, ETC. IF DISTRICT, GIVE BUILDING NAME & STREET Photo of Richwood Distillery (#38) taken from the northwest. рното NO. 41 стр. 45-



UNITED STATES DEPARTMENT OF THE INTERIOR NATIONAL PARK SERVICE

NATIONAL REGISTER OF HISTORIC PLACES **PROPERTY PHOTOGRAPH FORM**



SEE INSTRUCTIONS IN HOW TO COMPLETE NATIONAL REGISTER FORMS TYPE ALL ENTRIES -- IENCLOSE WITH PHOTOGRAPH

NAME

HISTORIC

Hunter's Bottom Historic District

AND/OR COMMON

Same

LOCATION

DUOTO DEFEDENCE				
Between Milton and Carr	ollton	Carroll and Trimble	Kentucky	
CITY, TOWN	VICINITY OF	COUNTY	STATE	

PHUIU KEFEKENCE

PHOTO CREDIT Don Shively, Dept. of Public Information

DATE OF PHOTO January 1976

NEGATIVE FILED AT

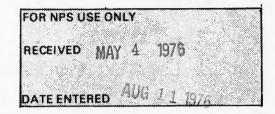
IDENTIFICATION

DESCRIBE VIEW, DIRECTION, ETC. IF DISTRICT, GIVE BUILDING NAME & STREET PHOTO NO. Photo taken from the northwest of one of the turn-of-century frame houses. 42 ω_{1}



UNITED STATES DEPARTMENT OF THE INTERIOR NATIONAL PARK SERVICE

NATIONAL REGISTER OF HISTORIC PLACES **PROPERTY PHOTOGRAPH FORM**



SEE INSTRUCTIONS IN HOW TO COMPLETE NATIONAL REGISTER FORMS TYPE ALL ENTRIES -- ENCLOSE WITH PHOTOGRAPH

NAME

HISTORIC

Hunter's Bottom Historic District

AND/OR COMMON

Same

LOCATION

CITY, TOWN	VICINITY OF	COUNTY	STATE	
Between Milton and Carrollt	on	Carroll and Trimble	Kentucky	
PHOTO REFERENCE				

PHOTO CREDIT Don Shively, Dept. of Public Information DATE OF PHOTO

NEGATIVE FILED AT

IDENTIFICATION

DESCRIBE VIEW, DIRECTION, ETC. IF DISTRICT, GIVE BUILDING NAME & STREET

Photo of a turn-of-the-century frame house located in the district.

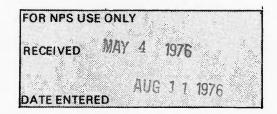
PHOTO NO. 43 445

January 1976



> UNITED STATES DEPARTMENT OF THE INTERIOR NATIONAL PARK SERVICE

NATIONAL REGISTER OF HISTORIC PLACES PROPERTY PHOTOGRAPH FORM



SEE INSTRUCTIONS IN HOW TO COMPLETE NATIONAL REGISTER FORMS TYPE ALL ENTRIES -- ENCLOSE WITH PHOTOGRAPH

NAME

HISTORIC

Hunter's Bottom Historic District

AND/OR COMMON

Same

2 LOCATION

CITY, TOWN	VICINITY OF	COUNTY	STATE
Between Milton and Carro	llton	Carroll and Trimble	Kentucky

3 PHOTO REFERENCE

PHOTO CREDIT Don Shively, Dept. of Public Information

DATE OF PHOTO January 1976

NEGATIVE FILED AT

IDENTIFICATION

DESCRIBE VIEW, DIRECTION, ETC. IF DISTRICT, GIVE BUILDING NAME & STREET Photo of one of the older frame structures located in the Bottom.

PHOTO NO. 44 0



> UNITED STATES DEPARTMENT OF THE INTERIOR NATIONAL PARK SERVICE

NATIONAL REGISTER OF HISTORIC PLACES PROPERTY PHOTOGRAPH FORM

FOR N	PS USE	ONLY		- Alexandre	
A.			1000		
RECEIN	/EMAY	4	19/6		
			AUG	1 1 19	76
DATE E	NTERE	D		- 1 IS	10

SEE INSTRUCTIONS IN HOW TO COMPLETE NATIONAL REGISTER FORMS TYPE ALL ENTRIES -- ENCLOSE WITH PHOTOGRAPH

1 NAME		
HISTORIC		
Hunter's Bottom Historic District		
AND/OR COMMON		
Same	10	
LOCATION	. •	
CITY, TOWNVICINITY OF	COUNTY	STATE
Between Milton and Carrollton	Carroll and Trimble	Kentucky
PHOTO REFERENCE	1	
PHOTO CREDIT Don Shively, Dept. of Public Inform	nation DATE OF PHOTO Jar	nuary 1976
NEGATIVE FILED AT		



IDENTIFICATION

DESCRIBE VIEW, DIRECTION, ETC. IF DISTRICT, GIVE BUILDING NAME & STREET Photo of one of the large barns that remain in the rich bottom farmland.

PHOTO NO. 45 al 45