


Form No. 10-301a (Rev. 10-74)				
UNITED STATES DEPARTMENT OF THE INTERIOR NATIONAL PARK SERVICE	FOR NPS USE ONLY			
NATIONAL REGISTER OF HISTORIC PLACES PROPERTY PHOTOGRAPH FORM	RECEIVED MAR 3 1976 DATE ENTERED MAY 1 3 1976			
SEE INSTRUCTIONS IN HOW TO COMPLETE NAT TYPE ALL ENTRIES ENCLOSE W				
1 NAME				
HISTORIC Greenwood Plantation				
AND/OR COMMON Greenwood Plantation				
2 LOCATION				
CITY, TOWN ThomasvilleVICINITY OF	COUNTY Thomas STATE Georgia			
3 PHOTO REFERENCE				
PHOTO CREDIT Mr. Roy Komarek	DATE OF PHOTO 12/75			
NEGATIVE FILED AT Ga. Department of Natural Resources				
4 IDENTIFICATION				
DESCRIBE VIEW, DIRECTION, ETC. IF DISTRICT, GIVE BUILDING NAME & STREET	ΡΗΟΤΟ ΝΟ.			
View of living room fireplace looking south	1 46			



> UNITED STATES DEPARTMENT OF THE INTERIOR NATIONAL PARK SERVICE

NATIONAL REGISTER OF HISTORIC PLACES **PROPERTY PHOTOGRAPH FORM**



SEE INSTRUCTIONS IN HOW TO COMPLETE NATIONAL REGISTER FORMS TYPE ALL ENTRIES -- IENCLOSE WITH PHOTOGRAPH

NAME

Greenwood Plantation HISTORIC

AND/OR COMMON Greenwood Plantation

LOCATION

CITY, TOWN Thomasville

VICINITY OF

COUNTY

PHOTO REFERENCE

PHOTO CREDIT Mr. Roy Komarek

DATE OF PHOTO 12/75

Thomas

NEGATIVE FILED AT Ga. Department of Natural Resources

IDENTIFICATION

DESCRIBE VIEW, DIRECTION, ETC. IF DISTRICT, GIVE BUILDING NAME & STREET

View of staircase and central hall, looking south.

PHOTO NO.

2 m/6

STAT Georgia



UNITED STATES DEPARTMENT OF THE INTERIOR NATIONAL PARK SERVICE

NATIONAL REGISTER OF HISTORIC PLACES PROPERTY PHOTOGRAPH FORM

FOR NPS USE O	NLY			
RECEIVED				
M/	AR 3	1	976	
DATE ENTERED	MAY	13	1976	
DATE ENTERED	MAI	1-	101 -	

SEE INSTRUCTIONS IN HOW TO COMPLETE NATIONAL REGISTER FORMS TYPE ALL ENTRIES -- ENCLOSE WITH PHOTOGRAPH

1 NAME

HISTORIC Greenwood Plantation

AND/OR COMMON Greenwood Plantation

2 LOCATION


	CITY, TOWN	Thomasville	VICINITY OF	COUNTY Thomas	s STATE Georgia
3	РНОТО	REFERENCE			1
	PHOTO CREDIT	Jean K. Buckley		DATE OF PHOTO	11/75
	NEGATIVE FILED	Ga. Department	of Natural Resources		

IDENTIFICATION

DESCRIBE VIEW, DIRECTION, ETC. IF DISTRICT, GIVE BUILDING NAME & STREET

View of front facade, photographer facing south.

рното NO. 3 46



> UNITED STATES DEPARTMENT OF THE INTERIOR NATIONAL PARK SERVICE

NATIONAL REGISTER OF HISTORIC PLACES PROPERTY PHOTOGRAPH FORM

FOR NPS	USEL	JNLY			
RECEIVER					
RECEIVED	Ň	IAR 3	197	6	
				7	
DATE ENT				76	

SEE INSTRUCTIONS IN HOW TO COMPLETE NATIONAL REGISTER FORMS TYPE ALL ENTRIES -- ENCLOSE WITH PHOTOGRAPH

1 NAME

HISTORIC Greenwood Plantation

AND/OR COMMON Greenwood Plantation

2 LOCATION

CITY, TOWN

Thomasville

____VICINITY OF

Jr

PHOTO REFERENCE

PHOTO CREDIT Jean K. Buckley

DATE OF PHOTO 11/75

Thomas

COUNTY

NEGATIVE FILED AT Ga. Department of Natural Resources

IDENTIFICATION

DESCRIBE VIEW, DIRECTION, ETC. IF DISTRICT, GIVE BUILDING NAME & STREET

PHOTO NO.

STATE

Georgia

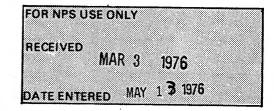
View of east side of house, photographer facing west

4 ~ 6



> UNITED STATES DEPARTMENT OF THE INTERIOR NATIONAL PARK SERVICE

NATIONAL REGISTER OF HISTORIC PLACES **PROPERTY PHOTOGRAPH FORM**



SEE INSTRUCTIONS IN HOW TO COMPLETE NATIONAL REGISTER FORMS TYPE ALL ENTRIES -- ENCLOSE WITH PHOTOGRAPH

NAME

HISTORIC

Greenwood Plantation

AND/OR COMMON

Greenwood Plantation

2 LOCATION

	CITY, TOWN	Thomas	ville	VICINITY O	F	COUNTY	Thomas	SI	Georgia	
3	PHOTÓ R	EFE	RENCE							
	PHOTO CREDIT	Jean	K. Buckley			DATE O	F РНОТО	11/75		
	NEGATIVE FILED A	^T Ga.	Department	of Natural	Resources	· .				
4	IDENTIFI	CAT	ION	-	· ·					
	DESCRIBE VIEW, D	IRECTION,	ETC. IF DISTRICT, GI	VE BUILDING NAM	E & STREET			РИОТ	ONO	

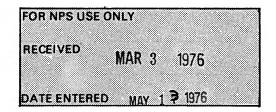
View of employee dwellings to the southwest of main house. Photographer facing west.

5 46



UNITED STATES DEPARTMENT OF THE INTERIOR NATIONAL PARK SERVICE

NATIONAL REGISTER OF HISTORIC PLACES PROPERTY PHOTOGRAPH FORM



SEE INSTRUCTIONS IN HOW TO COMPLETE NATIONAL REGISTER FORMS TYPE ALL ENTRIES -- IENCLOSE WITH PHOTOGRAPH

1 NAME

HISTORIC Greenwood Plantation

AND/OR COMMON Greenwood Plantation

2 LOCATION

	CITY, TOWN	Thomasville	VICINITY OF	COUNTY	Thomas	STATE Georgia
3	РНОТО	REFERENCE	1			
	PHOTO CREDIT	Jean K. Buckle	ey	DATE O	F РНОТО 11/	75
	NEGATIVE FILE	Ð AT				• · ·

Ga. Department of Natural Resources

IDENTIFICATION

DESCRIBE VIEW, DIRECTION, ETC. IF DISTRICT, GIVE BUILDING NAME & STREET

PHOTO NO.

6 14

View of entrance drive and gates, northeast of main house. Photographer facing south.