



> UNITED STATES DEPARTMENT OF THE INTERIOR NATIONAL PARK SERVICE

### NATIONAL REGISTER OF HISTORIC PLACES PROPERTY PHOTOGRAPH FORM




	SEE INSTRUCTIONS IN HOW TO COMPLETE NATIONAL REGISTER FORMS TYPE ALL ENTRIES IENCLOSE WITH PHOTOGRAPH
1	NAME HISTORIC J. Neely Johnson House
	AND/OR COMMON J. Neely Johnson House
2	LOCATION 1029 F Street CITY, TOWN Sacramento —VICINITY OF COUNTY Sacramento STATE California
3	PHOTO REFERENCE   PHOTO CREDIT Paula Boghosian   DATE OF PHOTO Dec. 1, 1975   NEGATIVE FILED AT Preservation Board , 915 I Street, SAcramento, CA
4	IDENTIFICATION DESCRIBE VIEW, DIRECTION, ETC. IF DISTRICT, GIVE BUILDING NAME & STREET PHOTO NO. 1 - 7 Viore of front door on courth side of street

View of front door on south side of structure at 1029 F St. (lintel and capitals)



#### UNITED STATES DEPARTMENT OF THE INTERIOR NATIONAL PARK SERVICE

## NATIONAL REGISTER OF HISTORIC PLACES PROPERTY PHOTOGRAPH FORM



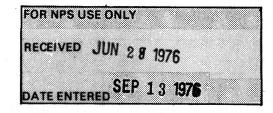
SEE INSTRUCTIONS IN HOW TO COMPLETE NATIONAL REGISTER FORMS TYPE ALL ENTRIES -- ENCLOSE WITH PHOTOGRAPH

1 NAME	4
HISTORIC J. Neely Johnson House	
AND/OR COMMON J. Neely Johnson House	
2 LOCATION 1029 F Street	
CITY, TOWN SacramentoVICINITY OF	COUNTY Sacramento STATE California
<b>3 PHOTO REFERENCE</b>	
PHOTO CREDIT Paula Boghosian	DATE OF PHOTO December 1, 1975
NEGATIVE FILED AT Preservation Board, 915 I Street, Sacrame	ento
4 IDENTIFICATION	
DESCRIBE VIEW, DIRECTION, ETC. IF DISTRICT, GIVE BUILDING NAME & STREET	PHOTO NO. 2 47
View looking to the east at the south w	west elevation



#### UNITED STATES DEPARTMENT OF THE INTERIOR NATIONAL PARK SERVICE

### NATIONAL REGISTER OF HISTORIC PLACES PROPERTY PHOTOGRAPH FORM



	SEE INSTRUCTIONS IN HOW TO COMPLETE NATIONAL REGISTER FORMS TYPE ALL ENTRIES ENCLOSE WITH PHOTOGRAPH
1	NAME
	HISTORIC J. Neely Johnson House
-	AND/OR COMMON J. Neely Johnson House
2	LOCATION 1029 F Street
,	CITY. TOWN SacramentoVICINITY OF COUNTY Sacramento STATECalifornia
3	PHOTO REFERENCE
	PHOTO CREDIT Paula Boghosian DATE OF PHOTO Dec, 1, 1975
	NEGATIVE FILED AT Preservation Board, 915 I St., Sacramento, Califernia'
4	IDENTIFICATION

DESCRIBE VIEW, DIRECTION, ETC. IF DISTRICT, GIVE BUILDING NAME & STREET

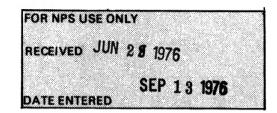
PHOTO NO. 3-17

Medaillion, interior, ceiling of frontparlor, 1029 F St.



> UNITED STATES DEPARTMENT OF THE INTERIOR NATIONAL PARK SERVICE

## NATIONAL REGISTER OF HISTORIC PLACES PROPERTY PHOTOGRAPH FORM



SEE INSTRUCTIONS IN HOW TO COMPLETE NATIONAL REGISTER FORMS TYPE ALL ENTRIES -- IENCLOSE WITH PHOTOGRAPH

## 1 NAME

HISTORIC J. Neely Johnson House

J. Neely Johnson House

1029 F Street

2 LOCATION

AND/OR COMMON

CITY. TOWN Sacramento

\_\_\_\_VICINITY OF

COUNTY Sacramento STATE California

# **3 PHOTO REFERENCE**

PHOTO CREDIT Paula Boghosian

December 1, 1975

NEGATIVE FILED AT

**IDENTIFICATION** 

DESCRIBE VIEW, DIRECTION, ETC. IF DISTRICT, GIVE BUILDING NAME & STREET

PHOTO NO. 4 7


View looking west and slightly south at the east elevation



. .

#### UNITED STATES DEPARTMENT OF THE INTERIOR NATIONAL PARK SERVICE

### NATIONAL REGISTER OF HISTORIC PLACES PROPERTY PHOTOGRAPH FORM



### SEE INSTRUCTIONS IN HOW TO COMPLETE NATIONAL REGISTER FORMS TYPE ALL ENTRIES -- ENCLOSE WITH PHOTOGRAPH

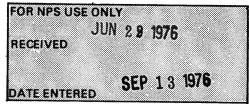
1	NAME	•			
	HISTORIC J. Neely Johnson House				
	AND/OR COMMON J. Neely Johnson House	······································			
2	LOCATION 1029 F Street				
	CITY, TOWN SacramentoVICINITY OF	COUNTY Sacramento STATECalifornia			
3	PHOTO REFERENCE				
	PHOTO CREDIT Paula Boghosian NEGATIVE FILED AT	DATE OF PHOTO December 1, 1975			
	City Hall, Preservation Board 915 I Street	, Sacramento			
4	IDENTIFICATION				
	DESCRIBE VIEW, DIRECTION, ETC. IF DISTRICT, GIVE BUILDING NAME & STREET	PHOTO NO. 5-27			
	View of rear elevation , looking south at	the north elevation			

INT: 2983-75



#### UNITED STATES DEPARTMENT OF THE INTERIOR NATIONAL PARK SERVICE

## NATIONAL REGISTER OF HISTORIC PLACES PROPERTY PHOTOGRAPH FORM



SEE INSTRUCTIONS IN HOW TO COMP TYPE ALL ENTRIES IEN	LETE NATIONAL REGISTER FORMS
1 NAME	
HISTORIC J. Neely Johnson House	
AND/OR COMMON J. Neely Johnson House	
2 LOCATION 1029 F Street CITY. TOWN Sacramento,VICINITY OF	COUNTY Sacramento STATE California
3 PHOTO REFERENCE PHOTO CREDIT Paula Boghosian	DATE OF PHOTO Dec. 1, 1975
NEGATIVE FILED AT Preservation Board, 915	I Street, Sacramento, CA

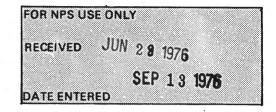
# **IDENTIFICATION**

Describe view. Direction. etc. if District, Give Building NAME & STREET View looking at west and south elevations of structure at 1029 F St. from F Street toward northeast. West elevation is in prominence).



### UNITED STATES DEPARTMENT OF THE INTERIOR NATIONAL PARK SERVICE

### NATIONAL REGISTER OF HISTORIC PLACES PROPERTY PHOTOGRAPH FORM



### SEE INSTRUCTIONS IN HOW TO COMPLETE NATIONAL REGISTER FORMS TYPE ALL ENTRIES -- ENCLOSE WITH PHOTOGRAPH

## 1 NAME

HISTORIC	J.	Neely	Johnson	House
----------	----	-------	---------	-------

AND/OR COMMON

J. Neely Johnson House

### 2 LOCATION 1029 F Street

CITY. TOWN Sacramento

VICINITY OF

TY OF

COUNTY Sacramento STATE California

## **3 PHOTO REFERENCE**

PHOTO CREDIT Paula Boghosian

DATE OF PHOTO Dec. 1, 1975

NEGATIVE FILED AT Preservation Board, 915 I St., Sacramento, CA

# IDENTIFICATION

DESCRIBE VIEW, DIRECTION, ETC. IF DISTRICT, GIVE BUILDING NAME & STREET

PHOTO NO. 747

Interior detail of corner of from parlor including ceiling and wall with frieze and molding 1029 F St.