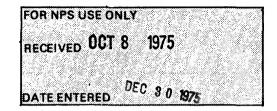


UNITED STATES DEPARTMENT OF THE INTERIOR NATIONAL PARK SERVICE

NATIONAL REGISTER OF HISTORIC PLACES PROPERTY PHOTOGRAPH FORM



SEE INSTRUCTIONS IN HOW TO COMPLETE NATIONAL REGISTER FORMS TYPE ALL ENTRIES ENCLOSE WITH PHOTOGRAPH

NAME

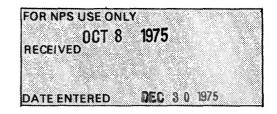
ISTORIC	Gurleyville	Historic	District
---------	-------------	----------	----------

CITY, TOWN	VICINITY OF Mansfield	COUNTY Tolland	STATE CT
PHOTO R	EFERENCE		
PHOTO CREDIT	Bruce Clouette	DATE OF PHOTO	1975
NEGATIVE FILED AT	Connecticut Historical Commission Hartford, CT		
IDENTIFI	CATION		



> UNITED STATES DEPARTMENT OF THE INTERIOR NATIONAL PARK SERVICE

NATIONAL REGISTER OF HISTORIC PLACES PROPERTY PHOTOGRAPH FORM



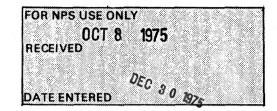
SEE INSTRUCTIONS IN HOW TO COMPLETE NATIONAL REGISTER FORMS TYPE ALL ENTRIES -- ENCLOSE WITH PHOTOGRAPH

1	NAME					
	HISTORIC	Gurleyville	Historic Di	istrict		
	AND/OR COMMON					
2	LOCATION	J				
	CITY, TOWN	Mansfield	VICINITY	OF	COUNTY Tolland	STATE CT
3	PHOTO RE	FERENCE				
	PHOTO CREDIT	Bruce Cloue	tte		DATE OF PHOTO	1975
	NEGATIVE FILED AT	Connecticut Hartford,	Historical CT	Commission		
4	IDENTIFIC	ATION				
	DESCRIBE VIEW, DIRE	CTION, ETC. IF DISTRIC	T, GIVE BUILDING NA	ME & STREET		ΡΗΟΤΟ ΝΟ.
Rui	ins, Royce si	lk mill (1),	view north			2 of 12



UNITED STATES DEPARTMENT OF THE INTERIOR NATIONAL PARK SERVICE

NATIONAL REGISTER OF HISTORIC PLACES PROPERTY PHOTOGRAPH FORM



SEE INSTRUCTIONS IN HOW TO COMPLETE NATIONAL REGISTER FORMS TYPE ALL ENTRIES -- IENCLOSE WITH PHOTOGRAPH

1	NAME			
	HISTORIC	Gurleyville Historic District	ι,	
	AND/OR COMMON			
2	LOCATION	J .		
	CITY, TOWN	MansfieldVICINITY OF	COUNTY Tolland	STATE CT
3	PHOTO RE	FERENCE		
	PHOTO CREDIT	Bruce Clouette	DATE OF PHOTO	1975
	NEGATIVE FILED AT	Connecticut Historical Commission Hartford, CT		
4	IDENTIFIC	ATION	.*	
		CTION, ETC. IF DISTRICT, GIVE BUILDING NAME & STREET		PHOTO NO.


Ruins, Grist Mill dam (2), view north

3 mil



> UNITED STATES DEPARTMENT OF THE INTERIOR NATIONAL PARK SERVICE

NATIONAL REGISTER OF HISTORIC PLACES PROPERTY PHOTOGRAPH FORM



SEE INSTRUCTIONS IN HOW TO COMPLETE NATIONAL REGISTER FORMS TYPE ALL ENTRIES -- ENCLOSE WITH PHOTOGRAPH

1 NAME

HISTORIC

Gurleyville Historic District

AND/OR COMMON

2	LOCATION	J		
	CITY, TOWN	Mansfield	COUNTY Tolland	STATE CT
3	PHOTO RE	FERENCE		
	PHOTO CREDIT	Bruce Clouette	DATE OF PHOTO	1975
	NEGATIVE FILED AT	Connecticut Historical Commission Hartford, CT	n	

DESCRIBE VIEW, DIRECTION, ETC. IF DISTRICT, GIVE BUILDING NAME & STREET


PHOTO NO.

Grist Mill (2), view northeast



UNITED STATES DEPARTMENT OF THE INTERIOR NATIONAL PARK SERVICE

NATIONAL REGISTER OF HISTORIC PLACES PROPERTY PHOTOGRAPH FORM



SEE INSTRUCTIONS IN HOW TO COMPLETE NATIONAL REGISTER FORMS TYPE ALL ENTRIES -- ENCLOSE WITH PHOTOGRAPH

1 NAME

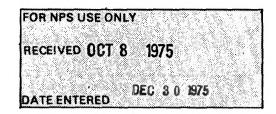
HISTORIC Gurleyville Historic District

HOTO CREDIT Bruce Clouette DATE OF PHOTO 1975	uette DATE OF PHOTO 1975 ut Historical Commission	ITY, TOWN	VICINITY OF	COUNTY	STATE
REGATIVE FILED AT Connecticut Historical Commission	uette DATE OF PHOTO 1975 ut Historical Commission <u>CT</u>		Mansfield	Tolland	CT
NEGATIVE FILED AT Connecticut Historical Commission	ut Historical Commission CT	PHOTO RE	FERENCE		
connecticut Aistorical commission	<u>CT</u>	HOTO CREDIT	Bruce Clouette	DATE OF PHOTO	1975
	RICT GIVE BUILDING NAME & STREET PHOTO NO	IEGATIVE FILED AT		sion	
DENTIFICATION	RICT GIVE BUILDING NAME & STREET PHOTO NO	DENTIFIC	ATION		



> UNITED STATES DEPARTMENT OF THE INTERIOR NATIONAL PARK SERVICE

NATIONAL REGISTER OF HISTORIC PLACES PROPERTY PHOTOGRAPH FORM



SEE INSTRUCTIONS IN HOW TO COMPLETE NATIONAL REGISTER FORMS TYPE ALL ENTRIES ENCLOSE WITH PHOTOGRAPH

1 NAME

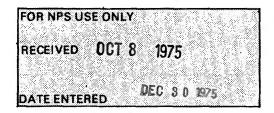
HISTORIC	Gurleyville	Historic	District
----------	-------------	----------	----------

TY, TOWN	VICINITY OF Mansfield	COUNTY Tolland	STÀTE CT
PHOTO RI	EFERENCE		~~
HOTO CREDIT	Bruce Clouette	DATE OF PHOTO	1975
NEGATIVE FILED AT	Connecticut Historical Commission Hartford, CT	n	
IDENTIFIC	CATION		
DESCRIBE VIEW, DIR	ECTION, ETC. IF DISTRICT, GIVE BUILDING NAME & STREET		ΡΗΟΤΟ ΝΟ.
amin Davis.	Jr. House (6), 662 Chaffeeville H	Road, view east	6 4/2



UNITED STATES DEPARTMENT OF THE INTERIOR NATIONAL PARK SERVICE

NATIONAL REGISTER OF HISTORIC PLACES PROPERTY PHOTOGRAPH FORM



SEE INSTRUCTIONS IN HOW TO COMPLETE NATIONAL REGISTER FORMS TYPE ALL ENTRIES ENCLOSE WITH PHOTOGRAPH

1 NAME

HISTORIC


Gurleyville Historic District

LOCATIO	N		
CITY, TOWN	VICINITY OF	COUNTY	STATE
·	Mansfield	Tolland	CT
PHOTO R	EFERENCE		
PHOTO CREDIT	Bruce Clouette	DATE OF PHOTO	1975
NEGATIVE FILED AT	Connecticut Historical Commiss Hartford, CT	sion	
IDENTIFI	CATION		
DESCRIBE VIEW, DI	RECTION, ETC. IF DISTRICT, GIVE BUILDING NAME & STRE	ET	ΡΗΟΤΟ ΝΟ.
is Brown How	se (7), 667 Chaffeeville Road,	view west	7 412



UNITED STATES DEPARTMENT OF THE INTERIOR NATIONAL PARK SERVICE

NATIONAL REGISTER OF HISTORIC PLACES PROPERTY PHOTOGRAPH FORM



SEE INSTRUCTIONS IN HOW TO COMPLETE NATIONAL REGISTER FORMS TYPE ALL ENTRIES ENCLOSE WITH PHOTOGRAPH

	Gurleyville	Historic	District
AND/OR COMMON			
	·····		


		Mansfield	Tolland	CT
B PI	HOTO REF	ERENCE		
РНС	OTO CREDIT	Bruce Clouette	DATE OF PHOTO	1975
NEG	GATIVE FILED AT	Connecticut Historical Commis Hartford, CT	sion	

Methodist parsonage (8), 670 Chaffeeville Road, view northeast



> UNITED STATES DEPARTMENT OF THE INTERIOR NATIONAL PARK SERVICE

NATIONAL REGISTER OF HISTORIC PLACES PROPERTY PHOTOGRAPH FORM



SEE INSTRUCTIONS IN HOW TO COMPLETE NATIONAL REGISTER FORMS TYPE ALL ENTRIES ENCLOSE WITH PHOTOGRAPH

1	NAME
	HISTORIC

Gurleyville Historic District

AND/OR COMMON


CITY, TOWN	VICINITY OF	COUNTY	STATE
	Mansfield	Tolland	CT
PHOTO RE	FERENCE		
HOTO CREDIT	Bruce Clouette	DATE OF PHOTO	1975
NEGATIVE FILED AT	Connecticut Historical Commission Hartford CT	n	
IDENTIFIC	ATION	3	

old schoolhouse(12), and Lucius Gurley house (11), 326 Gurleyville Road, view east



> UNITED STATES DEPARTMENT OF THE INTERIOR NATIONAL PARK SERVICE

NATIONAL REGISTER OF HISTORIC PLACES **PROPERTY PHOTOGRAPH FORM**



SE	E INSTRUCTIONS IN HOW TO COMPLETE A TYPE ALL ENTRIES ENCLOS		
1 NAME			
HISTORIC	Gurleyville Historic District		
AND/OR COMMON			
2 LOCATIO	N		
CITY, TOWN	VICINITY OF	COUNTY	STATE
	Mansfield	Tolland	CT
B PHOTOR	EFERENCE	.,	
PHOTO CREDIT	Bruce Clouette	DATE OF PHOTO	1975
NEGATIVE FILED AT	Connecticut Historical Commission Hartford CT	L	
IDENTIFI	CATION		
	RECTION FTC IF DISTRICT GIVE BUILDING NAME & STREET		ΡΗΟΤΟ ΝΟ


David Royce House (15), 309 Gurleyville Road, view northwest

10 of 12



UNITED STATES DEPARTMENT OF THE INTERIOR NATIONAL PARK SERVICE

NATIONAL REGISTER OF HISTORIC PLACES **PROPERTY PHOTOGRAPH FORM**



SEE INSTRUCTIONS IN HOW TO COMPLETE NATIONAL REGISTER FORMS TYPE ALL ENTRIES __ENCLOSE WITH PHOTOGRAPH

1 NAME

HISTORIC

Gurleyville Historic District

AND/OR COMMON

LOCATION	J		
CITY, TOWN	MansfieldVICINITY OF	COUNTY Tolland	STATE CT
PHOTO RE	FERENCE		
PHOTO CREDIT	Bruce Clouette	DATE OF PHOTO	1975
NEGATIVE FILED AT	Connecticut Historical Comm: Hartford, CT	ission	

DESCRIBE VIEW, DIRECTION, ETC. IF DISTRICT, GIVE BUILDING NAME & STREET

PHOTO NO.

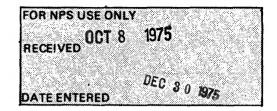
E.B. Smith house (17), 310 Gurleyville Road, view south

11 4m



> UNITED STATES DEPARTMENT OF THE INTERIOR NATIONAL PARK SERVICE

NATIONAL REGISTER OF HISTORIC PLACES PROPERTY PHOTOGRAPH FORM



SEE INSTRUCTIONS IN HOW TO COMPLETE NATIONAL REGISTER FORMS TYPE ALL ENTRIES ENCLOSE WITH PHOTOGRAPH

1	NAME					
	HISTORIC	Gurleyville Histor	ric District			
	AND/OR COMMON					
2	LOCATION	J				
	CITY, TOWN	V	CINITY OF	COUNTY		STATE
		Mansfield,		Tolland		CT
3.	PHOTO RE	FERENCE				
	PHOTO CREDIT	Bruce Clouette		DATE OF PHOTO	1975	
	NEGATIVE FILED AT	Connecticut Histor Hartford, CT	rical Commission	1		
4	IDENTIFIC	ATION				
	DESCRIBE VIEW, DIRE	CTION, ETC. IF DISTRICT, GIVE BUIL	DING NAME & STREET			PHOTO NO.
	a) 304 Guml	Wrille Dead star				12 412

House(18), 304 Gurleyville Road, view south