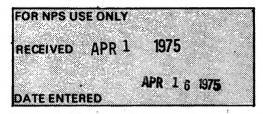


> UNITED STATES DEPARTMENT OF THE INTERIOR NATIONAL PARK SERVICE

NATIONAL REGISTER OF HISTORIC PLACES PROPERTY PHOTOGRAPH FORM

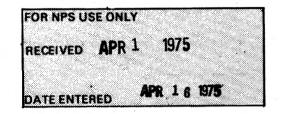


SE	E INSTRUCTIONS IN HOW TO COMPLETE NATIONAL REGISTER FORMS TYPE ALL ENTRIES ENCLOSE WITH PHOTOGRAPH
1 NAME	
HISTORIC	MORMON STATION (FORT)
AND/OR COMMON	Town of Genoa
2 LOCATIO	N
CITY, TOWN	GenoaVICINITY OF Carson Citogunty Douglas STATE Nevada
3 PHOTOR	EFERENCE
PHOTO CREDIT	W.E. Wieprecht DATE OF PHOTO March 73
NEGATIVE FILED AT	Nevada State Park System, Room 221, Nye Bldg. Carson City
IDENTIFI	CATION PROPERTY OF THE NATIONAL REGISTER RECTION, ETC. IF DISTRICT, GIVE BUILDING NAME & STREET PHOTO NO.
	The view is westernly along Genoa lane (Nixon Street). In the foreground is the Juchtzer Home (1856); beyond lies the Pink House (1856). $\#1538$



UNITED STATES DEPARTMENT OF THE INTERIOR NATIONAL PARK SERVICE

NATIONAL REGISTER OF HISTORIC PLACES PROPERTY PHOTOGRAPH FORM



SEE INSTRUCTIONS IN HOW TO COMPLETE NATIONAL REGISTER FORMS TYPE ALL ENTRIES ENCLOSE WITH PHOTOGRAPH

1	NAME		
	HISTORIC	MORMON STATION (FORT)	
	AND/OR COMMON	Town of Genoa	
2	LOCATIO)N	
	CITY, TOWN	GenoaVICINITY OF Carson City Douglas	STATENevada
3	PHOTO R	EFERENCE	
	PHOTO CREDIT	W.E. Wieprecht DATE OF PHOTO March	1973
	NEGATIVE FILED A	Nevada State Park System, Room 221-Nye Bldg.,Car	son City
4	IDENTIFI	CATION PROPERTY OF THE NATIONAL REGISTE	R Hoto NO.
	#278	View is to the West from Foothill Road showing the homes. On the left is the Hans Meyer-Kassel (pre- home. On the right is the "Lucky Bill" Thorring tenant)house. "Lucky Bill was hanged from a near	two historical esent tenant) ton (historic




1

2

UNITED STATES DEPARTMENT OF THE INTERIOR NATIONAL PARK SERVICE

NATIONAL REGISTER OF HISTORIC PLACES **PROPERTY PHOTOGRAPH FORM**



S	EE INSTRUCTIONS IN HOW TO COMPLETE NATIONAL REGISTER FORMS	
	TYPE ALL ENTRIES ENCLOSE WITH PHOTOGRAPH	
NAME		
HISTORIC	MORMON STATION (FORT)	
AND/OR COMMON	Town of Genoa	
LOCATIC	N	

____VICINITY OF Carson CitopUNTY Douglas CITY, TOWN Genoa **STATE**Nevada

PHOTO REFERENCE

W.E. Wieprecht PHOTO CREDIT


DATE OF PHOTO June 1974

NEGATIVE FILED AT Nevada State Park System, Room 221 - Nye Bldg. Carson City

IDENTIFICATION


ENTY OF THE NATIONAL RE DESCRIBE VIEW, DIRECTION, ETC. IF DISTRICT, GIVE BUILDING NAME & STREET

Non-historic property near center of historic Block 45, Lot district. View is SSE. Tip of Masonic Hall roof 13 seen in left background.



> UNITED STATES DEPARTMENT OF THE INTERIOR NATIONAL PARK SERVICE

NATIONAL REGISTER OF HISTORIC PLACES PROPERTY PHOTOGRAPH FORM



SEE INSTRUCTIONS IN HOW TO COMPLETE NATIONAL REGISTER FORMS TYPE ALL ENTRIES ENCLOSE WITH PHOTOGRAPH

1 NAME

HISTORIC MORMON STATION (FORT)

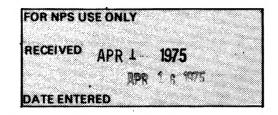
AND/OR COMMON TOWN of Genoa

2	LOCATIO	N			
	ĊITY, TOWN	Genoa	VICINITY OF Carson	Cit ^{COUNTY} Douglas	STATENevada
3	PHOTO R	EFERENCE	· · · ·		
	PHOTO CREDIT	W.E. Wieprecht	•	ДАТЕ ОГ РНОТО Ј Ш	ne 1974
	NEGATIVE FILED A	Nevada State P	ark System, Room	n 221-Nye Bldg.	Carson City
4	IDENTIFI DESCRIBE VIEW, D	CATION	PROPERTY OF 1	THE NATIONAL R	EGISTEBNO. Block 17
1	#4088	proposed histo	esidence near No ric district. Vi f the Sierra New	orth boundary of lew is West tow	10ts, 11, 12, 7 f 8. ards




> UNITED STATES DEPARTMENT OF THE INTERIOR NATIONAL PARK SERVICE

NATIONAL REGISTER OF HISTORIC PLACES PROPERTY PHOTOGRAPH FORM




SEE INSTRUCTIONS IN HOW TO COMPLETE NATIONAL REGISTER FORMS TYPE ALL ENTRIES ENCLOSE WITH PHOTOGRAPH

1	NAME	
,	HISTORIC	MORMON STATION (FORT)
	AND/OR COMMON	Town of Genoa
2	LOCATIO	N
	CITY, TOWN	GenoaVICINITY OFCarson CityOUNTY Douglas STATE Nevada
3	PHOTO R	EFERENCE
	PHOTO CREDIT	W.E. Wieprecht DATE OF PHOTO June 1974
	NEGATIVE FILED AT	Nevada State Park System, Room 221 - Nye Bldg. Carson City
4	IDENTIFI	
#	DESCRIBE VIEW, DIF	RECTION, ETC. IF DISTRICT, GIVE BUILDING NAME & STREET Non-historic property near center of historic Block 20, lot district. View is South. Rear of historic court house seen at left of picture.




UNITED STATES DEPARTMENT OF THE INTERIOR NATIONAL PARK SERVICE

NATIONAL REGISTER OF HISTORIC PLACES PROPERTY PHOTOGRAPH FORM




SEE INSTRUCTIONS IN HOW TO COMPLETE NATIONAL REGISTER FORMS TYPE ALL ENTRIES ENCLOSE WITH PHOTOGRAPH

1	NAME		
	HISTORIC	MORMON STATION (FORT)	
	AND/OR COMMON	Town of Genoa	
2	LOCATIO		
	CITY, TOWN	Genoa VICINITY OF Carson City Douglas STATE Nevada	
3	PHOTO R	EFERENCE	
	PHOTO CREDIT	W.E. Wieprecht DATE OF PHOTO June 1974	
	NEGATIVE FILED AT	Nevada State Park System, Room 221 - Nye Bldg, Carson City	
4	IDENTIFI Describe view, D	CATION IRECTION. ETC. IF DISTRICT. GIVE BUILDING NAME & STREET Non-historic property at center of historic Block 8, lot 17	, _
		district. View is WSW. Masonic Hall in back-	3,
7	£ 6 0 8 .	groung. 19 77	



	UNITED STATES DEPARTMENT OF THE INTERIOR NATIONAL PARK SERVICE	NEVADA	
	NATIONAL REGISTER OF HISTORIC PLACES	Douglas	
	PROPERTY PHOTOGRAPH FORM	FOR NPS USE ONLY	
		ENTRY NUMBER DA	TE
S	(Type all entries - attach to or enclose with photograph)	APR 1 6 1975	
z	1. NAME	· · · · ·	
0	COMMON: Genoa		
	AND/OR HISTORIC: MORMON Station (Fort)		
F	2. LOCATION		
U	STREET AND NUMBER: Twelve miles SW of Carson City an	d 7 miles NW of Mind	len
	CITY OR TOWN:		
R		113 4	$\langle \rangle$
-	STATE: CODE COUNTY:	190 RECEIVEL	DE
S	Nevada 32 Dou	Iglas SFP 1 2 1979	15
Z	3. PHOTO REFERENCE	N	
_	PHOTO CREDIT: Nevada State Park System	H NATIONAL	_#
	DATE OF PHOTO: March 1973		A
ш	NEGATIVE FILED AT:		$\langle \mathbf{v} \rangle$
ш	Office of Nevada State Park S	System V	
S	DESCRIBE VIEW, DIRECTION, ETC.		
	View to NNW down Foothill Road to house.	wards the old Court-	
	#7078		



UNITED STATES DEPARTMENT OF THE INTERIOR NATIONAL PARK SERVICE	NEVADA	i.
NATIONAL REGISTER OF HISTORIC PLACES	Douglas	
PROPERTY PHOTOGRAPH FORM	FOR NPS USE ON	ILY .
(Type all entries - attach to or enclose with photograph)	ENTRY NUMBER	DATE
	APP 1. A NOTE	
NAME		
COMMON: Genoa		1000
AND/OR HISTORIC: MORMON Station (Fort)	· · · · · · · · · · · · · · · · · · ·	
LOCATION		
STREET AND NUMBER:		
Twelve miles SW of Carson City a	nd 7 miles NW of	Minder
CITY OR TOWN:	_	
STATE: CODE COUNTY:	10	III CODE
Nevada 32	Douglas OV	-n 00
Nevada 32	Douglasov A	ED 00
	RECEN	ED 00
PHOTO REFERENCE	CO SEP 1	ED 000 2 1973
. PHOTO REFERENCE Рното сверит: Nevada State Park System	CO SEP 1	2 1973
РНОТО REFERENCE Рното сверит: Nevada State Park System рате об рното: March 1973	CO SEP 1	1973 IONAL SISTER
. PHOTO REFERENCE PHOTO CREDIT: Nevada State Park System DATE OF PHOTO: March 1973 NEGATIVE FILED AT: Office of Nevada State Park S 4 IDENTIFICATION	CO SEP 1	ED 00 2 1973 IONAL GISTER
PHOTO REFERENCE PHOTO CREDIT: Nevada State Park System DATE OF PHOTO: March 1973 Negative Filed AT: Office of Nevada State Park S	CO SEP 1	ED 00 2 1973 IONAL GISTER
PHOTO REFERENCE PHOTO CREDIT: Nevada State Park System DATE OF PHOTO: March 1973 NEGATIVE FILED AT: Office of Nevada State Park S 4. DENTIFICATION DESCRIBE VIEW, DIRECTION, ETC. View to the SSW from Mormon Stat	ystem F NAT	TALLE
 PHOTO REFERENCE PHOTO CREDIT: Nevada State Park System DATE OF PHOTO: March 1973 NEGATIVE FILED AT: Office of Nevada State Park S IDENTIFICATION DESCRIBE VIEW, DIRECTION, ETC. 	ystem F NAT	TALLE
PHOTO REFERENCE PHOTO CREDIT: Nevada State Park System DATE OF PHOTO: March 1973 NEGATIVE FILED AT: Office of Nevada State Park S 4. DENTIFICATION DESCRIBE VIEW, DIRECTION, ETC. View to the SSW from Mormon Stat	ystem F NAT	14116