


UNITED STATES DEPARTMENT OF THE INTERIOR
NATIONAL PARK SERVICE

NATIONAL REGISTER OF HISTORIC PLACES PROPERTY PHOTOGRAPH FORM



SEE INSTRUCTIONS IN HOW TO COMPLETE NATIONAL REGISTER FORMS TYPE ALL ENTRIES -- ENCLOSE WITH PHOTOGRAPH

1	NAME
	7 47 TYAT

HISTORIC Ward-Meade House

AND/OR COMMON

2 LOCATION

CITY. TOWN Topeka _VICINITY OF

COUNTY

STATE Kansas

3 PHOTO REFERENCE

PHOTO CREDIT

DATE OF PHOTO

c. late 1870's

NEGATIVE FILED AT

unknown

Photo Archives, Kansas State Historical Society

4 IDENTIFICATION


DESCRIBE VIEW, DIRECTION, ETC. IF DISTRICT, GIVE BUILDING NAME & STREET

Copy of the oldest known view of the Anthony Ward House. Taken from the southeast, it shows the east front and part of the south. The windows on these sides are shuttered and there are no covered porches.



UNITED STATES DEPARTMENT OF THE INTERIOR.
NATIONAL PARK SERVICE

NATIONAL REGISTER OF HISTORIC PLACES PROPERTY PHOTOGRAPH FORM



SEE INSTRUCTIONS IN HOW TO COMPLETE NATIONAL REGISTER FORMS

TYPE ALL ENTRIES -- ENCLOSE WITH PHOTOGRAPH

	RIARA	-
.1.	NAM	Ľ

HISTORIC

Ward-Meade House

AND/OR COMMON

2 LOCATION

CITY, TOWN
Topeka

VICINITY OF

COUNTY

STATE Kansas

PHOTO REFERENCE

PHOTO CREDIT Unknown

DATE OF PHOTO

c. 1914

NEGATIVE FILED AT

Photo Archives, Kansas State Historical Society

4 IDENTIFICATION

DESCRIBE VIEW, DIRECTION, ETC. IF DISTRICT, GIVE BUILDING NAME & STREET


PHOTO NO. 2 49

Copy of a photograph made a few years after the extensive remodeling of the Meades. An appearance similar to this is the goal of the current restoration project.



> UNITED STATES DEPARTMENT OF THE INTERIOR NATIONAL PARK SERVICE

NATIONAL REGISTER OF HISTORIC PLACES PROPERTY PHOTOGRAPH FORM



SEE INSTRUCTIONS IN HOW TO COMPLETE NATIONAL REGISTER FORMS TYPE ALL ENTRIES -- ENCLOSE WITH PHOTOGRAPH

NAME

HISTORIC

Ward-Meade House

AND/OR COMMON

LOCATION

CITY, TOWN

VICINITY OF

COUNTY

STATE

Topeka

Shawnee

Kansas

PHOTO REFERENCE

PHOTO CREDIT Richard Pankratz

DATE OF PHOTO April 17, 1975

Historic Sites Survey

NEGATIVE FILED AT

Historic Sites Survey, Kansas State Historical Society


IDENTIFICATION

DESCRIBE VIEW DIRECTION ETC. IF DISTRICT, GIVE BUILDING NAME & STREET View of the Ward-Meade house taken from the botanical garden to the east. 1972 one-story brick addition is visible to the right.



UNITED STATES DEPARTMENT OF THE INTERIOR
NATIONAL PARK SERVICE

NATIONAL REGISTER OF HISTORIC PLACES PROPERTY PHOTOGRAPH FORM



SEE INSTRUCTIONS IN HOW TO COMPLETE NATIONAL REGISTER FORMS TYPE ALL ENTRIES -- ENCLOSE WITH PHOTOGRAPH

1. NAME

HISTORIC

Ward-Meade House

AND/OR COMMON

2 LOCATION

city, town Topeka __VICINITY OF

COUNTY

STATE

Shawnee Kansas

3 PHOTO REFERENCE

PHOTO CREDIT Richard Pankratz

DATE OF PHOTO April 17, 1975

NEGATIVE FILED AT

Historic Sites Survey, Kansas State Historical Society

IDENTIFICATION

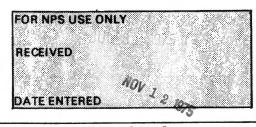
DESCRIBE VIEW, DIRECTION, ETC. IF DISTRICT, GIVE BUILDING NAME & STREET View of the Ward-Meade house from the southeast.

РНОТО NO. 4 (



UNITED STATES DEPARTMENT OF THE INTERIOR NATIONAL PARK SERVICE

NATIONAL REGISTER OF HISTORIC PLACES PROPERTY PHOTOGRAPH FORM



SEE INSTRUCTIONS IN HOW TO COMPLETE NATIONAL REGISTER FORMS

TYPE ALL ENTRIES -- ENCLOSE WITH PHOTOGRAPH

.1.	NAME

HISTORIC

Ward-Meade House

AND/OR COMMON

2 LOCATION

CITY, TOWN Topeka ___VICINITY OF

COUNTY

STATE Kansas

3 PHOTO REFERENCE

PHOTO CREDIT Richard Pankratz

DATE OF PHOTO

April 17, 1975

NEGATIVE FILED AT

Historic Sites Survey, Kansas State Historical Society

4 IDENTIFICATION

DESCRIBE VIEW, DIRECTION, ETC. IF DISTRICT, GIVE BUILDING NAME & STREET


PHOTO NO. 5 or

View of the two-story porch from the east, showing the four Ionic columns.



UNITED STATES DEPARTMENT OF THE INTERIOR NATIONAL PARK SERVICE

NATIONAL REGISTER OF HISTORIC PLACES PROPERTY PHOTOGRAPH FORM



SEE INSTRUCTIONS IN HOW TO COMPLETE NATIONAL REGISTER FORMS

TYPE ALL ENTRIES -- ENCLOSE WITH PHOTOGRAPH

. 1	NAM	F
· T ,	TAN TIAN	_

HISTORIC Ward-Meade House

AND/OR COMMON

2 LOCATION

CITY, TOWN Topeka __VICINITY OF

COUNTY

Shawnee

STATE

Kansas

3 PHOTO REFERENCE

PHOTO CREDIT Richard Pankratz

DATE OF PHOTO April 17, 1975

NEGATIVE FILED AT

Historic Sites Survey, Kansas State Historical Society

4 IDENTIFICATION

DESCRIBE VIEW, DIRECTION, ETC. IF DISTRICT, GIVE BUILDING NAME & STREET

РНОТО NO. 6

View of the Ward-Meade house from the northeast showing the 1972 meeting room addition.



UNITED STATES DEPARTMENT OF THE INTERIOR NATIONAL PARK SERVICE

NATIONAL REGISTER OF HISTORIC PLACES PROPERTY PHOTOGRAPH FORM

RECEIVED NOV 1 2 1975

SEE INSTRUCTIONS IN HOW TO COMPLETE NATIONAL REGISTER FORMS

TYPE ALL ENTRIES -- ENCLOSE WITH PHOTOGRAPH

11.	NAM	1E
· I ·	T AT TTA	

HISTORIC

Ward-Meade House

AND/OR COMMON

2 LOCATION

CITY, TOWN
Topeka

_VICINITY OF

COUNTY

STATE Kansas

3 PHOTO REFERENCE

PHOTO CREDIT Richard Pankratz

DATE OF PHOTO April 17, 1975

NEGATIVE FILED AT

Historic Sites Survey, Kansas State Historical Society

4 IDENTIFICATION

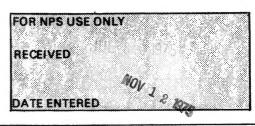
DESCRIBE VIEW, DIRECTION, ETC. IF DISTRICT, GIVE BUILDING NAME & STREET

View of the double-door front entrance from the east with the large dressed stone door lintel



UNITED STATES DEPARTMENT OF THE INTERIOR
NATIONAL PARK SERVICE

NATIONAL REGISTER OF HISTORIC PLACES PROPERTY PHOTOGRAPH FORM



SEE INSTRUCTIONS IN HOW TO COMPLETE NATIONAL REGISTER FORMS

TYPE ALL ENTRIES -- ENCLOSE WITH PHOTOGRAPH

	RIABATT
11.	NAME

HISTORIC Ward-Meade House

AND/OR COMMON

2 LOCATION

CITY TOWN

___VICINITY OF

COUNTY

STATE

Topeka

Shawnee

Kansas

PHOTO REFERENCE

PHOTO CREDIT Dr. Richard Meidinger

DATE OF PHOTO March, 1975

NEGATIVE FILED AT

Historic Sites Survey, Kansas State Historical Society

4 IDENTIFICATION

DESCRIBE VIEW, DIRECTION, ETC. IF DISTRICT, GIVE BUILDING NAME & STREET


PHOTO NO. 8

View of the Ward-Meade House from the southwest showing the 1898 additions and changes to the building. The portion to the right is the original 1870 house; the two round-arched second floor windows were cut in 1898.



UNITED STATES DEPARTMENT OF THE INTERIOR
NATIONAL PARK SERVICE

NATIONAL REGISTER OF HISTORIC PLACES PROPERTY PHOTOGRAPH FORM



SEE INSTRUCTIONS IN HOW TO COMPLETE NATIONAL REGISTER FORMS

TYPE ALL ENTRIES -- ENCLOSE WITH PHOTOGRAPH

11.	NAME
' A.	

HISTORIC

Ward-Meade House

AND/OR COMMON

2 LOCATION

CITY. TOWN Topeka __VICINITY OF

COUNTY

Shawnee

STATE

Kansas

3 PHOTO REFERENCE

PHOTO CREDIT Dr. Richard Meidinger

DATE OF PHOTO March, 1975

NEGATIVE FILED AT

Historic Sites Survey, Kansas State Historical Society

4 IDENTIFICATION

DESCRIBE VIEW, DIRECTION, ETC. IF DISTRICT, GIVE BUILDING NAME & STREET

PHOTO NO. 9

View of the Ward-Meade House taken from the access road to the south. The modernistic fountain in the foreground is placed about 50 feet south of the house.