


Form No. 10-301a (Pev. 10-7.)

> UNITED STATES DEPARTMENT OF THE INTERIOR NATIONAL PARK SERVICE

NATIONAL REGISTER OF HISTORIC PLACES PROPERTY PHOTOGRAPH FORM



SEE INSTRUCTIONS IN HOW TO COMPLETE NATIONAL REGISTER FORMS TYPE ALL ENTRIES ENCLOSE WITH PHOTOGRAPH

1	NAME			
	HISTORIC	Sanders Hill	· .	
	AND/OR COMM	ION		
2	LOCAT	ION		
	CITY, TOWN	Montrose	X VICINITY OF Laurens COUNTY Georgia STATE	1
3	PHOTO CREDIT	David Kaminsky	DATE OF PHOTO April 1975	
	NEGATIVE FILE	DAT Department of	Natural Resources	
4	IDENTI	FICATION		
	DESCRIBE VIEW	, DIRECTION, ETC. IF DISTRICT,	GIVE BUILDING NAME & STREET	
		Hill House, looking \mathcal{R}	g southeast.	
	V4	0_	PROPERTY OF THE NATIONAL REGISTER	
			THE RATIONAL REUSIER	




Form No. 10-301a (Pev. 10-7))

> UNITED STATES DEPARTMENT OF THE INTERIOR NATIONAL PARK SERVICE

NATIONAL REGISTER OF HISTORIC PLACES PROPERTY PHOTOGRAPH FORM

The front of Sanders Hill House, house faces west.



SEE INSTRUCTIONS IN HOW TO COMPLETE NATIONAL REGISTER FORMS

1	NAME					
	HISTORIC Sa	anders Hill				
	AND/OR COMMO	N ,		· · · · · · · · · · · · · · · · · · ·		
2	LOCATI	ON	;†			· ~
	CITY, TOWN	Montrose	_ <u>x</u> _VICINITY OF	Laurens	COUNTY Geor	gia state
3	РНОТО	REFERENCE				
	PHOTO CREDIT	David Kaminsky			DATE OF PHOTO	April, 1975
	NEGATIVE FILED	AT Department of	Natural Reso	urces		
4	IDENTIF	ICATION				
	DESCRIBE VIEW	DIRECTION. ETC. IF DISTRICT. O		STREET		

#203


THE REPORT OF A DESCRIPTION OF A DESCRIP



Form No. 10-301a (Pev. 10-7.+)

UNITED STATES DEPARTMENT OF THE INTERIOR NATIONAL PARK SERVICE

NATIONAL REGISTER OF HISTORIC PLACES PROPERTY PHOTOGRAPH FORM



SEE INSTRUCTIONS IN HOW TO COMPLETE NATIONAL REGISTER FORMS TYPE ALL ENTRIES ENCLOSE WITH PHOTOGRAPH

NAME		'			
HISTORIC Sand	lers Hill				
AND/OR COMMON	-				
LOCATION	J				-
CITY, TOWN MO	ntrose	X_VICINITY OF	Laurens	COUNTY Geo	orgia state
PHOTO RE	FERENCE				
PHOTO CREDIT	David Kaminsky			DATE OF PHOTO	April, 1975
NEGATIVE FILED AT	Department of	Natural Reso	ources		

DESCRIBE VIEW, DIRECTION, ETC. IF DISTRICT. GIVE BUILDING NAME & STREET Sanders Hill House, looking north east. PHOTO NO

H m