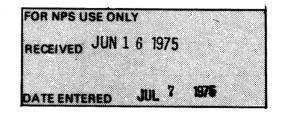



> UNITED STATES DEPARTMENT OF THE INTERIOR NATIONAL PARK SERVICE

NATIONAL REGISTER OF HISTORIC PLACES PROPERTY PHOTOGRAPH FORM



SEE INSTRUCTIONS IN HOW TO COMPLETE NATIONAL REGISTER FORMS TYPE ALL ENTRIES -- ENCLOSE WITH PHOTOGRAPH

1	NAME HISTORIC						
ç	AND/OR COMMON	Yorba-Slaughte	er Adobe		a j ^{er} teat		
2	LOCATION	17127 Pomona	Rincon Road				
	сіту, тоwn Chino			San	county Bernardino	state California	. '
3	PHOTO CREDIT NEGATIVE FILED AT	FERENCE John Dokken San Bernarding	• County Region	nal Parks	DATE OF PHOTO Department	March 18, 1975	
4	IDENTIFIC DESCRIBE VIEW. DIRE Southy	ATION CTION, ETC. IF DISTRICT, G vest corner of a	dobe. Directi	ion of ph		PHOTO NO 22 st IAL, REGISTER	



> UNITED STATES DEPARTMENT OF THE INTERIOR NATIONAL PARK SERVICE

NATIONAL REGISTER OF HISTORIC PLACES PROPERTY PHOTOGRAPH FORM

	JUN 1	e 1975	
	JUN +	9 131 3	
RECEIVED			
· · · · ·			

SEE INSTRUCTIONS IN HOW TO COMPLETE NATIONAL REGISTER FORMS TYPE ALL ENTRIES -- ENCLOSE WITH PHOTOGRAPH

1	NAME				
·	AND/OR COMMON Yorba-Slaughter	Adobe			
2	LOCATION CITY, TOWN Chino		county San Bernardino	state California	
3	PHOTO REFERENCE PHOTO CREDIT John Dokken NEGATIVE FILED AT San Bernardino Co	ounty Regional	DATE OF PHOTO Parks Department	March 18, 1975	
4	IDENTIFICATION DESCRIBE VIEW, DIRECTION, ETC. IF DISTRICT, GIVE East side of adobe, sho # 2 % 5		· · · · · · · · · · · · · · · · · · ·	PHOTO NO] West. TIONAL REGISTER	



> UNITED STATES DEPARTMENT OF THE INTERIOR NATIONAL PARK SERVICE

NATIONAL REGISTER OF HISTORIC PLACES PROPERTY PHOTOGRAPH FORM

FOR NPS USE ONLY JUN 1 6 1975 RECEIVED 1975 JUL 7 DATE ENTERED

2-6


SEE INSTRUCTIONS IN HOW TO COMPLETE NATIONAL REGISTER FORMS TYPE ALL ENTRIES -- ENCLOSE WITH PHOTOGRAPH

1	NAME			
	AND/OR COMMON Yorba-Slæughter Adobe			
2	CITY, TOWN Chino	COUNTY San Bernardino	state California	
3	PHOTO REFERENCE PHOTO CREDIT John Dokken NEGATIVE FILED AT San Bernardino County Regional Parks	DATE OF PHOTO 5 Department	March 18, 1975	
4	IDENTIFICATION DESCRIBE VIEW, DIRECTION, ETC. IF DISTRICT, GIVE BUILDING NAME & STREET Interior shot of dining room PROPERTY	OF THE NATIO	PHOTO NO 3	



UNITED STATES DEPARTMENT OF THE INTERIOR NATIONAL PARK SERVICE

NATIONAL REGISTER OF HISTORIC PLACES PROPERTY PHOTOGRAPH FORM



SEE INSTRUCTIONS IN HOW TO COMPLETE NATIONAL REC TYPE ALL ENTRIES ENCLOSE WITH PHOTO	GISTER FORMS OGRAPH
1 NAME HISTORIC	
AND/OR COMMON Yorba-Slaughter Adobe	
2 LOCATION CITY, TOWN Chino X VICINITY OF COUNTY San Bernardino	state California
3 PHOTO REFERENCE PHOTO CREDIT John Dokken NEGATIVE FILED AT San Bernardino County Regional Parks Department	
4 IDENTIFICATION DESCRIBE VIEW, DIRECTION, ETC. IF DISTRICT, GIVE BUILDING NAME & STREET	рното по 5
Interior shot of bedroom $\overrightarrow{PROPERTY}$ of \overrightarrow{F}	INTIONAL SIGISTER



UNITED STATES DEPARTMENT OF THE INTERIOR NATIONAL PARK SERVICE

NATIONAL REGISTER OF HISTORIC PLACES PROPERTY PHOTOGRAPH FORM

FOR NPS US	E ONLY			
RECEIVED J	UN 1 6	1975		
DATE ENTEF	<u>)</u> ال	IL 7	1975	

SEE INSTRUCTIONS IN HOW TO COMPLETE NATIONAL REGISTER FORMS TYPE ALL ENTRIES -- IENCLOSE WITH PHOTOGRAPH

1	NAME	· · · · ·	:		
	HISTORIC				
	AND/OR COMMON	Yorba-Slaughte	er Adobe	· · ·	
2	LOCATION CITY, TOWN Ch:	N ino		San Bernardino	California
3	PHOTO CREDIT PHOTO CREDIT NEGATIVE FILED AT	John Dekken	County Regiona	DATE OF PHOT 1 Parks Department	o March 18, 1975
4		CATION ECTION, ETC. IF DISTRICT, of shot of kitche		STREET	PHOTO NO 4 NAL REGISTER