

FORM 10-301 A (6/72)

UNITED STATES DEPARTMENT OF THE INTERIOR NATIONAL PARK SERVICE

NATIONAL REGISTER OF HISTORIC PLACES PROPERTY PHOTOGRAPH FORM


(Type all entries - attach to or enclose with photograph)

1. NAME		
COMMON	AND/OR HISTORIC	NUMERIC CODE (Assigned by NPS)
Bascom Hill Historic	C-11 W/11	1074
District	College Hill	SEP 12 1974
2. LOCATION	1001100	
STATE	COUNTY	TOWN
Wisconsin	Dane RECEIVED	Madison
STREET AND NUMBER	1 1 1 1 1 1 1 1 1 1 1 1 1 1 1 1 1 1 1 1	
University of Wisconsin	campus JUN 8 6 1974	20
	NATIONA	
3. PHOTO REFERENCE	REGIS	
PHOTO CREDIT	DATE	NEGATIVE FILED AT
Jeffrey M. Dean	May, 1974	State Historical Society of Wisconsin
4. IDENTIFICATION		


DESCRIBE VIEW, DIRECTION, ETC.

AERIAL VIEW: Looking east from a point west of Bascom Hall toward the State Capitol from an altitude of 2,000 MSL. Bascom Hall is below center with Bascom Hill stretching to the east above it ending at State Street, which runs vertically to the Capitol. The State Historical Society is in the exact center of the picture, and the Carillon Tower is seen below and to the left of Bascom Hall.


#1813



itle: 9	Basc	on Hill	Sie	Evri.	Due
		County		•	
		Holl		wid	
fr	m	NE			



Wisconsin: Bascom Hill Historic District -- STATE HISTORICAL SOCIETY (Humanities Building in the background)



FORM 10-301 A

UNITED STATES DEPARTMENT OF THE INTERIOR NATIONAL PARK SERVICE

NATIONAL REGISTER OF HISTORIC PLACES PROPERTY PHOTOGRAPH FORM

(Type all entries - attach to or en close with photograph)

1. NAME		(Academy NRC)
COMMON	AND/OR HISTORIC	NUMERIC CODE (Assigned by NPS)
Bascom Hill Historic		Se
District	College Hill	١ ١ ١ ٢ ٢ ٢ ٢ ٢ ٢ ٢ ٢ ٢ ٢ ٢ ٢ ٢ ٢ ٢ ٢ ٢
2. LOCATION	(15)	Town
STATE	COUNTY	1 47 175
Wisconsin	Dane RECE	Madison
STREET AND NUMBER	Rin	NATA (
University of Wisconsin	campus NATIO	5 1974
3. PHOTO REFERENCE	REGIS	TO NEGATIVE FILED AT
PHOTO CREDIT	DATE	
Jeffrey M. Dean	May, 1974	State Historical Society

4. IDENTIFICATION

DESCRIBE VIEW, DIRECTION, ETC.

Bascom Hill from the east-southeast with Bascom Hall, left, North Hall, center, and the Education Building, right.

#4 4 /3



nps n	umber 9/12/74
Title	· Bascom Hell Hestorie Destre
	Dane Country, Wrecover
Loc.	Dumanities Blog , L , & luchyem
	Art Center R, viewed from:
	E-SE



FORM 10-301 A (6/72)

'UNITED STATES DEPARTMENT OF THE INTERIOR NATIONAL PARK SERVICE

NATIONAL REGISTER OF HISTORIC PLACES PROPERTY PHOTOGRAPH FORM

(Type all entries - attach to or en close with photograph)

(1)	pe all ellites - attach to or on	orodo with photograph.
1. NAME		
COMMON	AND/OR HISTORIC	NUMERIC CODE (Assigned by NPS)
Bascom Hill Historic District College Hill		SEP 1 2 1974
2. LOCATION		SEP IN
STATE	COUNTY	TOWN
Wisconsin	Dane	Madison
STREET AND NUMBER		
University of Wisconsin of 3. Photo Reference		
Jeffrey M. Dean	May, 1974	State Historical Societ
4. IDENTIFICATION		15110
DESCRIBE VIEW, DIRECTION, ETC.		
Carillon Tower viewed for	rom the southeast.	RECEIVED
t 6 413		NATIONAL (6)
PROPERTY O	F THE NATIONAL	REGISTER



Wisconsin: Bascom Hill Historic District -- UNIVERSITY ARMORY AND GYMNASIUM

FORM 10-301 A

UNITED STATES DEPARTMENT OF THE INTERIOR NATIONAL PARK SERVICE

NATIONAL REGISTER OF HISTORIC PLACES PROPERTY PHOTOGRAPH FORM

(Type all entries - attach to or enclose with photograph)

1. NAME			
COMMON	AND/OR HI	TORIC	NUMERIC CODE (Assigned by NPS)
Bascom Hill Historic	Colle	ge Hill	SEP 1 2 1974
District	00220		
2. LOCATION		(1511/6)	
STATE	COUNTY	100	TOWN
Wisconsin	Dane	RECEIVED	Madison
STREET AND NUMBER		imal	
University of Wisconsin	campus	JUN 2 6 1974	
		NATIONAL S	
3. PHOTO REFERENCE		REGISTE /	
PHOTO CREDIT	DATE	20.01	NEGATIVE FILED AT
Jeffrey M. Dean	June,	1974	State Historical Society of Wisconsin - Madison

4. IDENTIFICATION

DESCRIBE VIEW, DIRECTION, ETC.

University Armory and Gymnasium viewed from the south looking at the south facade.

#70413



UNITED STATES DEPARTMENT OF THE INTERIOR NATIONAL PARK SERVICE

NATIONAL REGISTER OF HISTORIC PLACES PROPERTY PHOTOGRAPH FORM

(Type all entries - attach to or enclose with photograph)

Bascom Hill Historic District College Hill SEP 1 2 1974 COUNTY Wisconsin STREET AND NUMBER University of Wisconsin campus JUN 2 6 1974 PHOTO CREDIT DATE PHOTO CREDIT DATE DATE NUMERIC CODE (Assigned by NPS) NUMERIC CODE (Assigned by NPS) NUMERIC CODE (Assigned by NPS) NOMERIC CODE (Assigned by NPS) NUMERIC CODE (Assigned by NPS) NOMERIC CODE (Assigned by NPS) NOMERIC CODE (Assigned by NPS) SEP 1 2 1974 NAME OF TOWN NEGATIVE FILED AT	1. NAME			
2. LOCATION STATE Wisconsin Dane COUNTY Dane COUNTY Dane Town Madison Madison Madison 3. PHOTO REFERENCE PHOTO CREDIT Jeffrey M. Dean DATE May, 1974 May, 1974 State Historical Society of Wisconsin, Madison	Bascom Hill Historic	AND/OR HIS	STORIC	NUMERIC CODE (Assigned by NPS)
COUNTY Wisconsin STREET AND NUMBER University of Wisconsin campus 3. PHOTO REFERENCE PHOTO CREDIT Jeffrey M. Dean Date May, 1974 May, 1974 State Historical Society of Wisconsin, Madison	District	Coll	ege Hill	SED 1 9 1074
Wisconsin Dane University of Wisconsin campus 3. PHOTO REFERENCE PHOTO CREDIT Jeffrey M. Dean Date May, 1974 May, 1974 Town Madison Madison Madison	2. LOCATION			JLF 12 13/4
University of Wisconsin campus 3. PHOTO REFERENCE PHOTO CREDIT Jeffrey M. Dean Date May, 1974 May, 1974 May, 1974 State Historical Society of Wisconsin, Madison	Wisconsin Wisconsin		ALLEITION	
3. PHOTO REFERENCE PHOTO CREDIT Jeffrey M. Dean May, 1974 May, 1974 State Historical Society of Wisconsin, Madison	STREET AND NUMBER		Pro	al .
Jeffrey M. Dean Date May, 1974 REGIS Negative filed at State Historical Society of Wisconsin, Madison	University of Wisconsin	campus	MECEIVED	
May, 1974 State Historical Society of Wisconsin, Madison	3. PHOTO REFERENCE		JUN 2 6 1974	20
	Jeffrey M. Dean		1974 REGIST	State Historical Society
	4 IDENTIFICATION			of Wisconsin, Madison

DESCRIBE VIEW, DIRECTION, ETC.

AERIAL VIEW: Looking south from an altitude of 2,000 MSL over Lake Mendota. The University Armory and Gymnasium is in the extreme lower left-hand corner; Bascom Hall is on the extreme right side just above center; and Bascom Hill itself runs to the left from Bascom Hall with Science hall just below the center of the picture.

8 04 13



FORM 10-301 A (6/72)

UNITED STATES DEPARTMENT OF THE INTERIOR NATIONAL PARK SERVICE

NATIONAL REGISTER OF HISTORIC PLACES PROPERTY PHOTOGRAPH FORM

(Type all entries - attach to or enclose with photograph)

[4ND/05 1445		
		NUMERIC CODE (Assigned by NPS) SEP 1 2 1974
Dane	RECEIVED	Madison
	JUN 2 6 1974	do
campus	NATIONAL	F
	REGIS	V
Jur Jur	ne, 1974	State Historical Society of Wisconsin
	County Dane Campus	Campus Campus

DESCRIBE VIEW, DIRECTION, ETC.

East facade of the $^{\rm M}$ ining Engineering and Heating Station (Radio Hall) as viewed from the north-northeast.

#9413



Wisconsin: Bascom Hill Historic District -- SOUTH HALL (North Hall in background)

FORM 10-301 A (6/72) UNITED STATES DEPARTMENT OF THE INTERIOR NATIONAL PARK SERVICE

NATIONAL REGISTER OF HISTORIC PLACES


PROPERTY PHOTOGRAPH FORM

(Type all entries - attach to or enclose with photograph)

1. NAME		
Bascom Hill Historic District	College Hill	NUMERIC CODE (Assigned by NPS) SEP 1 2 1974
2. LOCATION	CAS	1974
STATE Wisconsin	Dane	Town Madison
STREET AND NUMBER	RECEIVEL	
University of Wisconsin	Campus JUN 2 6 1974	
3. PHOTO REFERENCE	NATIONA'	3
Jeffrey M. Dean	May, 1974 REGIST	State Historical Society
4. IDENTIFICATION		
DESCRIBE VIEW, DIRECTION, ETC.		

South Hall, with North Hall in the background, viewed from the southeast.

#10 413



Wisconsin: Barcom Hill Historic District -- ASSEMBLY HALL AND LIBRARY BUILDING (MUSIC HALL)

FORM 10-301 A (6/72)

UNITED STATES DEPARTMENT OF THE INTERIOR NATIONAL PARK SERVICE

NATIONAL REGISTER OF HISTORIC PLACES PROPERTY PHOTOGRAPH FORM

(Type all entries - attach to or en close with photograph)

1. NAME		
Bascom Hill Historic District	College Hill	NUMERIC CODE (Assigned by NPS)
	1517	1
2. LOCATION	A A A	2 1974
STATE Wisconsin	Dane	Town Madison
STREET AND NUMBER	JUN 2 6 1974	20
University of Wisconsi	n campus NATION	\exists
3. PHOTO REFERENCE	REGIS	, is/
PHOTO CREDIT	DATE CATALOGICA	NEGATIVE FILED AT
Jeffrey M. Dean	May, 1974	State Historical Society
4. IDENTIFICATION		

DESCRIBE VIEW, DIRECTION, ETC.

Assembly Hall and Library Building [Music Hall] viewed from the southeast.

#11 of 13 PROPERTY OF THE NATIONAL REGISTER

PROP

GPO 932-009



Wisconsin: Bascom Hill Historic District -- NORTH HALL

FORM 10-301 A (6/72)

UNITED STATES DEPARTMENT OF THE INTERIOR

NATIONAL REGISTER OF HISTORIC PLACES


PROPERTY PHOTOGRAPH FORM

(Type all entries - attach to or enclose with photograph)

1. NAME COMMON Bascom Hill Historic District	College Hill	NUMERIC CODE (Assigned by NPS) SEP 1 2 1974
2. LOCATION	COUNTY (5116/)	TOWN
STATE Wisconsin	Dane	Madison
street and number University of Wisconsin	RECEIVED JUN 2 6 1974	8
3. PHOTO REFERENCE	NATIONA -	O CATIVE ELLED AT
PHOTO CREDIT Jeffrey M. Dean	May, 1974 REGIST	State Historical Society
4 IDENTIFICATION		

North Hall (National Historic Landmark) viewed from the southeast.

#12 413



Wisconsin: Bascom Hill Historic District -- SCIENCE HALL

FORM 10-301 A (6/72)

UNITED STATES DEPARTMENT OF THE INTERIOR
NATIONAL PARK SERVICE

NATIONAL REGISTER OF HISTORIC PLACES PROPERTY PHOTOGRAPH FORM

(Type all entries - attach to or enclose with photograph)

1. NAME		
Bascom Hill Historic District	AND/OR HISTORIC College Hill	NUMERIC CODE (Acetigned by NPS) SEP 1 2 1974
2. LOCATION		
Viscensin	Dane	Town Madison
University of Wisconsin	campus	
3. PHOTO REFERENCE		
PHOTO CREDIT	DATE	NEGATIVE FILED AT
Jeffrey M. Dean	May, 1974	State Historical Society
4. IDENTIFICATION		
DESCRIBE VIEW, DIRECTION, ETC.		(1)01/16
Science Hall viewed from	the east.	

13 4 13

PROPERTY OF THE NATIONAL

