

STATE UNITED STATES DEPARTMENT OF THE INTERIOR Georgia NATIONAL PARK SERVICE COUNTY NATIONAL REGISTER OF HISTORIC PLACES #18 Baldwin PROPERTY PHOTOGRAPH FORM FOR NPS USE ONLY ENTRY NUMBER DATE (Type all entries - attach to or enclose with photograph) NAME Milledgeville Historic District COMMON: AND/OR HISTORIC: 2. LOCATION STREET AND NUMBER: Bounded by Irwin, Thomas, Warren Streets, and Fishing Creek CITY OR TOWN: Milledgeville COUNTY: STATE: CODE CODE 13 Georgia Baldwin 009 3. PHOTO REFERENCE Paul Muldawer PHOTO CREDIT: DATE OF PHOTO: April 1972 NEGATIVE FILED AT: Muldawer and Patterson 900 Peachtree St., N.E., Atlanta, Ga. IDENTIFICATION DESCRIBE VIEW, DIRECTION, ETC. Old Opera House East Hancock, looking southwest GPO 921-737

S Z

U

2

S

ш

ш



	UNITE	D STATES DEPARTMENT OF THE NATIONAL PARK SERVICE	INTERIO	R	STATE	Georgia	
#19	NATION	AL REGISTER OF HISTOR	RICPLA	ACES	COUNTY	Baldwin	
	PROPERTY PHOTOGRAPH FORM				FOR NPS USE ON	LY	
	(Type all er	ntries - attach to or enclose w	vith phot	ograph)		2 8 1972	DATE
1. NAME							
соммог	N:	Milledgeville Histor:	ic Dist	trict			
AND/OF	R HISTORIC:						
2. LOCATI	ION						
STREET	T AND NUMBER:						
		Bounded by Irwin, The	omas, V	Warren S	Streets,	and Fishing	J Creek
CITY OF	R TOWN:						
		Milledgeville					
STATE:			CODE	COUNTY:		***************************************	COD
		Georgia	13		Baldwin		009
3. PHOTO	REFERENCE					225	
РНОТО	CREDIT:	Paul Muldawer				(131	116/7
DATE	ог рното:	April 1972				N <sub>5</sub>	
NEGAT	IVE FILED AT:	Muldawer and Patterso	on			SC	2
		900 Peachtree St., N	.E., At	tlanta,	Ga.	(CO) (CO)	3 7
4 IDENTI	FICATION	***************************************				85	
DESCR	RIBE VIEW, DIF	RECTION, ETC.				101 72	=4
						13 P	19:
		Corner of South Wilk	inson a	and West	Green		12
		Looking east			0200	The second	-10-11/19
		Looming case				(6)	111
1						-	The same of the sa



#### FORM 10-301 A (6/72)

### UNITED STATES DEPARTMENT OF THE INTERIOR NATIONAL PARK SERVICE

### NATIONAL REGISTER OF HISTORIC PLACES

PROPERTY PHOTOGRAPH FORM

(Type all entries - attach to or enclose with photograph)

(1 ype at	i entries - attach to of enclose with phe	otograph)
1. NAME		
Milledgeville Historic District	AND/OR HISTORIC	NUMERIC CODE (Assigned by NPS)
2. LOCATION		
state Georgia	Baldwin	Milledgeville
Bounded by Irwin, Thomas	and Warren Streets, and Fishi	ng Creek
3. PHOTO REFERENCE		
PHOTO CREDIT Paul Muldawer	copy made April 1973 of April 1972 photo	Ga. Historical Commission
4. IDENTIFICATION	I	
DESCRIBE VIEW, DIRECTION, ETC.	_	

Newell House, South Clark, looking northwest



NAME

### UNITED STATES DEPARTMENT OF THE INTERIOR NATIONAL PARK SERVICE

### NATIONAL REGISTER OF HISTORIC PLACES

#### PROPERTY PHOTOGRAPH FORM

(Type all entries - attach to or enclose with photograph)

1. IAML		
соммон	AND/OR HISTORIC	NUMERIC CODE (Assigned by NPS)
Milledgeville Histo	oric District	
2. LOCATION		
Georgia Georgia	COUNTY Baldwin	Milledgeville
STREET AND NUMBER  Bounded by Irwin,	Thomas and Warren Streets and F	ishing Creek
3. PHOTO REFERENCE		
PHOTO CREDIT	DATE April 1972, cop	NEGATIVE FILED AT
Paul Muldawer	made April 1973	Ga. Historical Commission
4 IDENTIFICATION		

Interior, mantel, Masonic Hall

DESCRIBE VIEW, DIRECTION, ETC.



### UNITED STATES DEPARTMENT OF THE INTERIOR NATIONAL PARK SERVICE

## NATIONAL REGISTER OF HISTORIC PLACES PROPERTY PHOTOGRAPH FORM

(Type all entries - attach to or enclose with photograph)

1. NAME		
COMMON	AND/OR HISTORIC	NUMERIC CODE (Assigned by NPS)
Milledgeville Histor	ic District	
2. LOCATION		
STATE Georgia	Baldwin	Milledgeville
	omas and Warren Streets and Fishi	ng Creek
3. PHOTO REFERENCE		
PHOTO CREDIT	April 1972, copy mad	de NEGATIVE FILED AT
Paul Muldawer	April 1973	Ga. Historical Commission
4. IDENTIFICATION		
DESCRIBE VIEW DIRECTION ETC		

McCombs-Holloman House, South Wilkinson St., looking east



	UNITED STATES DEPARTMENT OF THE INTERIOR NATIONAL PARK SERVICE	Georgia				
	NATIONAL REGISTER OF HISTORIC PLACES	Baldwin				
	PROPERTY PHOTOGRAPH FORM	FOR NPS USE ONLY				
S	(Type all entries - attach to or enclose with photograph)	ENTRY NUMBER DATE				
Z	1. NAME					
0	COMMON: Milledgeville Historic District					
_	AND/OR HISTORIC:					
<b>—</b>	2. LOCATION					
U :	STREET AND NUMBER:	1 = 1 1				
$\supset$	Bounded by Irwin, Thomas and Warren Streets and Fishing Creek					
œ	CITY OR TOWN:					
<b>—</b>		Milledgeville				
•	STATE: CODE COUNTY	Baldwin CODE 009				
S	Georgia 13   3. PHOTO REFERENCE	Baldwin				
Z	PHOTO CREDIT: Paul Muldawer					
4.00	DATE OF PHOTO: April 1972, copy made 1973					
ш	NEGATIVE FILED AT:					
ш	Ga. Historical Commission					
S	IDENTIFICATION					
•	DESCRIBE VIEW, DIRECTION, ETC.					
•						
	Dubignon-Brown House, Columbia and Hanco	ck Sts., looking west				



(6/72)

#### UNITED STATES DEPARTMENT OF THE INTERIOR NATIONAL PARK SERVICE

#### NATIONAL REGISTER OF HISTORIC PLACES PROPERTY PHOTOGRAPH FORM

(Type all entries - attach to or enclose with photograph)

1. NAME		
COMMON	AND/OR HISTORIC	NUMERIC CODE (Assigned by NPS)
Milledgeville Historic Dis	trict	
2. LOCATION		
STATE Georgia	Baldwin	Milledgeville
Bounded by Irwin, Thomas a	nd Warren Streets, and Fish	ing Creek
3. PHOTO REFERENCE		·
PHOTO CREDIT	April 1972, copy	NEGATIVE FILED AT
Paul Muldawer	made April 1973	Ga. Historical Commission
4. IDENTIFICATION		
DESCRIBE VIEW, DIRECTION, ETC.		

Atkinson Hall, Georgia College, Penitentiary Square



### UNITED STATES DEPARTMENT OF THE INTERIOR NATIONAL PARK SERVICE

### NATIONAL REGISTER OF HISTORIC PLACES

PROPERTY PHOTOGRAPH FORM

(Type all entries - attach to or enclose with photograph)

1. NAME		
COMMON	AND/OR HISTORIC	NUMERIC CODE (Assigned by NPS)
Milledgeville Histor	ic District	
2. LOCATION		
STATE Georgia	Baldwin	TOWN Milledgeville
Bounded by Irwin, Th	omas and Warren Streets, and	d Fishing Creek
3. PHOTO REFERENCE		
PHOTO CREDIT	April 1972, co	opy made
Paul Muldawer	April 1973	Ga. Historical Commission
4. IDENTIFICATION		
DESCRIBE VIEW DIRECTION ETC		

Tomlinson Fort House, West Greene St., looking north



#### UNLIED STATES DEPARTMENT OF THE INTERIOR FORM 10:301 A NATIONAL PARK SERVICE

NATIONAL REGISTER OF HISTORIC PLACES

	PROPERTY PHOTOGRAPH	FORM	
	(Type all entries - attach to or enclose with photograph)		
1. NAME			
COMMON	AND/OR HISTORIC	NUMERIC CODE (Assigned by NPS)	

Milledgeville Historic District

2. LOCATION

Baldwin

TOWN

Milledgeville

STATE

COUNTY

Georgia

STREET AND NUMBER

Bounded by Irwin, Thomas and Warren Steets, and Fishing Creek

3. PHOTO REFERENCE PHOTO CREDIT DATE

Paul Muldawer

April 1972, copy made April 1973

NEGATIVE FILED AT

Ga. Historical Commission

4. IDENTIFICATION DESCRIBE VIEW, DIRECTION, ETC.

(6.72)

Gordon-Cline-O'Connor House, East Greene St., looking north



(6/72)

#### UNITED STATES DEPARTMENT OF THE INTERIOR NATIONAL PARK SERVICE

### NATIONAL REGISTER OF HISTORIC PLACES

PROPERTY PHOTOGRAPH FORM

(Type all entries - attach to or enclose with photograph)

	AND/OR HISTORIC	NUMERIC CODE (Assigned by NPS)
Milledgeville Historic District		
2. LOCATION		
STATE	COUNTY	TOWN
Georgia	Baldwin	Milledgeville
	as and Warren Streets, and Fis	ning creek
3. PHOTO REFERENCE	and warren barcees, and ras	ming Creek
	DATE	NEGATIVE FILED AT
3. PHOTO REFERENCE	DATE	NEGATIVE FILED AT
3. PHOTO REFERENCE		NEGATIVE FILED AT

Old Governor's Mansion, South Clark Street, looking east



#### UNITED STATES DEPARTMENT OF THE INTERIOR NATIONAL PARK SERVICE

### NATIONAL REGISTER OF HISTORIC PLACES

### PROPERTY PHOTOGRAPH FORM

(Type all entries - attach to or enclose with photograph)

COMMON	AND/OR HISTORIC	NUMERIC CODE (Assigned by NPS)
Milledgeville Historic District	·	* .
2. LOCATION		
STATE Georgia	Baldwin	Milledgeville
STREET AND NUMBER		

PHOTO REFERENCE PHOTO CREDIT DATE NEGATIVE FILED AT copy made April 1973 of April 1973 photo Paul Muldawer Ga. Historical Commission

4. IDENTIFICATION DESCRIBE VIEW, DIRECTION, ETC.

> Old State Capitol Gates, Capitol in Background North Jefferson Street, looking south



#### UNITED STATES DEPARTMENT OF THE INTERIOR NATIONAL PARK SERVICE FORM 10-301 A NATIONAL REGISTER OF HISTORIC PLACES

(6/72)

Paul Muldawer

DESCRIBE VIEW, DIRECTION, ETC.

4. IDENTIFICATION

### PROPERTY PHOTOGRAPH FORM

(Type all entries - attach to or enclose with photograph)

COMMON	AND/OR HISTORIC	NUMERIC CODE (Assigned by NPS)
Milledgeville Historic District	<i>f</i> *	
2. LOCATION		
STATE	COUNTY	TOWN
Georgia	Baldwin	Milledgeville
STREET AND NUMBER	Y= ,	
Bounded by Irwin, Thomas	and Warren Streets and Fish	ing Creek
3. PHOTO REFERENCE		
PHOTO CREDIT	DATE	NEGATIVE FILED AT
	copy made April 197	73

of April 1972 photo

Ga. Historical Commission

The Cedars, South Columbia St., looking northeast



## UNITED STATES DEPARTMENT OF THE INTERIOR NATIONAL PARK SERVICE NATIONAL REGISTER OF HISTORIC PLACES

### PROPERTY PHOTOGRAPH FORM

(Type all entries - attach to or enclose with photograph)

COMMON	AND/OR HISTORIC	NUMERIC CODE (Assigned by NPS)
Milledgeville Historic		
District	1	
2. LOCATION		
STATE	COUNTY	TOWN
Georgia	Baldwin	Milledgeville
STREET AND NUMBER		
a a		and the second of the second o
Bounded by Irwin, Thomas	and Warren Streets, and Fish	hing Creek
3. PHOTO REFERENCE		

copy made April 1973

of April 1972 photo

NEGATIVE FILED AT

Ga. Historical Commission

	_	
4. IDENTIFICATION		
DESCRIBE VIEW DIRECTION: ETC		

FORM 10-301 A

PHOTO CREDIT

Paul Muldawer

1. NAME

Williams-Orme-Crawford House, South Liberty St., looking west

DATE



FORM 10-301 (6/72)

# UNITED STATES DEPARTMENT OF THE INTERIOR NATIONAL PARK SERVICE NATIONAL REGISTER OF HISTORIC PLACES

### PROPERTY PHOTOGRAPH FORM

(Type all entries - attach to or enclose with photograph)

COMMON	AND/OR HISTORIC	NUMERIC CODE (Assigned by NPS)			
Milledgeville Historic District					
2. LOCATION					
STATE Georgia	COUNTY Baldwin	Milledgeville			
Bounded by Irwin, Thoma  3. PHOTO REFERENCE	as and Warren Streets, and Fish	ning Creek			
PHOTO CREDIT  Paul Muldawer	copy made April 1973 of April 1972 photo	Ga. Historical Commission			
4. IDENTIFICATION					
DESCRIBE VIEW, DIRECTION, ETC.					

Corner West Green and South Clark, looking west



(6/72)

### UNITED STATES DEPARTMENT OF THE INTERIOR NATIONAL PARK SERVICE

#### NATIONAL REGISTER OF HISTORIC PLACES PROPERTY PHOTOGRAPH FORM

(Type	all entries -	attach to or enclos	se with pho	otograph)	
1. NAME					
Milledgeville Historic District	AND/OR H	ISTORIC		NUMERIC CODE (Ass	igned by NPS)
2. LOCATION					
STATE Georgia	COUNTY	Baldwin		Town Milledg	eville
Bounded by Irwin, Thomas 3. PHOTO REFERENCE	s and War	ren Streets, ar	nd Fishi	ng Creek	
PHOTO CREDIT	DATE.	copy made Apri	1 1973	NEGATIVE FILED AT	
Paul Muldawer		of April 1972	photo	Ga. Historic	al Commission
4. IDENTIFICATION	<del> </del>	•	1	<u></u>	
DESCRIBE VIEW, DIRECTION, ETC.					

Masonic Hall, East Hancock St., looking northeast



### UNITED STATES DEPARTMENT OF THE INTERIOR NATIONAL PARK SERVICE

#### NATIONAL REGISTER OF HISTORIC PLACES

### PROPERTY PHOTOGRAPH FORM

(Type all entries - attach to or enclose with photograph)

COMMON	AND/OR HISTORIC	NUMERIC CODE (Assigned by NPS)
Milledgeville Histori	ic	
District		
2. LOCATION		
STATE	COUNTY	TOWN
Georgia	Baldwin	Milledgeville
STREET AND NUMBER		
	mas and Warren Streets, and Fish	ning Creek
Bounded by Irwin, Thor	mas and Warren Streets, and Fish	ning Creek
Bounded by Irwin, Thor	mas and Warren Streets, and Fish	ning Creek
Bounded by Irwin, Thom 3. PHOTO REFERENCE PHOTO CREDIT		NEGATIVE FILED AT
Bounded by Irwin, Thor	DATE	NEGATIVE FILED AT
Bounded by Irwin, Thom 3. PHOTO REFERENCE PHOTO CREDIT	Copy made April 1973	NEGATIVE FILED AT

Ferguson House, West Washington St., looking southwest



Paul Muldawer

(6/72)

#### UNITED STATES DEPARTMENT OF THE INTERIOR NATIONAL PARK SERVICE NATIONAL REGISTER OF HISTORIC PLACES

PROPERTY PHOTOGRAPH FORM

(Type all entries - attach to or enclose with photograph)

. NAME	•		,			
COMMON .	Milledgeville District	Historic	AND/OR HISTORIC	j	NUMERIC CODE	(Assigned by NPS)
	~					

2. LOCATION		
Georgia	COUNTY Baldwin	Milledgeville
STREET AND NUMBER		

									i		 
STRE	ET AND NUMB	ER									
	mi 7 . 7 . 1		<b>+</b>	m1		Y.7	0.1		77.2 - 1.2	0-4-1-	
	Bounded :	Va	irwin,	Thomas	and	warren	Streets	ana	risning	creek	

	Bounded	рÀ	Irwin,	Thomas	and	Warren	Streets	and	Fishin	g Creek	
3.	PHOTO REFER	ENC									
P	HOTO CREDIT				DAT		ov made i	April	1973	NEGATIVE FILED AT	

of April 1972 photo


Ga. Historical Commission

4. IDENTIFICATION				- 7
DESCRIBE VIEW, DIRECTION, ET	rc		1.1	-
				•

Paine-Jones House, South Liberty, looking southwest



STATE UNITED STATES DEPARTMENT OF THE INTERIOR NATIONAL PARK SERVICE Georgia COUNTY NATIONAL REGISTER OF HISTORIC PLACES #1 Baldwin PROPERTY PHOTOGRAPH FORM FOR NPS USE ONLY ENTRY NUMBER DATE (Type all entries - attach to or enclose with photograph) S JUN 2 8 1972 Z 1. NAME 0 COMMON: Milldegeville Historic District AND/OR HISTORIC: 2. LOCATION STREET AND NUMBER: C Bounded by Irwin, Thomas, Warren Streets, Fishing Creek  $\supset$ CITY OR TOWN:  $\alpha$ Milledgeville **-**STATE: COUNTY: CODE CODE Georgia 13 Baldwin 009 S 3. PHOTO REFERENCE Z Paul Muldawer PHOTO CREDIT: April 1972 DAME OF PHOTO: EGATIVE FILED AT: Muldawer and Patterson 900 Peachtree St., N.E., Atlanta, Ga. **IDENTIFICATION** DESCRIBE VIEW, DIRECTION, ETC. NAIL REGIS Old State Capitol Gates, Capitol in background North Jefferson Street looking south



NATIONAL PARK SERVICE Georgia COUNTY #2 NATIONAL REGISTER OF HISTORIC PLACES Baldwin PROPERTY PHOTOGRAPH FORM FOR NPS USE ONLY ENTRY NUMBER DATE (Type all entries - attach to or enclose with photograph) S IIIN 28 1972 Z 1. NAME 0 Milledgeville Historic District COMMON: AND/OR HISTORIC: 2. LOCATION STREET AND NUMBER: O Bounded by Irwin, Thomas, Warren Streets, and Fishing Creek  $\supset$ CITY OR TOWN: 2 Milledgeville **-**. COUNTY: STATE: CODE CODE S 13 Georgia Baldwin 009 3. PHOTO REFERENCE Z PHOTO CREDIT: Paul Muldawer April 1972 DATE OF PHOTO: NEGATIVE FILED AT:Muldawer and Patterson ш 900 Peachtree St., N.E, Atlanta, Ga. ш 4. IDENTIFICATION DESCRIBE VIEW, DIRECTION, ETC. Old Governor's Mansion 120 South Clark Street, looking east

UNITED STATES DEPARTMENT OF THE INTERIOR

STATE




STATE UNITED STATES DEPARTMENT OF THE INTERIOR NATIONAL PARK SERVICE Georgia COUNTY NATIONAL REGISTER OF HISTORIC PLACES Baldwin #3 PROPERTY PHOTOGRAPH FORM FOR NPS USE ONLY ENTRY NUMBER DATE (Type all entries - attach to or enclose with photograph) S HIN 2 8 1972 Z 1. NAME 0 Milledgeville Historic District COMMON: AND/OR HISTORIC: LOCATION STREET AND NUMBER: U Bounded by Irwin, Thomas, Warren Streets, and Fishing Creek CITY OR TOWN: 2 Milledgeville COUNTY: STATE: CODE CODE S Georgia 13 Baldwin 2009 PHOTO REFERENCE Z Paul Muldawer PHOTO CREDIT: April 1972 DATE OF PHOTO: ш NEGATIVE FILED AT: Muldawer and Patterson 900 Peachtree St., NE, Atlanta, Ga. ш 4. IDENTIFICATION DESCRIBE VIEW, DIRECTION, ETC. Masonic Hall East Hancock St., looking NW



## LINITED STATES DEPARTMENT OF THE INTERIOR NATIONAL PARK SERVICE Georgia COUNTY #4 NATIONAL REGISTER OF HISTORIC PLACES Baldwin PROPERTY PHOTOGRAPH FORM FOR NPS USE ONLY ENTRY NUMBER DATE (Type all entries - attach to or enclose with photograph) 10 Z NAME 0 Milledgeville Historic District COMMON AND/OR HISTORIC: LOCATION STREET AND NUMBER O Bounded by Irwin, Thomas, Warren Streets, and Fishing Creek $\supset$ CITY OR TOWN. 2 Milledgeville -STATE COUNTY: CODE CODE Georgia S 13 Baldwin 009 PHOTO REFERENCE Z PHOTO CREDIT: Paul Muldawer April 1972 DATE OF PHOTO: REGATIVE FILED AT: Muldawer and Patterson 900 Peachtree St. N.E. Atlanta Ga. **IDENTIFICATION** DESCRIBE VIEW, DIRECTION, ETC. Masonic Hall, South Facade Detail East Hancock Street, looking north GPO 921-737

STATE



	UNITE	D STATES DEPARTMENT OF THE NATIONAL PARK SERVICE	INTERIO	OR .	STATE	ria	
#5	NATIONA	L REGISTER OF HISTOR	NC PI	ACES	COUNTY	,	
#3	NATIONA	L REGISTER OF HISTOR	CIC PL	ACES	Baldw	in/	
	PROP	ERTY PHOTOGRAPH FO	RM		FOR N	PS USE ONLY	
	(Type all en	tries - attach to or enclose v	vith pho	tograph)	JUN 28		DATE
1.	NAME					IUIL	
	COMMON:	Milledgeville Histor	ic Dis	trict			
	AND/OR HISTORIC:						
2.	LOCATION						
	CITY OR TOWN:	Bounded by Irwin, Th	omas,	Warren S	Streets, and	Fishing	Creek
		Milledgeville					
	STATE:		CODE	COUNTY:			CODE
		Georgia	13	] E	Baldwin		009
3.	PHOTO REFERENCE						
	PHOTO CREDIT:	Paul Muldawer					
1	DATE OF PHOTO:	April 1972					
1	NEGATIVE FILED AT:	Muldawer and Patters	on				
F03	N XIII	900 Peachtree St., N	i.E., I	Atlanta,	Ga.		***************************************
4/	/DENTIFICATION						
7 10 <sub>N</sub> , STE	DESCRIBE VIEW, DIR	Masonic Hall, East H					



STATE UNITED STATES DEPARTMENT OF THE INTERIOR NATIONAL PARK SERVICE Georgia COUNTY #6 NATIONAL REGISTER OF HISTORIC PLACES Baldwin PROPERTY PHOTOGRAPH FORM FOR NPS USE ONLY **ENTRY NUMBER** DATE (Type all entries - attach to or enclose with photograph) S JUN 28 1972 Z 1. NAME 0 Milledgeville Historic District COMMON: AND/OR HISTORIC: LOCATION STREET AND NUMBER: U Bounded by Irwin, Thomas, Warren Streets, and Fishing Creek  $\supset$ CITY OR TOWN: 2 Milledgeville -STATE: COUNTY: CODE CODE S Georgia 13 Baldwin 009 PHOTO REFERENCE Z PHOTO CREDIT: Paul Muldawer DATE OF PHOTO: April 1972 ш NEGATIVE FILED AT: Muldawer and Patterson ш 900 Peachtree St., N.E., Atlanta, Ga 4. IDENTIFICATION S DESCRIBE VIEW, DIRECTION, ETC. NATIONAL Masonic Hall, East Hancock St. REGISTER Interior Staircase, looking down




	UNITED	STATES DEPARTMENT OF THE NATIONAL PARK SERVICE	EINTERIO	DR	STATE Georgia	
#	<sup>‡7</sup> NATIONA	L REGISTER OF HISTOR	RICPL	ACES	COUNTY	
	PROP	RTY PHOTOGRAPH FO	RM		Baldwin FOR NPS USE ONLY	
. •				4 - 6 1.1	ENTRY NUMBER	DATE
~ _	(1 ype all ent	ries - attach to or enclose v	vitn pnoi	rograpn)	JUN 2 8 1972	
Z	NAME				· · · · · · · · · · · · · · · · · · ·	
0	COMMON:	Milledgeville Histo	ric Di	strict		
_	AND/OR HISTORIC:					
<b>⊢</b> 2	LOCATION					
U	STREET AND NUMBER:					
<b>D</b>	CITY OR TOWN:	Bounded by Irwin, T	homas,	Warren	Streets, and Fishing	Creek
2		Milledgeville				
<b> </b>	STATE:		CODE	COUNTY:		CODE
S		Georgia	13		Baldwin	009
<b>Z</b> 3.	PHOTO REFERENCE	, <u> </u>				
_	PHOTO CREDIT:	Paul Muldawer				
	DATE OF PHOTO:	April 1972				
1	NEGATIVE FILED AT:	Muldawer and Patter	son			
THE REPORT OF	DENTIFICATION	900 Peachtree St.,	N.E.,	<del>Atlanta,</del>	GA.	
S. 1	DESCRIBE VIEW, DIR	ECTION, ETC.				
7.	> 4					
NATIOI EGIST	VAL Z	Masonic Hall, Inter East Hancock Street		ntlepiec	ee	,



NATIONAL PARK SERVICE  REGISTER OF HISTO  RTY PHOTOGRAPH FO	RIC PLACES	Georgia COUNTY Baldwin	DATE
Milledgeville Histo	oric District		
Pounded by Tyrin I	Thomas Marken	Ctroots Bishing Co.	a l-
Bounded by ITWIN,	momas, warren	Streets, Fishing Cre	ek
Millodgowillo			
MIIIedgeviile	CODE COUNTY:		CODE
Georgia	13	Baldwin	009
GCOIGIA	1 13 1	BAIGWIII	1.003
Paul Muldawer			
April 1972			
Muldawer and Patter	rson		
		, Ga.	
		-	
CTION, ETC.			
	REGISTER OF HISTO RTY PHOTOGRAPH FO  ies - attach to or enclose  Milledgeville Histo  Bounded by Irwin,  Milledgeville  Georgia  Paul Muldawer  April 1972  Muldawer and Patte:	REGISTER OF HISTORIC PLACES RTY PHOTOGRAPH FORM  ies - attach to or enclose with photograph)  Milledgeville Historic District  Bounded by Irwin, Thomas, Warren  Milledgeville  CODE COUNTY: Georgia 13  Paul Muldawer April 1972  Muldawer and Patterson 900 Peachtree St., N.E., Atlanta	REGISTER OF HISTORIC PLACES  RTY PHOTOGRAPH FORM  ies - attach to or enclose with photograph)  Milledgeville Historic District  Bounded by Irwin, Thomas, Warren Streets, Fishing Cree  Milledgeville  CODE COUNTY:  Georgia 13 Baldwin  Paul Muldawer  April 1972  Muldawer and Patterson 900 Peachtree St., N.E., Atlanta, Ga.



		UNITE	STATES DEPARTMENT OF THE NATIONAL PARK SERVICE	INTERIO	OR .	STATE			
			NATIONAL PARK SERVICE			COUNTY	eorg	jia	
	#9	AMOITAM	L REGISTER OF HISTOR	RICPL	ACES		- 7 - 7		
	11 2	PPOPI	ERTY PHOTOGRAPH FO	DM			aldw		
		I KOI I	LKII FIIOTOGKAFII FO	KM			RY NU	PS USE ONLY	
S		(Type all en	tries - attach to or enclose v	vith pho	togtaph)				DATE
Z	1	NAME				,111N	4.0	<u> 1972  </u>	
0		COMMON:	Milledgeville Histo:	ric Di	strict				
_		AND/OR HISTORIC:	3						
<b>—</b>	2. 1	OCATION							
U		STREET AND NUMBER:							
_			Bounded by Irwin, Th	homas,	Warren	Streets,	and	Fishing	Creek
$\supset$		CITY OR TOWN:							
8			Milledgeville						
-		STATE:	1000	CODE	COUNTY:				CODE
S			Georgia	13		Baldwin			009
Z	3. f	PHOTO REFERENCE							
_		PHOTO CREDIT:	Paul Muldawer						
		DATE OF PHOTO:	April 1972					Till	
LL		NEGATIVE FILED AT:					(C.	11911	
ш	80********		900 Peachtree St., N	N.E., 7	Atlanta,	Ga.		<b>A</b>	<u>/                                    </u>
S	48	DENTIFICATION DESCRIBE VIEW, DIR	ECTION ETC				للل	I Vi	
		DESCRIBE VIEW, DIR	ECHON, ETC.			(	Ju,	7 13/2	1
			Correct Mant Corre	7 0					
			Corner West Green ar	na Sou	tn Clark			TIONAL	27
			Looking West			Just 1	RE	GISTER	17
							*		y
							4	STITE OF	0 921-737



	NATIONAL PARK SERVICE		Georgia	
#10 NATIO	NAL REGISTER OF HISTORI	CPLACES	COUNTY	
	An		Baldwin	
PR	OPERTY PHOTOGRAPH FOR	ZM.	FOR NPS USE ON	LY
(Type al	entries - attach to or enclose wi	ith photograph)	ENTRY NUMBER	DATE
			.111N 2 8 1972	
. NAME	Milledgeville Historie	- 51-1-1		
COMMON:	miliedgeville Historia	C District		
AND/OR HISTORIC:				
LOCATION				
STREET AND NUME				
	Bounded by Irwin, Thor	mas, Warren	streets, and Fishing	g Creek
CITY OR TOWN:	winn n inn			
	Milledgeville			
STATE:		CODE COUNTY:		COL
	Georgia	13	Baldwin	009
PHOTO REFEREN	E .	13	Baldwin	009
PHOTO REFEREN	Paul Muldawer	13	Baldwin	009
PHOTO CREDIT: DATE OF PHOTO:	Paul Muldawer April 1972		Baldwin	009
PHOTO CREDIT: DATE OF PHOTO:	Paul Muldawer April 1972 T: Muldawer and Patterson	n	6117	009
PHOTO CREDIT: DATE OF PHOTO: NEGATIVE FILED	Paul Muldawer April 1972	n	6117	009
PHOTO CREDIT: DATE OF PHOTO: NEGATIVE FILED A	Paul Muldawer April 1972 T: Muldawer and Patterson	n	6117	009

STATE

UNITED STATES DEPARTMENT OF THE INTERIOR



	UNITE	D STATES DEPARTMENT OF THE NATIONAL PARK SERVICE	INTERIOR	Georgia	
#11	MATION	AL REGISTER OF HISTOR	RIC PLACES	COUNTY Baldwin	
	PROP	ERTY PHOTOGRAPH FO	RM	FOR NPS USE ONL	Y
	(Type all en	ntries - attach to or enclose w	vith photograph)	ENTRY NUMBER	DATE
P*************************************			pBp/	JUN 2 8 1972	
1. NA					
-	OMMON:	Milledgeville Histor	ic District		
************	ND/OR HISTORIC:				
	DCATION				
s	TREET AND NUMBER:				
_		Bounded by Irwin, The	omas, Warren S	Streets, and Fishing	Creek
C	ITY OR TOWN:				
		Milledgeville			
s	TATE:		CODE COUNTY:		CODE
		Georgia	13	Baldwin	009
3. PH	IOTO REFERENCE				
P	HOTO CREDIT:	Paul Muldawer			
D	ATE OF PHOTO:	April 1972			
N	EGATIVE FILED AT:	Muldawer and Patters	on	01/10/	
		900 Peachtree St., N	E. Atlanta.	Ga.	
************	ENTIFICATION			(01) F RE (C)	$\wedge \wedge$
	ESCRIBE VIEW, DIF	South Liberty, looking	ng south	RECEIVE 1972 JUN TIONAL NATIONAL REGISTE	
				11 80	9 21-73



		UNITED STATES DEPARTMENT OF NATIONAL PARK SERV		Georgia	
	#12 NAT	IONAL REGISTER OF HIS	TORIC PLACES	COUNTY	
				Baldwin	
	Р	ROPERTY PHOTOGRAPH	FORM	FOR NPS USE ONL	LY
S	(Type	all entries - attach to or enclo	ose with photograph)	JUN 2 8 1972	DATE
Z	1. NAME				1
0	COMMON:	Milledgeville His	toric District		
_	AND/OR HISTORI				
-	2. LOCATION				
U	STREET AND NU	MBER:			
$\supset$		Bounded by Irwin,	Thomas, Warren	Streets, and Fishing	Creek
	CITY OR TOWN:				
2		Milledgeville			
<b>—</b>	STATE:		CODE COUNTY:		CODE
2		Georgia	13	Baldwin	009
Z	3. PHOTO REFERE	NCE			
_	PHOTO CREDIT:	Paul Muldawer			
	DATE OF PHOTO	35777 TO 15		101 11	
ш	NEGATIVE FILE	PAT: Mulidawer and Patt	erson	alla	43
Ш		900 Peachtree St.	, N.E., Atlanta,	Ga.	- V
S	4. IDENTIFICATIO	N W, DIRECTION, ETC.		/OZ SV -	
	DESCRIBE VIE	n, bii, et ii on, e i c.		- 60 %	3 -
		Courth Tibouter la	objec southerst	E 3 4	SIN
		South Liberty, lo	oking southeast	1 2 5/2	0, 1
				10	10
				VICITI	FI
				G	PO 921-737



	UNIT	ED STATES DEPARTMENT OF THE	FINTEDIOD	STATE	
		NATIONAL PARK SERVICE	L INTERIOR	Georgia	
	#13 NATION	AL REGISTER OF HISTOI	RIC PLACES	COUNTY	
				Baldwin	
	P ROI	PERTY PHOTOGRAPH FO	RM	FOR NPS USE ONL	Y
S	(Type all e	entries - attach to or enclose	with photograph)	ENTRY NUMBER	DATE
Z			with photography	JUN 2 8 1972	
	1. NAME				
0	COMMON:	Milledgeville Histor	ic District		
_	AND/OR HISTORIC:				
-	2. LOCATION				
C	STREET AND NUMBER	<b>:</b>			
$\supset$		Bounded by Irwin, The	omas, Warren S	treets, and Fishing	Creek
04	CITY OR TOWN:				
		Milledgeville			
<b>—</b>	STATE:		CODE COUNTY:		CODE
S		Georgia	13	Baldwin	009
Z	3. PHOTO REFERENCE	3			
_	PHOTO CREDIT:				
		Paul Muldawer			
	DATE OF PHOTO:	Paul Muldawer April 1972		an III	
ш	DATE OF PHOTO:	April 1972	on	101111	23\
Ш	NEGATIVE FILED AT:	April 1972		Ga C N	
-		April 1972 Muldawer and Patters 900 Peachtree St., N		Ga.	



	UNITE	D STATES DEPARTMENT OF THE NATIONAL PARK SERVICE	EINTERIOR	STATE Georgia	
#		AL REGISTER OF HISTOR		COUNTY Baldwin	
	PROP	ERTY PHOTOGRAPH FO	RM	FOR NPS USE ONLY	,
S	(Type all as	tries - attach to or enclose t	with photogenet)	ENTRY NUMBER	DATE
	(I y pe all el		with photograph)	JUN 2 8 1972	
1000	NAME				
0	COMMON:	Milledgeville Histor	ic District		
_	AND/OR HISTORIC:				
<b>⊢</b> 2.	LOCATION				
C	STREET AND NUMBER:				
$\neg$	CITY OR TOWN:	Bounded by Irwin, Th	omas, Warren	Streets, and Fishing	Creek
22	CITT OR TOWN:				
<b>—</b>	STATE:	Milledgeville	CODE COUNTY:		
S	STATE:	Cooperin		Dellari.	CODE
	PHOTO REFERENCE	Georgia	13	<u>Baldwin</u>	1 009
_	PHOTO CREDIT:	Paul Muldawer			
_	DATE OF PHOTO:	April 1972			,
ш	NEGATIVE FILED AT:	Muldawer and Patters	on		<del>V</del>
ш	·	900 Peachtree St. N		Ga. /- > N	X
S 4	DENTIFICATION			[37.8° %	
	DESCRIBE VIEW, DIF	Williams-Orme-Crawfo 251 South Liberty, 1 Corner South Liberty	ooking west	hington 8	378/02.



	UNITE	ED STATES DEPARTMENT OF THE NATIONAL PARK SERVICE	INTERIOR	Georgia	
	#15 NATION	AL REGISTER OF HISTOR	IC PLACES	COUNTY Baldwin	
	PROP	ERTY PHOTOGRAPH FO	RM	FOR NPS USE ONLY	<u> </u>
		•		ENTRY NUMBER	DATE
S	(Type all e	ntries - attach to or enclose w	vith photograph)	JUN 2 8 1972	
Z	I. NAME			1 July 2 state 1	
0	COMMON:	Milladarrilla Histori	- Diatoist		
_	AND/OR HISTORIC:	Milledgeville Histori	te District		
<b>—</b>	2. LOCATION				
-	STREET AND NUMBER				
C	THE TANK NO MEAN			Ctoopte 3 Dicking C	J 1-
$\supset$	CITY OR TOWN:	Bounded by Irwin, Tho	omas, warren	Streets and Fishing (	reek
œ	erri ok romi.	M. 177			
-	STATE:	Milledgeville	CODE COUNTY:		CODE
•	STATE			D 7 7-1	
S	3. PHOTO REFERENCE	Georgia	13	Baldwin	1009
Z	PHOTO CREDIT:				
_		Paul Muldawer			
	DATE OF PHOTO:	April 1972			- , ,
ш	NEGATIVE FILED AT:	MULUAWET WIN LACCETS		/-	V/
Ш	4. IDENTIFICATION	900 Peachtree St., N	E., Atlanta,	Ga.	- X
S	DESCRIBE VIEW, DI	RECTION ETC.			
		The Cedars, 131 South	n Columbia	RECEI JUN 7	REGIS REGIS



		UNITED STATES DEPAR' NATIONAL P	TMENT OF THE INTERI ARK SERVICE	OR	Georgia Georgia	
	#16	NATIONAL REGISTER	OF HISTORIC PL	ACES	COUNTY Baldwin	
		PROPERTY PHOTO	GRAPH FORM		FOR NPS USE ON	LY
S		(Type all entries - attach to	or analogo with she	toreanh)	ENTRY NUMBER	DATE
	<u> </u>	(Type an entires - attach te	or enclose with pho	nograpii)	IIIN 2.8 1972	
Z	1. NAME				33,1	
0	COMMON	Milledgevil.	le Historic Dis	trict		
_	AND/OR	HISTORIC:				
$\vdash$	2. LOCATIO	N				
C	STREET	AND NUMBER:				
$\supset$		Bounded by	Irwin, Thomas,	Warren S	treets, Fishing Cree	ek
	CITY OR	TOWN:				
œ		Milledgevil	le			
-	STATE:		CODE	COUNTY:		CODE
S		Georgia	13		Baldwin	009
Z	3. PHOTO R	EFERENCE				
_	РНОТО С	REDIT: Paul Muldawe	er			
		рното: April 1972			1.5%	111
ш	NEGATIV	EFILED AT: Muldawer and	d Patterson		10 0	(3)
ш			ee St., N.E., A	tlanta,	Ga.	$\sqrt{V}$
S	4. IDENTIF				/c6/ : (C)	3 /
	DESCRI	Corner of We	use, 240 West W est Washington		1 1	No.
	1	Looking sou	theast			119



<ul> <li>(Type all entries - attach to or or</li></ul>		7 avens 0 0 10	
O common: Milledgeville H		JUN 2 8 19	72
	istoric District	t	
AND/OR HISTORIC:			
- 2. LOCATION		- A	
STREET AND NUMBER:			
CITY OR TOWN:	n, Thomas, Warre	en Streets, and Fis	shing Creek
Milledgeville			
STATE:	CODE	NTY:	CODE
✓ Georgia	13	Baldwin	009
2. PHOTO REFERENCE			
<u> — Рното скеріт:    Paul Muldawer</u>			
DATE OF PHOTO: April 1972			(11111)
ш Negative Filed AT: Muldawer and Par ш 900 Peachtree S		ta, Ga.	2 2
4. IDENTIFICATION		75	7 5 5
DESCRIBE VIEW, DIRECTION, ETC.			19 0 SE