NATIONAL REGISTER OF HISTORIC PLACES INVENTORY - HOMINATION FORM COUNTY: Weber (Type all entries - complete applicable sections) FOR NPS USE ONLY I. NAME COUNTY: Weber ADD'OR HISTORIC: (H11es)Goodyear/Cabin FOR NPS USE ONLY I. NAME (H11es)Goodyear/Cabin (H11es)Goodyear/Cabin IND'OR HISTORIC: (H11es)Goodyear/Cabin (H11es)Goodyear/Cabin INTERCT AND NUMBER: (H11es)Goodyear/Cabin (H11es)Goodyear/Cabin INTERCT AND NUMBER: (H11es)Goodyear/Cabin (H11es)Goodyear/Cabin INTERCT AND NUMBER: Philate Philate Residence (H11es)Goodyear/Cabin Intercent And NUMBER:		Utah			
(Type all entries - complete applicable sections) Date I. NAME TI.3.49.0003 3/34/7 I. NAME COMMON: AND/OR HISTORIC: TI.3.49.0003 3/34/7 Z. LOCATION (Hiles)Goodyea/Cabin ATTE Common: Tabernacle Square TI.3.49.0003 3/34/7 EITY OR TOWN: Tabernacle Square EITY OR TOWN: Cooperation STATE Ogden STATE Ogden CATEGORY OWNERSHIP District Building District Building Object Prist Both Boin District Building Apriculture Oversetted Object Prist Both Boin Street on Streetwe Prist Both Boing Considered Presservation Comments Apriculture Comments Apriculture Gotter (Specify) Owners NAME: Daughters of Utah Pioneers STREET AND NUMBER: Statt Lake City STREET AND NUMBER: Gotter <th></th> <th>Weber</th> <th>·</th>		Weber	·		
(Type all entries - complete applicable sections) 71.2.49.000.3 3/3/17 I. NAME (Miles) Goodyear/Cabin COMMON: (Miles) Goodyear/Cabin AND/OR HISTORIC: (Miles) Goodyear/Cabin 2. LOCATION Tabernacle Square CITY OR TOWN: (Miles) Goodyear/Cabin STATE Ogden CITY OR TOWN: (Miles) Goodyear/Cabin STATE (Columity) Ogden (Columity) CATEGORY OWNERSHIP CLASSIFICATION ACCESSIBLE CATEGORY OWNERSHIP Status District District Builing (X) Private Being Considered District Builing (X) Object District Object Bath Object Bath Object Bath Optimice Public Private Being Considered District Multiary Agicultural Ownershill Outer (Specify) Comments Commental Comments Cownersial Industrial	INVENTORT - NOMINATION FORM	FOR NPS USE ONL	Y		
1. NAME International (Hiles) Goodyear/Cabin AND/OR HISTORIC: AND/OR HISTORIC: 2. LOCATION STREET AND NUMBER: STATE Ogden STATE Ogden STATE Ogden CATEGORY OWNERSHIP STATE Ogden CATEGORY OWNERSHIP CATEGORY OWNERSHIP STATUS TOTHE PUBLIC District Building (X) Site Structure Object District Building (X) Public Acquisition: Object Both Bash Bing Considered Pressen PRESENT USE (Check One or More as Appropriate) Aprice/Internation Convertion work in progress Aprice/Internation Industrial PRESENT USE (Check One or More as Appropriate) Aprice/Internation Museum (X) Structure of PROPERTY Owneers NAME: Daughters of Utah Pioneers STREET AND NUMBER: Structure And NUMBER: State Call Builders of Utah Pioneers STREET AND NUMBER:	(Type all entries - complete applicable sections)		DATE		
COMMON: AND/OR HISTORIC: 2. LOCATION STREET AND NUMBER: Tabernacle Square CITY OR TOWN: Tabernacle Square CITY OR TOWN: Tabernacle Square CITY OR TOWN: State Odden Tabernacle Square CITY OR TOWN: CATEGORY (Check One) District Building X Public Aquisition: District Building X Public Public Aquisition: District Building X Private Both X Being Considered Being Considered Being Considered District Building X Preservation work In Process Being Considered District Building X Private Residence Other (Specify) Comments Comments Daughters of Utah Pioneers STREET AND NUMBER: 300 North Main Street CITY OR TOWN: Salt Lake City Daughters of Utah Pioneers STREET AND NUMBER: 300 North Main Street CITY OR TOWN: Salt Lake City Daughters of Utah Pioneers STREET AND NUMBER: 300 North Main Street CITY OR TOWN: Salt Lake City DATE OF SURVEY: DATE OF SURVEY: DATE OF SURVEY: DATE OF SURVEY: DATE OF SURVEY: CODE CITY OR TOWN: Street AND NUMBER: CODE CITY OR TOWN: Salt Lake City DATE OF SURVEY: DATE OF SURVEY: DATE OF SURVEY: DATE OF SURVEY: DATE OF SURVEY: CODE CITY OR TOWN: Salt Lake City DATE OF SURVEY: DATE OF SURVEY: DATE OF SURVEY: DATE OF SURVEY RECORD: CITY OR TOWN: STREET AND NUMBER: CODE CITY OR TOWN: STREET AND NUMBER: CODE CITY OR TOWN: CITY OR TOWN: STREET AND NUMBER: CODE CITY OR TOWN: STREET AND NUMBER: CODE CITY OR TOWN: STREET AND NUMBER: CODE CITY OR TOWN: STREET AND NUMBER: CODE CITY OR TOWN: STREET AND NUMBER: CITY OR TOWN: STREET AND NUMBER: CODE CITY OR TOWN: STREET AND NUMBER: CITY OR TOWN: STREET AND NUMBER: CITY OR TOWN: STREET AND NUMBER: CITY OR TOWN: STREET AND NU		71.2.49.0003 2	124M		
(Miles) GoodyearVCabin AND/OR HISTORIC: 2. LOCATION STREET AND NUMBER: CITY OR TOWN: STATE Ogden STATE Ogden STATE Ogden STATE Utah 49 Weber COUNTY: Check Ono OWNERSHIP STATUS Check Ono Object District Both Both Being Considered Presention work In progress No: PRESENT USE (Check One or More as Appropriate) Agricultural Government Park Commercial Industrial Private Residence Other (Specify) Educationes Baughters of Utah Pioneers Street AND NUMBER: Street AND NUMBER: City OR TOWN: Street AND NUMBER: Street AND NUMBER: Street AND NUMBER: <td></td> <td></td> <td></td>					
AND/OR HISTORIC: 2. LOCATION STREET AND NUMBER: Tabernacle Square CITY OR TOWN: Tabernacle Square CITY OR TOWN: Tabernacle Square CITY OR TOWN: CODE Utah CATEGORY CLASSIFICATION CATEGORY CLASSIFICATION CATEGORY CLASSIFICATION CATEGORY OWNERSHIP STATUS CATEGORY CCheck One, OWNERSHIP STATUS CATEGORY CCheck One, OWNERSHIP STATUS CCheck One, OWNERSHIP STATUS CCheck One, OWNERSHIP STATUS CCheck One, OWNERSHIP STATUS Structure Both Both Both Both Being Considered Preservation Comments Developed Preservation Comments Co	(Miles)Goodvear Cabin	AU151/16,			
STREET AND NUMBER: Tabernacle Square CITY OR TOWN: STATE STATE Ogden STATE Utah Utah Ug STATE Ogden STATE Utah Utah Ug STATE Ogden STATE Utah Utah Ug CASSIFICATION ACCESSIBLE District Building District Building Private In Process Both Being Considered Preservation work Uncerticited Net In Process Both Being Considered Preservation work Uncerticited Apricultural Government PRESENT USE (Check One or More as Appropriate) Apricultural Industrial Private Residence Other (Specify) Gowernment Park Commercial Industrial Museum Scientific State Salt Lake City Utah Utah State Salt Lake City		A de to	1		
STREET AND NUMBER: Tabernacle Square CITY OR TOWN: STATE STATE Ogden STATE Utah Utah Ug STATE Ogden STATE Utah Utah Ug STATE Ogden STATE Utah Utah Ug CASSIFICATION ACCESSIBLE District Building District Building Private In Process Both Being Considered Preservation work Uncerticited Net In Process Both Being Considered Preservation work Uncerticited Apricultural Government PRESENT USE (Check One or More as Appropriate) Apricultural Industrial Private Residence Other (Specify) Gowernment Park Commercial Industrial Museum Scientific State Salt Lake City Utah Utah State Salt Lake City		P A A A F			
Tabernacle Square CITY OR TOWN: Ogden STATE CODE COUNTY: CODE STATE CODE COUNTY: CODE COUNTY: CODE STATE CODE COUNTY: CODE CODE CLASSIFICATION CATEGORY OWNERSHIP STATUS ACCESSIBLE District Bing Considered Preservation work Restricted & Unsecupied District Both Ø Being Considered Preservation work Restricted & Unsecupied Apricultural Government Park Transportation Comments Other (Specify) Improves a Appropriate) Agricultural Bughters of Utah Pioneers STREET AND NUMBER: Daughters of Utah Pioneers STATE: Code COUNTHOUSE, REGISTRY OF DEEDS, ETC: Daughters of Utah Pioneers		1 5 0 6 F			
CITY OR TOWN:	에 가 가락 것이 것을 걸 것같은 가지가 가득했다. 것 것 것 것 것 것 것 것 것 것 것 것 것 것 것 것 것 것 것	CI WIN & WHILE	100		
Ogden STATE CODE COUNTY: Utah GOOR CODE COUNTY: CODE COUNTY: CODE COUNTY: CODE COUNTY: CATEGORY OWNERSHIP STATUS ACCESSIBLE OKACKED SUBJE OKACKED SUBJE OKACKEDSIBLE OKACKED SUBJE OWNERSHIP STATUS ACCESSIBLE OKACKED SUBJE OKACKED SUBJE OKACKEDSIBLE OKACKED SUBJE OWNER OF POPERTY OWNER OF OF POPERTY OWNER OF OF POPERTY OWNER OF OF DEEDS. ETC: Daughters of Utah Pioneers STREET AND NUMBER: <th <="" colspan="2" td=""><td></td><td>HAND 3 2 FT</td><td></td></th>	<td></td> <td>HAND 3 2 FT</td> <td></td>			HAND 3 2 FT	
STATE CODE COUNTY: CODE CODE 057 3. CLASSIFICATION CATEGORY OWNERSHIP STATUS ACCESSIBLE Check One) OWNERSHIP STATUS THE PUBLIC THE PUBLIC District Building Public Public Acquisition: Occupied Yes: Site Structure Private Both Being Considered Occupied Winestricted Winestricted Agricultural Government Park Transportation Comments Outrestricted No: Preservation work Nore as Appropriate) Agricultural Government Park X Transportation Comments Ouncents Educational Military Religious Other (Specify) Interview	All Medden in the sector and the matching of the sector in the sector is a sector of the sector is a sector of the sector is a sector of the sector of th	IT BE 2 LO	-91		
Utah 43 Weber 057 3. CLASSIFICATION CATEGORY OWNERSHIP STATUS ACCESSIBLE (Check One) Public Public Public Dublic Cocupied Xecessible District Building Private In Process Docupied Xestricted Description Object Both Being Considered Preservation work Net Uncecupied Net PRESENT USE (Check One or More as Appropriate) Agricultural Private Residence Other (Specify) Unrestricted Net Agricultural Government Park Transportation Comments Other (Specify) Unrestricted Agricultural Museum Religious Other (Specify) In Process Other (Specify) Entertainment Museum Religious Intertained Net In OWNER OF PROPERTY Daughters of Utah Pioneers State: Code Street AND NUMBER: 300 North Main Street State: Code City or town: Salt Lake City Utah 43 Approximate Acreage or Mominated Property: 0.03 State Court Approximate Acreage or Mominated Property: 0.03 State Court Ate Of	STATE	Contraction of the second	0005		
3. CLASSIFICATION CATEGORY (Check One) OWNERSHIP STATUS TO THE PUBLIC TO THE PUBLIC District Building Public Public Acquisition: In Process Occupied Yes: Restricted District Building Private Both Private Being Considered Occupied Yes: Restricted PRESENT USE (Check One or More as Appropriate) Agricultural Government Park Transportation Comments Agricultural Government Park Transportation Comments Increased Educational Military Religious Increased Other (Specify) Increased Educational Museum Scientific Increased Increased Other (Specify) Auwer OF PROPERTY Daughters of Utah Pioneers State: Code Increased Street AND NUMBER: 300 North Main Street Increased Increased Increased City or town: Salt Lake City State Utah 49 Approximate Acreage or Nominated Property: 0.03 Code Yes Atte or survey: 1968 Federal X State X Coote Yes <td>· · · · · · · · · · · · · · · · · · ·</td> <td>Weber</td> <td></td>	· · · · · · · · · · · · · · · · · · ·	Weber			
(Check One) OWNERSHIP STATUS TO THE PUBLIC District Building Public Public Acquisition: Occupied Yes: Site Structure Private Being Considered Preservations Restricted Restricted Object Both Restricted Preservation work in progress Preservation work in progress Restricted Restricted PRESENT USE (Check One or More as Appropriate) Agricultural Government Park Restricted No: Agricultural Government Park Restricted Other (Specify) Heisious Educational Military Religious Status Status Status Status Museum Scientific Status Status Status Status Status City or town: Salt Lake City Utah 43 Status Status Status Status Salt Lake City Utah 43 Status Status Status Status Court House, Registrary or Deets, etc: Daughters of Utah Pioneers Status Status Status Status <td< td=""><td></td><td>HEBEI</td><td></td></td<>		HEBEI			
(Check One) To THE PUBLIC District Building Piblic Public Acquisition: Occupied Yes: Site Structure Private Both Being Considered Unoccupied West Object Both Both Being Considered Preservation work in progress No: Preservation work in progress Uncestricted Unrestricted Unrestricted Unrestricted No: PRESENT USE (Check One or More as Appropriate) Agricultural Government Park Transportation Comments In Progress Agricultural Government Park Transportation Comments In Proverse Entertainment Museum Scientific	CATEGORY	STATUS ACCESS	IBLE		
Site Structure Private In Process Unoccupied Restricted Unocupied Restricted Unocupied Restricted Unocupied Restricted Unocupied Restricted Unocupied Restricted Unocupied Restrited Unoc	(Check One)	TO THE P	UBLIC		
Object Both Being Considered Preservation work in progress Unrestricted Agricultural Object Both Preservation work in progress No: PRESENT USE (Check One or More as Appropriate) Agricultural Agricultural Government Private Residence Commerts Industrial Private Residence Other (Specify) Comments Museum Scientific Commerts Ownerds NAME: Daughters of Utah Pioneers STREET AND NUMBER: 300 North Main Street City or Town: Salt Lake City Utah Baing Country Outah Street AND NUMBER: Courthouse, Registry of Detess, Etc: Daughters of Utah Pioneers Street AND NUMBER: CUTY OR TOWN: Salt Lake City Utah Utah Historic American Buildings Survey Date of Survey: DATE of Survey: 1968 Federal X Street X Country Local With Heritage Foundation Street AND NUMBER: 603 East South Temple City or Town: State: COURT Country Local Cut or Town: City or Town: State: Country Local Country	District 🗌 Building 🙀 Public 🔲 Public Acquisition:	Occupied 🗌 Yes:			
Ubject in progress No: PRESENT USE (Check One or More as Appropriate) Agricultural Government Park Agricultural Government Private Residence Educational Military Religious Entertainment Museum Scientific 4. OWNER OF PROPERTY Owners NAME: Daughters of Utah Pioneers STREET AND NUMBER: 300 North Main Street City or town: Salt Lake City Utah Jaughters of Utah Pioneers STREET AND NUMBER: 300 North Main Street City or town: Courthouse, registry of Deeds, etc: Daughters of Utah Pioneers STREET AND NUMBER: 300 North Main Street City or town: Salt Lake City Utah Approximate Acreace or Nominated Property: 0.03 6. REPRESENTATION IN EXISTING SURVEYS Title of SURVEY: Utah Historic American Buildings Survey Date of SURVEY: Utah Heritage Foundation Street AND NUMBER:					
PRESENT USE (Check One or More as Appropriate) Agricultural Gommercial Industrial Private Residence Educational Military Religious Entertainment Museum Scientific OWNER OF PROPERTY OWNER OF PROPERTY OWNER OF PROPERTY OWNERS NAME: Baughters of Utah Pioneers STREET AND NUMBER: 300 North Main Street Citry or town: Salt Lake City Utah 43 STREET AND NUMBER: 300 North Main Street Citry or town: Salt Lake City Utah 43 STREET AND NUMBER: 300 North Main Street Citry or town: Salt Lake City Utah 43 Citry or town: Salt Lake City Utah Historic American Buildings Survey DATE of SURVEY: 1176 OBAR REPRESENTATION IN EXISTING SURVEYS TITLE of SURVEY: 1176 Depository for SURVEY RECORDS: Utah Heritage Foundation STREET AND NUMBER: 603 East South Temple Citry or town:	Object 🗌 Both 🕱 Being Considered L		cted		
Agriculturel Government Park Transportation Comments I Commerciel Industrial Private Residence Other (Specify) I Educational Military Religious I Educational Military Religious I Educational Military Religious I Educational Military Religious I Educational Museum X Scientific I Asymptotic Commercial Daughters of Utah Pioneers State: Coope Street AND NUMBER: State Coope I Baughters of Utah Pioneers State: Coope I Street AND NUMBER: Baughters of Utah Pioneers State I Street AND NUMBER: Baughters of Utah Pioneers State I Street AND NUMBER: Baughters of Utah Pioneers State I Street AND NUMBER: Baughters of Utah Pioneers I I Street AND NUMBER: Baughters of Utah Pioneers I I Street AND NUMBER: Baughters of Utah Pioneers I I State Coope I </td <td></td> <td>No:</td> <td></td>		No:			
Commercial Industrial Private Residence Educational Military Religious Entertainment Museum Restingence OWNERS NAME: Daughters of Utah Pioneers STREET AND NUMBER: 300 North Main Street City or town: Salt Lake City Utah Courthouse, registry of Deeds, etc: Daughters of Utah Pioneers STREET AND NUMBER: 300 North Main Street City or town: Courthouse, registry of Deeds, etc: Daughters of Utah Pioneers STREET AND NUMBER: 300 North Main Street City or town: Cauth Lake City Utah 4. PPROXIMATE ACREAGE OF NOMINATED PROPERTY: 0.03 6. REPRESENTATION IN EXISTING SURVEYS Title of SURVEY: Utah Historic American Buildings Survey Date of SURVEY: 1968 Federal R Street AND NUMBER: 0.03 East South Temple City or town:	PRESENT USE (Check One or More as Appropriate)				
Educational Military Religious Entertainment Museum Scientific 4. OWNER OF PROPERTY OWNERS NAME: Daughters of Utah Pioneers STREET AND NUMBER: 300 North Main Street City or town: Salt Lake City Utah 443 5. LOCATION OF LEGAL DESCRIPTION COURTHOUSE, REGISTRY OF DEEDS, ETC: Daughters of Utah Pioneers STREET AND NUMBER: 300 North Main Street CITY OR TOWN: Street and NUMBER: Baughters of Utah Pioneers STREET AND NUMBER: 300 North Main Street CITY OR TOWN: Salt Lake City Utah 443 APPROXIMATE ACREAGE OF NOMINATED PROPERTY: 0.03 6. REFRESENTATION IN EXISTING SURVEYS TITLE OF SURVEY: 1963 Federal State: Utah Heritage Foundation STREET AND NUMBER: OUTA Heritage Foundation STREET AND NUMBER: G03 East South Temple CITY	Agricultural Government Park	Transportation 🗌 Comments			
Entertainment Museum R Scientific 4. OWNER OF PROPERTY OWNERS NAME: Daughters of Utah Pioneers STREET AND NUMBER: 300 North Main Street City or town: Salt Lake City Utah 43 5. LOCATION OF LEGAL DESCRIPTION COURTHOUSE, REGISTRY OF DEEDS. ETC: Daughters of Utah Pioneers STREET AND NUMBER: 300 North Main Street City or town: Salt Lake City Utah 43 43 44 45 45 46. REPRESENTATION IN EXISTING SURVEYS TITLE OF SURVEY: Utah Historic American Buildings Survey DATE OF SURVEY: Utah Heritage Foundation STREET AND NUMBER: 603 East South Temple CITY OR TOWN: STATE: CODE		Other (Specify)			
4. OWNER OF PROPERTY OWNERS NAME: Builders of Utah Pioneers STREET AND NUMBER: 300 North Main Street City or town: Salt Lake City Utah 49 5. LOCATION OF LEGAL DESCRIPTION courthouse, registray of Deeds, etc: Daughters of Utah Pioneers Street AND NUMBER: 300 North Main Street City or town: Salt Lake City Value Approximate Acreage of Nominated Property: 0.03 6. REPRESENTATION IN EXISTING SURVEYS Title of survey: Utah Historic American Buildings Survey Date of survey: 1968 Utah Heritage Foundation Street AND NUMBER: 003 East South Temple City or town:					
OWNERS NAME: Daughters of Utah Pioneers STREET AND NUMBER: 300 North Main Street City or town: State: Code 49 S. LOCATION OF LEGAL DESCRIPTION Utah Courthouse, registry of deeds, etc: Utah Daughters of Utah Pioneers State: Street and NUMBER: 300 North Main Street City or town: State Street and NUMBER: 300 North Main Street City or town: State Code Value Approximate acreage of Nominated property: 0.03 6. REPRESENTATION IN EXISTING SURVEYS State Title of SURVEY: Utah Historic American Buildings Survey Date of SURVEY: Utah Heritage Foundation Street and NUMBER: 603 East South Temple City or town: State					
STREET AND NUMBER: 300 North Main Street CODE STATE: CODE STATE: CODE STATE: CODE Daughters of Utah Pioneers STREET AND NUMBER: Baughters of Utah Pioneers STREET AND NUMBER: 300 North Main Street CODE STREET AND NUMBER: 300 North Main Street CODE STREET AND NUMBER: 300 North Main Street CODE STREET AND NUMBER: STREET AND NUMBER: Utah Historic American Buildings Survey DATE OF SURVEY: Utah Historic American Buildings Survey DATE OF SURVEY: Utah Heritage Foundation STREET AND NUMBER: GO3 East South Temple CODE STATE: CODE					
STREET AND NUMBER: 300 North Main Street CODE STATE: CODE STATE: CODE STATE: CODE STATE: CODE Daughters of Utah Pioneers STREET AND NUMBER: Baughters of Utah Pioneers STREET AND NUMBER: 300 North Main Street CODE STREET AND NUMBER: 300 North Main Street CODE STREET AND NUMBER: 300 North Main Street CODE STREET AND NUMBER: STATE CODE APPROXIMATE ACREAGE OF NOMINATED PROPERTY: 0.03 REPRESENTATION IN EXISTING SURVEYS TITLE OF SURVEY: 1968 Utah Historic American Buildings Survey DATE OF SURVEY FRECORDS: Utah Heritage Foundation S	Daughters of Utah Pioneers				
CITY OR TOWN: STATE: CODE Salt Lake City Utah 49 5. LOCATION OF LEGAL DESCRIPTION COURTHOUSE, REGISTRY OF DEEDS, ËTC: Daughters of Utah Pioneers STREET AND NUMBER: 300 North Main Street CODE CITY OR TOWN: Salt Lake City STATE CODE APPROXIMATE ACREAGE OF NOMINATED PROPERTY: 0.03 6. REPRESENTATION IN EXISTING SURVEYS TITLE OF SURVEY: Utah Historic American Buildings Survey 1 DATE OF SURVEY: 1968 Federal State County Local Utah Heritage Foundation STATE: CODE					
Salt Lake City Utah 49 5. LOCATION OF LEGAL DESCRIPTION COURTHOUSE, REGISTRY OF DEEDS, ETC: Daughters of Utah Pioneers Formation of the second s	300 North Main Street				
5. LOCATION OF LEGAL DESCRIPTION COURTHOUSE, REGISTRY OF DEEDS. ÉTC: Daughters of Utah Pioneers STREET AND NUMBER: 300 North Main Street CITY OR TOWN: STATE CODE STATE DATE OF SURVEY: Utah Historic American Buildings Survey DATE OF SURVEY: Utah Heritage Foundation STATE: ODATE OF SURVEY RECORDS: Utah Heritage Foundation STATE: GOT Y OWN: </td <td></td> <td></td> <td></td>					
COURTHOUSE, REGISTRY OF DEEDS, ETC: Daughters of Utah Pioneers STREET AND NUMBER: 300 North Main Street CITY OR TOWN: STATE CODE Salt Lake City Utah 43 APPROXIMATE ACREAGE OF NOMINATED PROPERTY: 0.03 6. REPRESENTATION IN EXISTING SURVEYS TITLE OF SURVEY: Utah Historic American Buildings Survey 7 DATE OF SURVEY: 1968 Vertice Vtah Heritage Foundation STREET AND NUMBER: 603 East South Temple CITY OR TOWN: STATE:		Utah 49			
STREET AND NUMBER: 300 North Main Street CITY OR TOWN: STATE CODE STATE Utah Historic American Buildings Survey DATE OF SURVEY: Utah Historic American Buildings Survey DATE OF SURVEY: Utah Heritage Foundation STREET AND NUMBER: GODE CITY OR TOWN:					
STREET AND NUMBER: 300 North Main Street CITY OR TOWN: STATE CODE STATE Utah Historic American Buildings Survey DATE OF SURVEY: Utah Historic American Buildings Survey DATE OF SURVEY: Utah Heritage Foundation STREET AND NUMBER: GODE CITY OR TOWN:			ta		
CITY OR TOWN: STATE CODE Salt Lake City Utah 43 APPROXIMATE ACREAGE OF NOMINATED PROPERTY: 0.03 6. REPRESENTATION IN EXISTING SURVEYS TITLE OF SURVEY: Utah Historic American Buildings Survey 1 DATE OF SURVEY: 1968 Depository FOR SURVEY RECORDS: 1 Utah Heritage Foundation 1 STREET AND NUMBER: 603 East South Temple CITY OR TOWN: STATE:	Daugillers of Uran Ploneers				
CITY OR TOWN: STATE CODE Salt Lake City Utah 43 APPROXIMATE ACREAGE OF NOMINATED PROPERTY: 0.03 6. REPRESENTATION IN EXISTING SURVEYS TITLE OF SURVEY: Utah Historic American Buildings Survey 1 DATE OF SURVEY: 1968 Depository FOR SURVEY RECORDS: 1 Utah Heritage Foundation 1 STREET AND NUMBER: 603 East South Temple CITY OR TOWN: STATE:					
APPROXIMATE ACREAGE OF NOMINATED PROPERTY: 0.03	STREET AND NUMBER:	E COI	DE		
TITLE OF SURVEY: Utah Historic American Buildings Survey DATE OF SURVEY: Depository for survey records: Utah Heritage Foundation STREET AND NUMBER: 603 East South Temple CITY OR TOWN:	STREET AND NUMBER: 300 North Main Street				
TITLE OF SURVEY: Utah Historic American Buildings Survey DATE OF SURVEY: Depository for survey records: Utah Heritage Foundation STREET AND NUMBER: 603 East South Temple CITY OR TOWN:	STREET AND NUMBER: 300 North Main Street CITY OR TOWN: Salt Lake City	Utah 49	E		
Utah Historic American Buildings Survey DATE OF SURVEY: 1968 Federal State County Local	STREET AND NUMBER: 300 North Main Street CITY OR TOWN: Salt Lake City APPROXIMATE ACREAGE OF NOMINATED PROPERTY: 0.03	Utah 49	Web		
Date of survey: 1968 Federal State County Local DEPOSITORY FOR SURVEY RECORDS: Utah Heritage Foundation	STREET AND NUMBER: 300 North Main Street CITY OR TOWN: Salt Lake City APPROXIMATE ACREAGE OF NOMINATED PROPERTY: 0.03 6. REPRESENTATION IN EXISTING SURVEYS	Utah 49	Weber		
Depository for survey records: V Utah Heritage Foundation C Street and number: 0 603 East South Temple 0 City or town: State:	STREET AND NUMBER: 300 North Main Street CITY OR TOWN: Salt Lake City APPROXIMATE ACREAGE OF NOMINATED PROPERTY: 0.03 6. REPRESENTATION IN EXISTING SURVEYS TITLE OF SURVEY:		leber		
Street and number: 603 East South Temple CITY OR TOWN:	STREET AND NUMBER: 300 North Main Street CITY OR TOWN: Salt Lake City APPROXIMATE ACREAGE OF NOMINATED PROPERTY: 0.03 6. REPRESENTATION IN EXISTING SURVEYS TITLE OF SURVEY: Utah Historic American Buildings S	Survey	leber 7		
STREET AND NUMBER: 0 603 East South Temple 0 CITY OR TOWN: STATE: CODE	STREET AND NUMBER: 300 North Main Street CITY OR TOWN: Salt Lake City APPROXIMATE ACREAGE OF NOMINATED PROPERTY: 0.03 6. REPRESENTATION IN EXISTING SURVEYS TITLE OF SURVEY: Utah Historic American Buildings S DATE OF SURVEY: 1968 Federal X State	Survey	leber 7		
CODE CODE	STREET AND NUMBER: 300 North Main Street CITY OR TOWN: Salt Lake City APPROXIMATE ACREAGE OF NOMINATED PROPERTY: 0.03 6. REPRESENTATION IN EXISTING SURVEYS TITLE OF SURVEY: Utah Historic American Buildings S DATE OF SURVEY: DATE OF SURVEY RECORDS:	Survey	leber 7		
CODE CODE	STREET AND NUMBER: 300 North Main Street CITY OR TOWN: Salt Lake City APPROXIMATE ACREAGE OF NOMINATED PROPERTY: 0.03 6. REPRESENTATION IN EXISTING SURVEYS TITLE OF SURVEY: Utah Historic American Buildings S DATE OF SURVEY: 1968 DATE OF SURVEY: 1968 DATE OF SURVEY: State Utah Heritage Foundation	Survey	leber 71. 2, 4		
Salt Lake City Utah 49 W	STREET AND NUMBER: 300 North Main Street CITY OR TOWN: Salt Lake City APPROXIMATE ACREAGE OF NOMINATED PROPERTY: 0.03 6. REPRESENTATION IN EXISTING SURVEYS TITLE OF SURVEY: Utah Historic American Buildings S DATE OF SURVEY: 1968 Federal State DEPOSITORY FOR SURVEY RECORDS: Utah Heritage Foundation STREET AND NUMBER:	Survey	leber 71. 2, 4		
CC .	STREET AND NUMBER: 300 North Main Street CITY OR TOWN: Salt Lake City APPROXIMATE ACREAGE OF NOMINATED PROPERTY: 0.03 6. REPRESENTATION IN EXISTING SURVEYS TITLE OF SURVEY: Utah Historic American Buildings S DATE OF SURVEY: 1968 Federal State DEPOSITORY FOR SURVEY RECORDS: Utah Heritage Foundation STREET AND NUMBER: 603 East South Temple	Survey County Local	leber 71. 2, 49,00		
	STREET AND NUMBER: 300 North Main Street CITY OR TOWN: STATE STATE STATE STATE STATE STATE STATE STATE APPROXIMATE ACREAGE OF NOMINATED PROPERTY: 0.03 6. REPRESENTATION IN EXISTING SURVEYS TITLE OF SURVEY: Utah Historic American Buildings S DATE OF SURVEY: Utah Historic American Buildings S DATE OF SURVEY: Utah Heritage Foundation STREET AND NUMBER: 603 East South Temple CITY OR TOWN:	Survey County Local	leber 71.2,49,000		
	STREET AND NUMBER: 300 North Main Street CITY OR TOWN: STATE STATE STATE STATE STATE STATE STATE APPROXIMATE ACREAGE OF NOMINATED PROPERTY: 0.03 6. REPRESENTATION IN EXISTING SURVEYS TITLE OF SURVEY: Utah Historic American Buildings S DATE OF SURVEY: Utah Historic American Buildings S DATE OF SURVEY: Utah Heritage Foundation STREET AND NUMBER: 603 East South Temple CITY OR TOWN:	Survey County Local	leber 71.2,49,000		

CONDITION Excellent Good Fair Deteriorated Ruins Unexpose	
	d 🗆
INTEGRITY (Check One) (Check One)	

The cabin was built of sawed cottonwood logs in 1845 by Miles Goodyear. Its dimensions are $14^{1}4^{11} \times 17^{1}9^{11}$. The original floors were dirt. As the foundation logs sat on the ground, they rotted away and have been replaced. In addition, some of the lumber in the door and windows was sawed after 1847.

Originally located on the Weber River two miles above the Ogden River confluence, the cabin was flooded in 1850 and moved one-quarter mile southeast to higher ground. In 1855 Amos Pace Stone moved the cabin to a location near Tabernacle Square in Ogden. Five years later he relocated it near Mill Creek and Washington Square. In 1866 it was moved to 1342 Washington Avenue. Minerva Shaw Stone, a daughter, bought the cabin in 1896 and moved it to the rear of her home at 1265 Washington Avenue, where it remained until she willed it to Ogden City as a relic hall in 1926. At this time the city relocated it at the corner of 9th Street and Washington Avenue. Two years later, it was returned to Mrs. Shaw who then gave it to the Daughters of the Utah Pioneers. The cabin now sits in Tabernacle Square near its 1855 location. It now sits on a slab of cement beneath a protective canopy. A wire fence has been placed around it. The present dirt roof is not original.

The cabin needs minor repairs.



5

m

m

Z S

TRUC

S N O

PERIOD (Check	One or M	lore as	Appropriate)					
Pre-Co	lumbian		16th Centur	у 🗆	18th Centur	у 🗆	20th Century	
15th C	entury		17th Centur	ry 🗆	19th Centur	y 🗴	Distant in the second second	
SPECIFIC DATE	(s) (If A	pplicab	le and Known)		ALC: NOT	25 1 1	terion of the	i.c
AREAS OF SIGN	FICANC	E (Ch	eck One or More as	Appropria	ate)			
Abor igi	nal		Education		Political		Urban Planning	
Prehi	storic		Engineering		Religion/Phi-		Other (Specify)	×
Histo	ric		Industry		losophy		Mountain Men	
Agricult	ure		Invention		Science		1	11
Art			Landscape		Sculpture		A State Street St.	
Commer	ce		Architecture		Social/Human-		alter and the first second	1
Commun	ications		Literature		itarian			
Conserv	ation		Military		Theater			
			Music		Transportation			

STATEMENT OF SIGNIFICANCE (Include Personages, Dates, Events, Etc.)

The earliest permanent white settlers in Utah were trappers and traders. In the Miles Goodyear cabin the story is told of the transition from trapper and trader to settler. Goodyear came west as a venturesome young man with the Whitman-Spaulding Expedition of 1836. At Fort Hall on the Snake River in present-day Idaho, he left the party to become a "mountain man." In time he married a daughter of the Ute Chief, Pe-teet-neet, and located his stockade and cabin on the Weber River. This post became a stop-over and replenishment station for California-bound emigrants. Goodyear called his place Fort Buenaventura.

Goodyear combined his trapping ventures with trading as far afield as California. On July 10, 1847, he met the advance party of the first Mormon emigrants at Bear Lake bottoms, where he talked with 0. P. Rockwell, George A. Smith, Erastus Snow, and Norton Jacobs.

The new emigrants soon became interested in Goodyear's holdings. James Brown saw them in August, 1847. After returning from California with Mormon Battalion payrolls, Brown pursued this interest and was permitted to negotiate with Goodyear who sold his properties for \$1,950.00. The original claim included about 225 square miles, nearby all of present Weber County.

Brown moved in by March, 1848. The site became known as Brown's Fort, Brown's Settlement and, subsequently, Brownsville. The name Ogden was bestowed officially in 1851.

Only the cabin remains of Goodyear's Fort Buenaventura. But through it, this important transitional part of American and Utah history can be told.



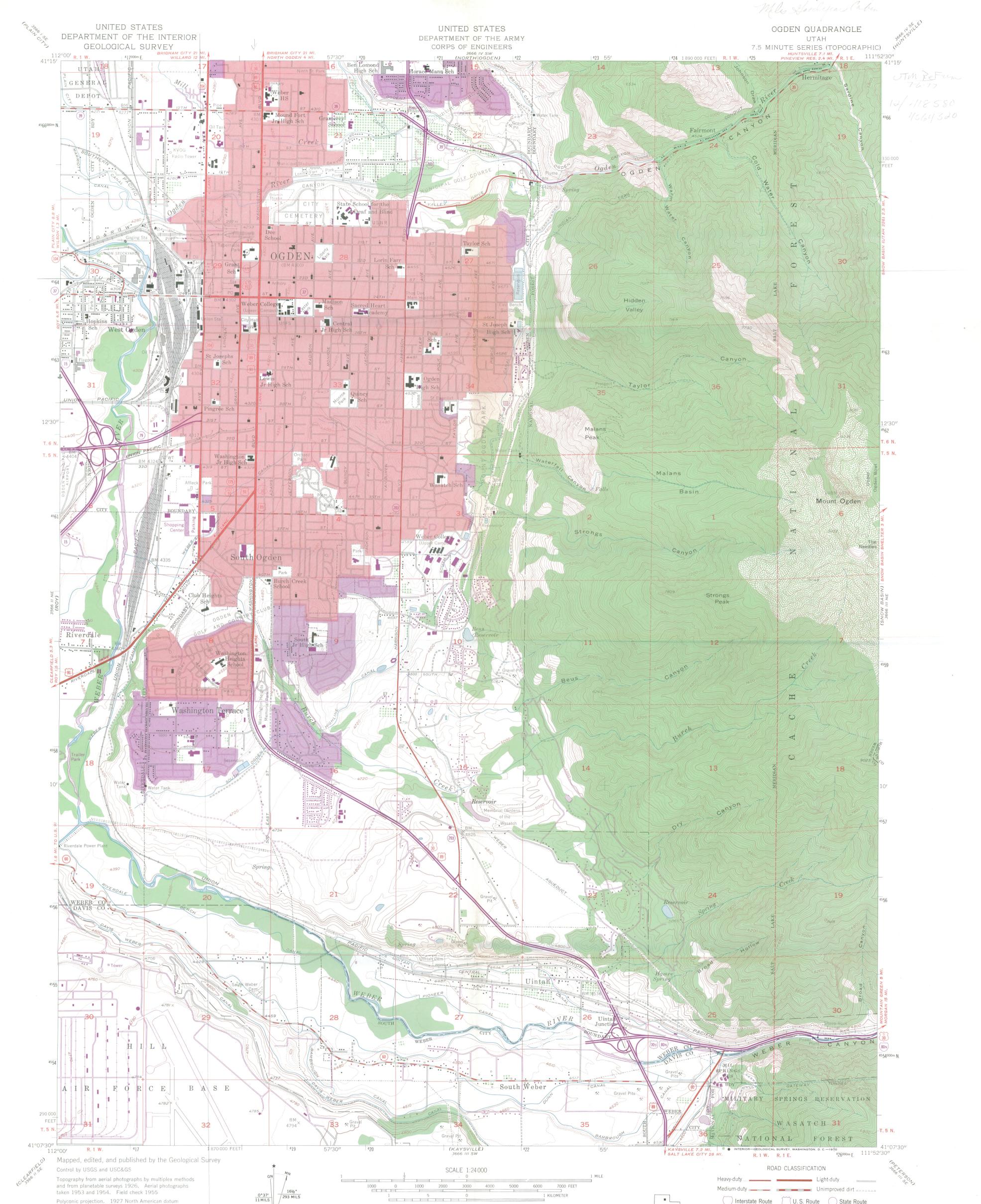
SEE INSTRUCTIONS

Coold	BIBLIOGRAPHICAL R				American Building	S	1 - 1
Ci	ty, 1969) pp. 1,	58.	HISTORIO	C	American Buildings	Survey (Salt	Lake
			Founding of	of	an Empire, the Exp	loration and	Colo-
ni	zation of Utah,	1776-185	56. Salt	L	ake City: Bookcraft	, 1949, pp.	82-89.
uth,	Kent, Great Day	in the	West, For	rt	s, Posts and Rendez	vous Beyond	the
Mi	ssissippi. Norm	an: Univ	versity of	f_(Oklahoma Press, 196	3, pp. 250-2	51.
orga	n, Dale, Miles	Goodyear	and the	+c	ounding of Ogden,"	Utah Historio	cal
(elle	v. Charles and H	owe Mai	rice l	, M	pp. 195-218 and 30 iles Goodyear, Firs	/-329.	lltab
Sa	It Lake City: We	stern Pr	inting Co	om	pany 1937, pp. 133-	140.	ULan,
	RAPHICAL DATA				- 1 - 2013 FF - 30		
	LATITUDE AND LONGITU		the state of the second s	0	LATITUDE AND LONG		
DEFIN	IING A RECTANGLE LOC	ATING THE	PROPERTY	R	DEFINING THE CENTER OF LESS THA		ERTY
ORNER	LATITUDE	LONG	ITUDE		LATITUDE	LONGITUD	E
	Degrees Minutes Seconds	Degrees Mir	nutes Seconds		Degrees Minutes Seconds 410 13, 41.	Degrees Minutes	Seconds 18 "
NW NE	0	0	н н -		1, 1, 1, 1, 1, 1, 1, 1, 1, 1, 1, 1, 1, 1	1110 20 /	10 "
SE	0,,,,,,,,,,,,,,,,,,,,,,,,,,,,,,,,,,,,,,	0					
SW	9	0	• •				
IST AL	L STATES AND COUNTIES	FOR PROP	ERTIES OVER	LA	PPING STATE OR COUNTY BO	UNDARIES	div
TATE:			CODE	_ <	OUNT	A source into	CODE
TATE:		di i	CODE	+	OUNTY: O'S C	El	CODE
			CODE	-1`	H 52 2	E	CODE
TATE:		The state of the second state	CODE	0	OUNTY: OF RA	B	CODE
				-	1 9 9 8	5	
TATE:	Mino ng ito i		CODE	0	COUNTRY OF CATINUOS	1 novioon	CODE
			2.43.9		X ATTOTO	California.	2.0
00000000000000000	PREPARED BY						
		T. Smit	h				
RGANI	ZATION	1. 011170	is nati	1		DATE	
		tate His	torical S	Soc	iety	October 2,	1970
TREET	AND NUMBER:						The second
	603 Ea	st South	Temple	Te	TATE	<u>to bai</u>	CODE
ITY OR		aka City			Utah		49
ITY OR		ake City			NATIONAL REGIST		
	LIAISON OFFICER CI	ERTIFICAT	ION	000 i 800	20030000000000000000000000000000000000		
	LIAISON OFFICER CI	RTIFICAT	ION				-
STATE	LIAISON OFFICER CI		- <u>-</u>		titut – kartula 10° ato nala totat a la t		ПО
STATE As the	e designated State Liais Historic Preservation A	on Officer f	or the Na-		I hereby certify that this pr	operty is included	ji Utu
STATE As the tional	E LIAISON OFFICER CI e designated State Liais	on Officer fo ct of 1966 (or the Na- Public Law		I hereby certify that this pr National Register.	operty is included	ji Utu
STATE As the tional 89-665 in the	e designated State Liais Historic Preservation A 5), I hereby nominate thi National Register and c	on Officer fo ct of 1966 (s property fo ertify that i	or the Na- Public Law or inclusion t has been			operty is included	ji Utu
As the tional 89-665 in the evalua	e designated State Liais Historic Preservation A 5), I hereby nominate thi National Register and c ated according to the cri	on Officer for ct of 1966 (s property for ertify that i teria and pro	or the Na- Public Law or inclusion t has been ocedures set			operty is included	ji Utu
As the tional 89-665 in the evalue forth 1	E LIAISON OFFICER CI e designated State Liais Historic Preservation A 5), I hereby nominate thi National Register and co ated according to the cri by the National Park Ser	on Officer for ct of 1966 (s property for ertify that i teria and pro- vice. The r	or the Na- Public Law or inclusion t has been ocedures set ecommended			Donnal	in the
As the tional 89-665 in the evaluat forth b level	E LIAISON OFFICER CI e designated State Liais Historic Preservation A 5), I hereby nominate thi National Register and c ated according to the cri by the National Park Ser of significance of this n	on Officer for ct of 1966 (s property for ertify that i teria and pro- vice. The r omination is	or the Na- Public Law or inclusion t has been occdures set ecommended s:		National Register.	Danual and Historic Pres	in the
As the tional 89-665 in the evaluat forth b level	E LIAISON OFFICER CI e designated State Liais Historic Preservation A 5), I hereby nominate thi National Register and co ated according to the cri by the National Park Ser	on Officer for ct of 1966 (s property for ertify that i teria and pro- vice. The r omination is	or the Na- Public Law or inclusion t has been ocedures set ecommended		National Register.	Danual and Historic Pres	in the
As the tional 89-665 in the evalua forth b level N	E LIAISON OFFICER CI e designated State Liais Historic Preservation A 5), I hereby nominate thi National Register and co ated according to the cri by the National Park Ser of significance of this n ational A State	on Officer for ct of 1966 (s property for ertify that i teria and pro- vice. The r omination is Lo	or the Na- Public Law or inclusion t has been occdures set ecommended s:		National Register.	Danual and Historic Pres	in the
As the tional 89-665 in the evaluat forth b level	E LIAISON OFFICER CI e designated State Liais Historic Preservation A 5), I hereby nominate thi National Register and co ated according to the cri by the National Park Ser of significance of this n ational A State	on Officer for ct of 1966 (s property for ertify that i teria and pro- vice. The r omination is	or the Na- Public Law or inclusion t has been occdures set ecommended s:		National Register. <u>August</u> <u>August</u> Chief, Office of Archeology FEB 2 4 19	Danual and Historic Pres	in the
As the tional 89-665 in the evalua forth b level N	E LIAISON OFFICER CI e designated State Liais Historic Preservation A 5), I hereby nominate thi National Register and co ated according to the cri by the National Park Ser of significance of this n ational A State	on Officer for ct of 1966 (s property for ertify that i teria and pro- vice. The r omination is D Lo	or the Na- Public Law or inclusion t has been occdures set ecommended s:		National Register.	Danual and Historic Pres	in the
As the tional 89-665 in the evalua forth b level N	E LIAISON OFFICER CI e designated State Liais Historic Preservation A 5), I hereby nominate thi National Register and co ated according to the cri by the National Park Ser of significance of this n ational State	on Officer for ct of 1966 (s property for ertify that i teria and pro- vice. The r omination is D Lo MUMM enmann	or the Na- Public Law or inclusion t has been ocedures set ecommended s: ocal X		National Register.	Danual and Historic Pres	in the
As the tional 89-665 in the evalua forth 1 level N Name	E LIAISON OFFICER CI e designated State Liais Historic Preservation A 5), I hereby nominate thi National Register and co ated according to the cri by the National Park Ser of significance of this n ational State Milton L. Weil	on Officer for ct of 1966 (s property for ertify that i teria and pro- vice. The r omination is D Lo MUMM enmann	or the Na- Public Law or inclusion t has been ocedures set ecommended s: ocal X		National Register.	Dand Historic Pres	in the
As the tional 89-665 in the evalua forth t level N Name	E LIAISON OFFICER CI e designated State Liais Historic Preservation A 5), I hereby nominate thi National Register and co ated according to the cri by the National Park Ser of significance of this n ational State Milton L. Weil	on Officer for ct of 1966 (s property for ertify that i teria and pro- vice. The r omination is D Lo MUMMU enmann ison Off	or the Na- Public Law or inclusion t has been ocedures set ecommended s: ocal X		National Register.	Dand Historic Pres	in the



NPS Number 2-24-7/ Titles Miles Hoodyar Loc. Weber County, Uta mont & Catine Looking narthwest.

PROPERTY OF THE NATIONAL REGISTER



Polyconic projection. 1927 North American datum 10,000-foot grid based on Utah coordinate system. north zcne Red tint indicates areas in which only

landmark buildings are shown

Dashed land lines indicate approximate locations

1000-meter Universal Transverse Mercator grid ticks, zone 12, shown in blue

Revisions shown in purple compiled from aerial photographs taken 1969. This information not field checked Purple tint indicates extension of urban areas

UTM GRID AND 1969 MAGNETIC NORTH DECLINATION AT CENTER OF SHEET

CONTOUR INTERVAL 40 FEET DASHED LINES REPRESENT 10-FOOT CONTOURS DATUM IS MEAN SEA LEVEL

THIS MAP COMPLIES WITH NATIONAL MAP ACCURACY STANDARDS FOR SALE BY U.S. GEOLOGICAL SURVEY, DENVER, COLORADO 80225, OR WASHINGTON, D.C. 20242 A FOLDER DESCRIBING TOPOGRAPHIC MAPS AND SYMBOLS IS AVAILABLE ON REQUEST

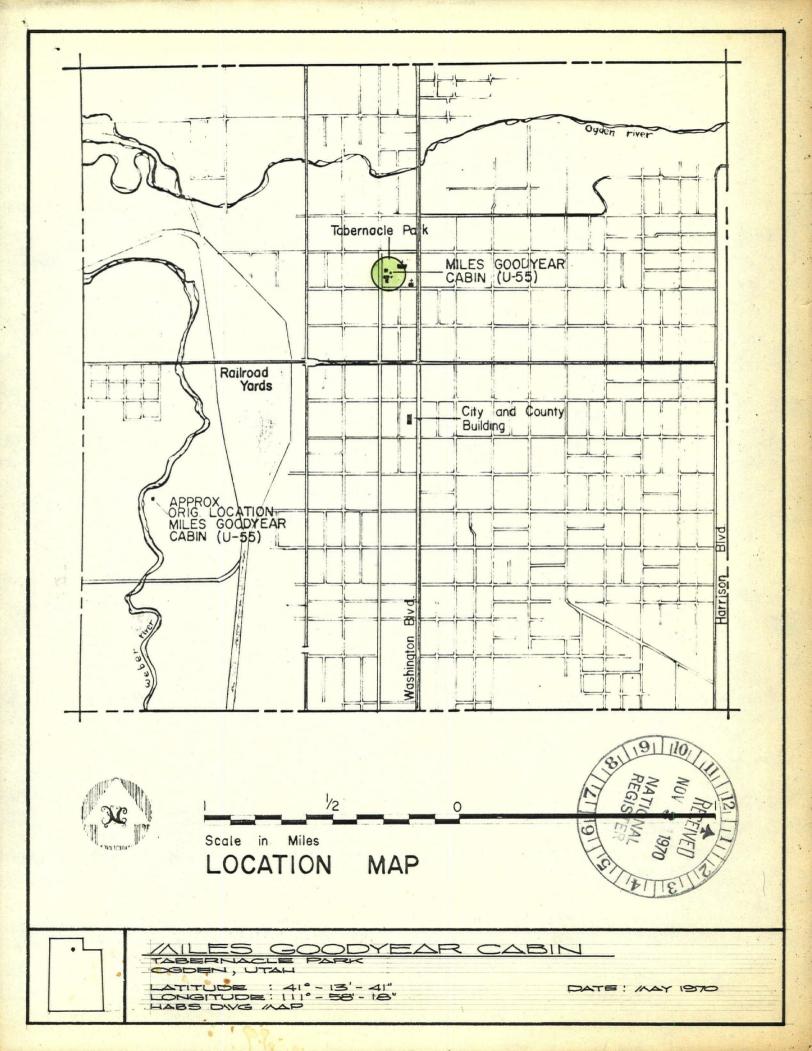


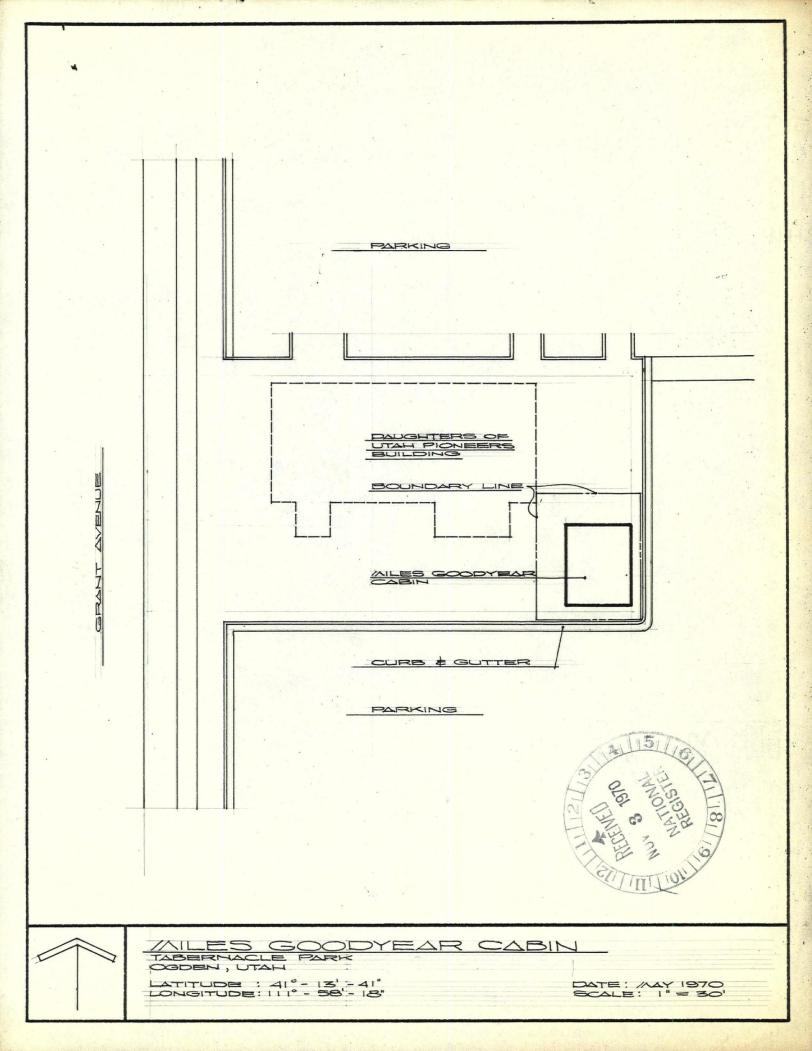
.

UTAH

QUADRANGLE LOCATION

Form 10-301	UNITED STATES DEPARTMENT NATIONAL PARK S	OF THE INTERIOR	Utah			
July 1969)	NATIONAL REGISTER OF HISTORIC PLACES		Weber	COUNTY Weber		
		FOR NPS USE (ONLY			
	PROPERTY MAP	FURM	ENTRY NUMBER	DATE		
	(Type all entries - attach to c	71,2,49,0003	2/24/1			
1. NAME						
COMMON:	Miles Goodyear	Cabin				
AND/OR HI	STORIC:					
2. LOCATION						
STREET AN	ND NUM BER:					
and the second second	Tabernacle Squ	are				
CITY OR T	OWN:			1.		
1.00	Ogden	COUNTRAL COUNT	177:	CODE		
STATE:		CODE	Weber	05		
1	Utah	49	WEDEL			
3. MAP REFE	RENCE	/	2-			
B-15.0000			127			
SOURCE:		Survey # U-55	A S SE			
SOURCE:	HABS Drawing -	Survey # U-55	Real AND			
SOURCE:	HABS Drawing - 1" = 0.375 mil	Survey # U-55 es	NATIO 20			
SOURCE: SCALE: DATE:	HABS Drawing - 1" = 0.375 mil July 1968	Survey # U-55 es	REATION OF COMPANY			
SOURCE: SCALE: DATE: 4. REQUIREN	HABS Drawing - 1" = 0.375 mil July 1968 MENTS	Survey # U-55 es	REATION OF L			
SOURCE: SCALE: DATE: 4. REQUIREN TO BE INC	HABS Drawing - <u>1" = 0.375 mil</u> July 1968 MENTS CLUDED ON ALL MAPS	es d	NATIONAL REGISTER NATIONAL REGISTER 970			
SOURCE: SCALE: DATE: 4. REQUIREN TO BE INC 1. Pr	HABS Drawing - 1" = 0.375 mil July 1968 MENTS CLUDED ON ALL MAPS roperty broundaries where required.	es d	NA TIONE STREET			
SOURCE: SCALE: DATE: 4. REQUIREN TO BE INC 1. Pr 2. No	HABS Drawing - <u>1" = 0.375 mil</u> July 1968 MENTS CLUDED ON ALL MAPS	es d	RATIO STATISTICS			





¹ Form 10-301 (July 1969)	UNITED STATES DEPARTMEN NATIONAL PARK	NT OF THE INTERIOR SERVICE		
	NATIONAL REGISTER OF	HISTORIC PLA	CES Vebe	r
	PROPERTY MA	AP FORM	FOR NPS U	SEONLY
			ENTRY NUMBE	R DATE
	(Type all entries - attach to	o or enclose with m	(ap) 71,2,49,000	3 2/24/1
1. NAME				
COMMON	Miles Goodyea	ar Cabin		
AND/OR	HISTORIC:			
2. LOCATIO	DN			
STREET	AND NUM BER: Tabernacle So	quare		
CITY OF				COD
Sec. And Sec.	Ogden			
STATE:		CODE 49	COUNTY: Weber	05
	Utah	CODE		and the second se
STATE: 3. MAP RE SOURCE	Utah	49	Weber	and the second se
3. MAP RE	Utah	49		and the second se
3. MAP RE SOURCE SCALE: DATE:	Utah FERENCE L.D.S. Churc	49	Weber	05
3. MAP RE SOURCE	Utah FERENCE L.D.S. Churc 1" = 30' July 1969	49	Weber	and the second se

NPS Form 10-900-a (Rev. 8/2002)

OMB No. 1024-0018

United States Department of the Interior National Park Service

Page

National Register of Historic Places Continuation Sheet

Name of Property

County and State

Name of multiple property listing (if applicable)

Section number _____

MILES GOODYEAR CABIN Weber County UTAH 71000866

PROPOSED MOVE APPROVED

Keeper of the National Register

4/12/2012

Date

(Expires 5/31/2012)

Name of Property	County and State
11. Form Prepared By	
name/title	
organization	date
street & number	telephone
city or town	state zip code
e-mail	traduce userunut

Additional Documentation

Submit the following items with the completed form:

Maps: A USGS map (7.5 or 15 minute series) indicating the property's location.

A Sketch map for historic districts and properties having large acreage or numerous resources. Key all photographs to this map.

- Continuation Sheets
- Additional items: (Check with the SHPO or FPO for any additional items.)

Photographs:

Submit clear and descriptive photographs. The size of each image must be 1600x1200 pixels at 300 ppi (pixels per inch) or larger. Key all photographs to the sketch map.

Name of Property: Miles Goodyear Cabin

City or Vicinity: Ogden

County: Weber State: Utah

Photographer: Rod Mortenson

Date Photographed: November 2010, January 2011

Description of Photograph(s) and number:

1 of 3. View of proposed new site from across the street. Camera facing East.

2 of 3. View of proposed new site from across the street. Camera facing Southeast.

3 of 3. View of proposed new site from across the street. Camera facing South.



1) Proposed site for piles Goodyean Cabin move



@ Froposed site for Willes Goodyean Cabin wove



3 Roposed site for Miles Goodyear Cabin move



PROPOSED SITE FOR THE WEBER COUNTY DAUGHTERS OF THE UTAH PIONEERS MUSEUM - OPTION C

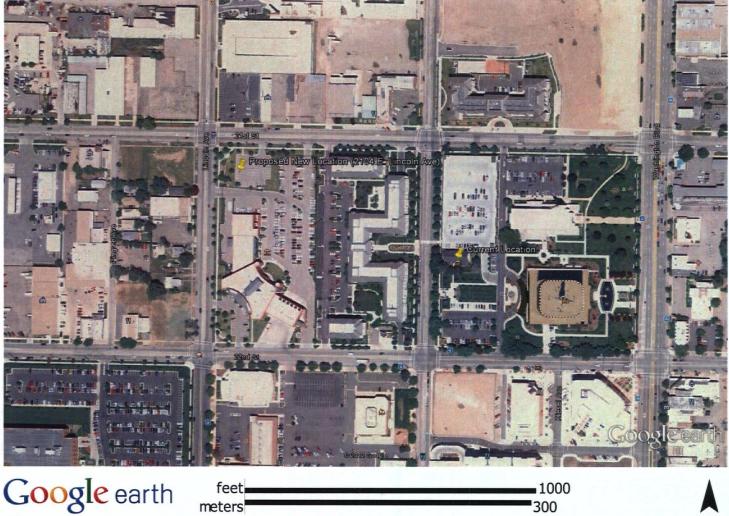




TREE LEGEND

EXISTING TREE TO BE REMOVED

EXISTING TREE TO REMAIN



Google earth

feet meters

Proposed New Location : Miles Goodyear Cabin

UNITED STATES DEPARTMENT OF THE INTERIOR NATIONAL PARK SERVICE

NATIONAL REGISTER OF HISTORIC PLACES EVALUATION/RETURN SHEET

REQUESTED ACTION: PROPOSED MOVE
PROPERTY Goodyear, Miles, Cabin NAME:
MULTIPLE NAME:
STATE & COUNTY: UTAH, Weber
DATE RECEIVED: 3/02/12 DATE OF PENDING LIST: DATE OF 16TH DAY: DATE OF 45TH DAY: 4/18/12 DATE OF WEEKLY LIST:
REFERENCE NUMBER: 71000866
NOMINATOR: STATE
REASONS FOR REVIEW:
APPEAL:NDATA PROBLEM:NLANDSCAPE:NLESS THAN 50 YEARS:NOTHER:NPDIL:NPERIOD:NPROGRAM UNAPPROVED:NREQUEST:YSAMPLE:NSLR DRAFT:NNATIONAL:NCOMMENT WAIVER:N
ACCEPT RETURN REJECT DATE

ABSTRACT/SUMMARY COMMENTS:

The information provided by the SHPO documents that the proposed move, if conducted as described, will not adversely affect those qualities for which the Miles Goodyear Cabin was originally listed in the National Register of Historic Places. The property is significant under National Register Criterion A, for its association with the early settlement of Utah during the mid-19th century. Over the years, the building has been moved several times resulting in a previous loss of integrity of location and setting. The building's rarity as an early pioneer-era resource and the current altered setting mitigate the negative effects of building's proposed relocation. The building's remaining significant features and associations will not be adversely affected by the small move. There are no known historic resources on the proposed new site.

RECOM. / CRITERIA MOVE APPROVED	
REVIEWER TAUL R. LUSIGNAN	DISCIPLINE HISTORIAN
TELEPHONE	DATE 4/12/12
	~ / /

DOCUMENTATION see attached comments Y/N see attached SLR Y/N

If a nomination is returned to the nominating authority, the nomination is no longer under consideration by the NPS.



State of Utah

GARY R. HERBERT Governor GREG BELL Lieutenant Governor

February 17, 2012

Department of Community and Culture

CAROL SHULL KEEPER NATIONAL REGISTER OF HISTORIC PLACES 1201 EYE STREET, NW, 8th FLOOR (MS 2280) WASHINGTON, D.C. 20005

JULIE FISHER Executive Director

State History WILSON G. MARTIN Acting Director

Dear Ms. Shull:

According to 36 CFR 60.14 (b), Relocating properties listed in the National Register, when a building listed in the register is proposed to be moved it must go through the required review and approval procedures for National Register nominations.

Procedures for Move and New Location

The Miles Goodyear Cabin (NRIS #71000866), presently located at 2150 Grant Avenue, is being moved one block to the west. The cabin will be placed in an open yard just south of the proposed new site of the NRHP-listed Weber Stake Relief Society Building, which is now serving as a museum. The Goodyear Cabin will be situated as it was before the move and will continue to be part of the exhibit. The new location is a slightly larger lot than the existing parcel and is made up of mostly lawn and trees. The new lot's previous use was as a parking lot and a grassy open space used as a shallow retention basin for the city of Ogden. The site has some mature trees and will be landscaped and sloped appropriately to protect both structures. The structure will now face northwest towards the museum and plaza between the two buildings. The distance from the street to the cabin will be similar to its current distance.

The structure is being moved by a reputable building-moving company with experience in the special needs of historical structures. The company will carefully raise the structure and place on supports according to industry standards and will move it one block away to the new site with a address of 2104 E. Lincoln Avenue. The new location is one block west of the building's current site.

Reasons for the Move

With the remodel of the nearby Ogden LDS Temple and tabernacle, a new underground parking structure was proposed right next to the site of the existing Weber Stake Relief Society Building (also listed in the NRHP, and now used as a museum) and Goodyear Cabin. The Daughters of the Utah Pioneers (DUP) organization was seeking funds to rehabilitate their historic building and to increase the space needed for their collections as well as to provide both a drier and safer space for their collections in the basement area without having to add to the exterior of the building. The Church of Jesus



UTAH STATE HISTORICAL SOCIETY ANTIQUITIES HISTORIC PRESERVATION RESEARCH CENTER & COLLECTIONS

NPS Form 10-900 United States Department of the Interior National Park Service	OMB No. 1024-0018
National Register of Historic Places	Registration Form
This form is for use in nominating or requesting determinations for individual prope Bulletin, <i>How to Complete the National Register of Historic Places Registration Fo</i> documented, enter "N/A" for "not applicable." For functions, architectural classific categories and subcategories from the instructions.	orm. If any item does not apply to the property being
1. Name of Property Historic name: <u>Goodyear, Miles, Cabin (amendment</u> Other names/site number: <u>Name of related multiple property listing</u> :	and additional documentation
(Enter "N/A" if property is not part of a multiple proper	rty listing
2. Location Street & number: _2104 Lincoln Avenue City or town: _OgdenState: _UTCou Not For Publication:Vicinity:	inty: <u>Weber</u>
3. State/Federal Agency Certification	
As the designated authority under the National Historic	Preservation Act as amended
I hereby certify that this <u>X</u> nomination request f the documentation standards for registering properties i Places and meets the procedural and professional requi In my opinion, the property <u>X</u> meets does not recommend that this property be considered significant level(s) of significance:	n the National Register of Historic rements set forth in 36 CFR Part 60. meet the National Register Criteria. I
nationalstatewideX_local Applicable National Register Criteria:	
$\underline{X}A \underline{B} \underline{C} \underline{D}$	
FAMILION	07/01/13
Signature of certifying official/Title:	Date
Utah Division of State History/Office of Historic	Preservation
State or Federal agency/bureau or Tribal Gover	nment
In my opinion, the property meets does no	t meet the National Register criteria.
Signature of commenting official:	Date
Title :	

National Park Service / National Register of Historic Places Registration Form NPS Form 10-900 OMB No. 1024-0018

Goodyear, Miles, Cabin Name of Property

4. National Park Service Certification

I hereby certify that this property is:

- _____ entered in the National Register
- ____ determined eligible for the National Register
- ____ determined not eligible for the National Register
- ____ removed from the National Register
- ____ other (explain:)

Signature of the Keeper

Date of

5. Classification

Ownership of Property

(Check as many boxes a	as apply.)
Private:	x

Public – Local	
Public – State	
Public – Federal	

Category of Property

(Check only one box.)

Building(s)	X
District	
Site	
Structure	
Object	

Weber Co., UT County and State

Goodyear, Miles, Cabin Name of Property Weber Co., UT County and State

Number of Resources within Property

(Do not include previously listed resources in the count)		
Contributing	Noncontributing	
1	·	buildings
	·	sites
	·	structures
		objects
1	0	Total

Number of contributing resources previously listed in the National Register <u>N/A</u>

6. Function or Use Historic Functions (Enter categories from instructions.) DOMESTIC: single dwelling

Current Functions (Enter categories from instructions.) RECREATION AND CULTURE: museum

Goodyear, Miles, Cabin Name of Property Weber Co., UT County and State

7. Description

Architectural Classification

(Enter categories from instructions.) <u>NO STYLE</u>____

Materials: (enter categories from instructions.) Principal exterior materials of the property: <u>WOOD: log</u>

Narrative Description

(Describe the historic and current physical appearance and condition of the property. Describe contributing and noncontributing resources if applicable. Begin with **a summary paragraph** that briefly describes the general characteristics of the property, such as its location, type, style, method of construction, setting, size, and significant features. Indicate whether the property has historic integrity.)

Summary Paragraph

The previously listed Miles Goodyear Cabin (NRIS # 71000866), located in Ogden, Weber County, was moved to a new location at 2104 Lincoln Avenue, a block west of the former location (2148 Grant Avenue). The building was reestablished at the new site and ready for use in December 2012. The Weber Stake Relief Society Building (NRIS #88003438), which was located adjacent to the cabin at the former site was also moved to the current site, still adjacent to the cabin. The former site was undergoing new construction that could have resulted in the demolition of both buildings. Below is a description of the new site and rehabilitation of the building that was part of the move.

Narrative Description

Setting

The new location is slightly larger than the parcel that the building occupied on Grant Avenue, providing a more protected open space—similar to its historic setting. The current landscape area is very similar to the original. It is flat with landscaping of lawn and various shrubs and deciduous trees. The site has some mature trees and has been landscaped appropriately.

Goodyear, Miles, Cabin

Name of Property

Weber Co., UT County and State

Curved concrete and brick-paved walkways provide access (including ADA accessibility) to the various entrances. As it is an urban setting, there is a small asphalt surfaced parking lot nearby. A decorative metal fence surrounds a portion of the property as well. There is a small, brick-paved plaza and walkway from the Relief Society Building/museum (which was also moved to the site to the Miles Goodyear Cabin, and from the parking lot at the rear of the museum to Lincoln street at the front (west).

Building

The Miles Goodyear Cabin was not disassembled, but was moved as a unit, and is now situated adjacent to the Relief Society Building, approximately twenty feet to the south—similar to how it was at the previous site. The primary façade faces north/northwest. Like at the former site, the Cabin has been placed on a new concrete slab facing a brick-paved plaza, with lawn and some shrubs planted at the rear and two side elevations. The cabin was covered by a canopy at the original site, and this was retained and reused on the new site. It is a gabled canopy of heavy lumber construction and an asphalt shingle-covered roof to protect the cabin from weather.

Although the building has been moved to a new site, the setting is very near the appearance of the original before more modern structures had altered the former landscape. Before the cabin was listed on the National Register it had been moved a few times throughout the community, and this aspect is considered part of its history. The Goodyear Cabin retains its historical integrity and will be better a protected, maintained, and utilized building in the community.

Goodyear, Miles, Cabin

Name of Property

Х

8. Statement of Significance

Weber Co., UT County and State

Applicable National Register Criteria

(Mark "x" in one or more boxes for the criteria qualifying the property for National Register listing.)

- A. Property is associated with events that have made a significant contribution to the broad patterns of our history.
 - B. Property is associated with the lives of persons significant in our past.
 - C. Property embodies the distinctive characteristics of a type, period, or method of construction or represents the work of a master, or possesses high artistic values, or represents a significant and distinguishable entity whose components lack individual distinction.
 - D. Property has yielded, or is likely to yield, information important in prehistory or history.

Criteria Considerations

(Mark "x" in all the boxes that apply.)

- A. Owned by a religious institution or used for religious purposes
- X
- B. Removed from its original location
- C
 - C. A birthplace or grave
 - D. A cemetery
 - E. A recon
 - E. A reconstructed building, object, or structure
 - F. A commemorative property
 - G. Less than 50 years old or achieving significance within the past 50 years

Areas of Significance

(Enter categories from instructions.)

Goodyear, Miles, Cabin Name of Property

EXPLORATION/SETTLEMENT

Weber Co., UT County and State

Period of Significance 1845-1850

Significant Dates

1845

Significant Person

(Complete only if Criterion B is marked above.) N/A

Cultural Affiliation

<u>N/A</u>_____

Architect/Builder Unknown

Statement of Significance Summary Paragraph (Provide a summary paragraph that includes level of significance, applicable criteria, justification for the period of significance, and any applicable criteria considerations.)

 Goodyear, Miles, Cabin
 Weber Co., UT

 Name of Property
 County and State

 Narrative Statement of Significance (Provide at least one paragraph for each area of significance.)
 State

9. Major Bibliographical References

Bibliography (Cite the books, articles, and other sources used in preparing this form.)

Previous documentation on file (NPS):

- ____ preliminary determination of individual listing (36 CFR 67) has been requested
- X previously listed in the National Register
- previously determined eligible by the National Register
- _____designated a National Historic Landmark
- recorded by Historic American Buildings Survey #_____
- recorded by Historic American Engineering Record #
- recorded by Historic American Landscape Survey #

Primary location of additional data:

- X State Historic Preservation Office
- ____ Other State agency
- Federal agency
- ____ Local government
- _____ University
- ____ Other
 - Name of repository: _____

Historic Resources Survey Number (if assigned):

Goodyear, Miles, Cabin

Name of Property 10. Geographical Data

Acreage of Property _____0.525 acres

Use either the UTM system or latitude/longitude coordinates

Latitude/Longitude Coordinates

Datum if other than WGS84:______(enter coordinates to 6 decimal places)

1. Latitude: 41.228738°

Longitude: -111.975479°

Or

UTM References

Datum (indicated on USGS map):

NAD 1927 or	NAD 1983	
1. Zone:	Easting:	Northing
2. Zone:	Easting:	Northing
3. Zone:	Easting:	Northing
4. Zone:	Easting :	Northing

Verbal Boundary Description (Describe the boundaries of the property.)

BEGINNING AT THE NORTHWEST CORNER LOT 6, BLOCK 47, PLAT 'A', OGDEN CITY SURVEY, AND RUNNING THENCE SOUTH 89°03'41" EAST ALONG THE NORTH LINE OF SAID LOT 6 A DISTANCE OF 173.12 FEET TO A POINT ON A LINE THAT IS 0.50 FEET PERPENDICULARLY EAST OF A CONCRETE CURB LINE; THENCE SOUTH 01°06'37" WEST ALONG SAID LINE PERPENDICULAR TO AND PARALLEL WITH SAID CURB LINE 135.92 FEET TO A POINT ON A WROUGHT IRON FENCE LINE; THENCE WESTERLY ALONG SAID FENCE LINE THE FOLLOWING (3) COURSES: (1) NORTH 89°16'10" WEST 43.25 FEET, (2) NORTH 84°17'33" WEST 80.61 FEET, (3) NORTH 85°27'54" WEST 49.35 FEET TO A POINT ON THE WESTERLY LINE OF SAID LOT 6; THENCE NORTH 00°57'00" EAST ALONG SAID WESTERLY LINE 126.28 FEET TO THE POINT OF BEGINNING.

Boundary Justification (Explain why the boundaries were selected.)

The boundary is the current tax parcel for the property to where the building was recently moved.

Weber Co., UT County and State

Goodyear, Miles, Cabin Name of Property Weber Co., UT County and State

11. Form Prepared By

name/title:J. Cory Jensen (Utah	SHPO	Staff) and Roo	d Mortensen
organization: _Utah Division of St	ate His	tory	
street & number: 300 S. Rio Grand	le Stree	et	
city or town: Salt Lake City	state:	Utah	zip code: <u>84101</u>
e-mail_coryjensen@utah.gov			
telephone: <u>801/245-7242</u>		-	
date: June 13, 2013		•	

Additional Documentation

Submit the following items with the completed form:

- Maps: A USGS map or equivalent (7.5 or 15 minute series) indicating the property's location.
- Sketch map for historic districts and properties having large acreage or numerous resources. Key all photographs to this map.
- Additional items: (Check with the SHPO, TPO, or FPO for any additional items.)

Goodyear, Miles, Cabin Name of Property Weber Co., UT County and State

Photographs

Submit clear and descriptive photographs. The size of each image must be 1600x1200 pixels (minimum), 3000x2000 preferred, at 300 ppi (pixels per inch) or larger. Key all photographs to the sketch map. Each photograph must be numbered and that number must correspond to the photograph number on the photo log. For simplicity, the name of the photographer, photo date, etc. may be listed once on the photograph log and doesn't need to be labeled on every photograph.

Photo Log

Name of Property: Goodyear, Miles, Cabin

City or Vicinity: Ogden

County: Weber State: Utah

Photographer: Christopher Hansen and Rod Mortensen

Date Photographed: March/April 2013

Description of Photograph(s) and number, include description of view indicating direction of camera:

1 of 5. North elevation of building. Camera facing south.

2 of 5. North and east elevations of building. Camera facing southwest.

3 of 5. South and west elevations of building. Camera facing northeast.

4 of 5. Detail of canopy structure and cabin roof. Camera facing northwest.

5 of 5. Panoramic view of building site. Camera facing northwest.

Paperwork Reduction Act Statement: This information is being collected for applications to the National Register of Historic Places to nominate properties for listing or determine eligibility for listing, to list properties, and to amend existing listings. Response to this request is required to obtain a benefit in accordance with the National Historic Preservation Act, as amended (16 U.S.C.460 et seq.).

Estimated Burden Statement: Public reporting burden for this form is estimated to average 100 hours per response including time for reviewing instructions, gathering and maintaining data, and completing and reviewing the form. Direct comments regarding this burden estimate or any aspect of this form to the Office of Planning and Performance Management. U.S. Dept. of the Interior, 1849 C. Street, NW, Washington, DC.

NPS Form 10-900-a

Section number Map

Ogden, Weber County, Utah

Latitude 41.228738° Longitude - 111.975479°

United States Department of the Interior National Park Service

National Register of Historic Places Continuation Sheet

Page

Goodyear, Miles, Cabin	
Name of Property	
Weber County, Utah	
County and State	

 Weber County, Utan

 County and State

 Name of multiple listing (if applicable)

 12



Sections 9-end page 12

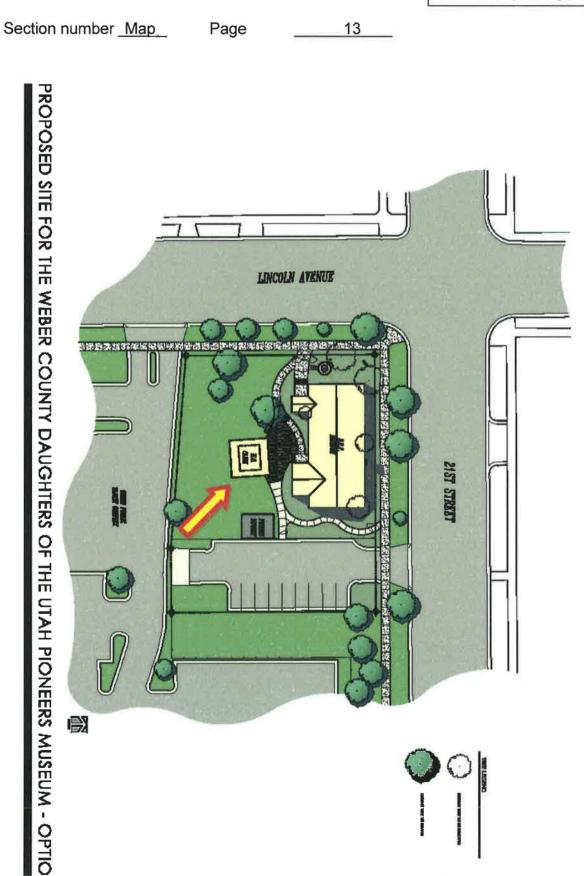
OMB No. 1024-0018

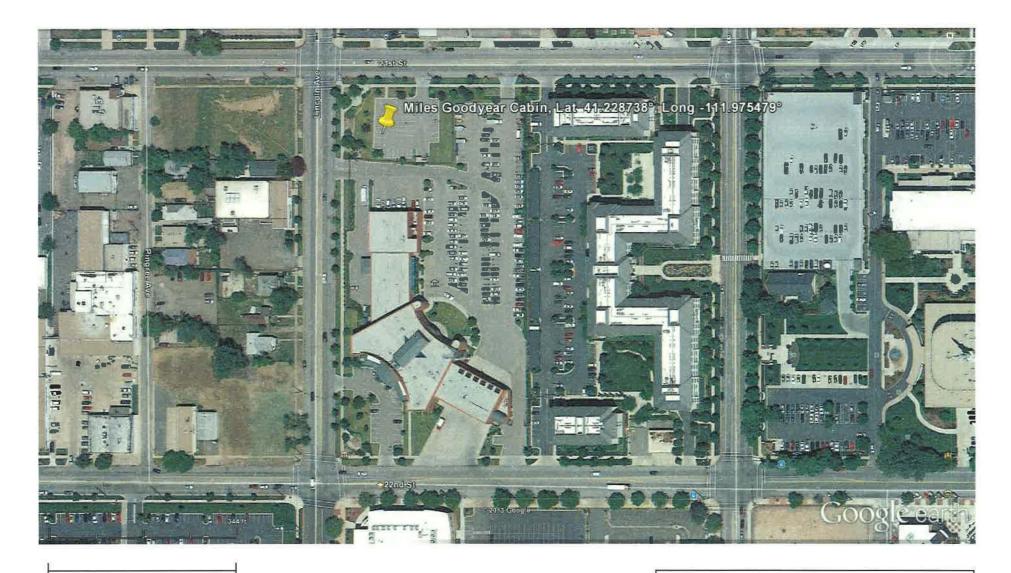
OMB No. 1024-0018

United States Department of the Interior National Park Service

National Register of Historic Places Continuation Sheet

Goodyear, Miles, C	abin
Name of Property	
Weber County, Utah	
County and State	
Name of multiple listi	ng (if applicable)





0 Feet

345 Feet

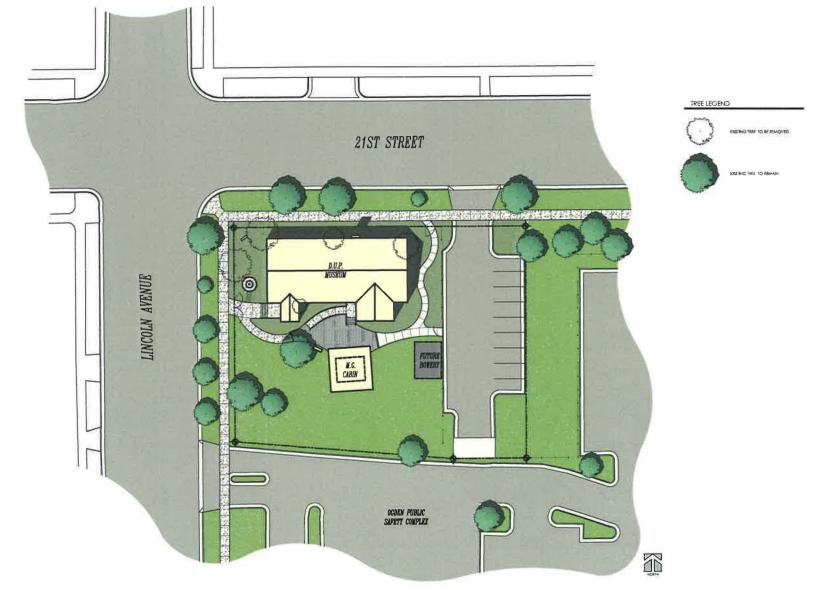


Goodyear, Miles, Cabin

2104 Lincoln Ave

Ogden, Weber County, Utah

Latitude 41.228738° Longitude -111.975479°



PROPOSED SITE FOR THE WEBER COUNTY DAUGHTERS OF THE UTAH PIONEERS MUSEUM - OPTION C











Correspondence

The Correspondence consists of communications from (and possibly to) the nominating authority, notes from the staff of the National Register of Historic Places, and/or other material the National Register of Historic Places received associated with the property.

Correspondence may also include information from other sources, drafts of the nomination, letters of support or objection, memorandums, and ephemera which document the efforts to recognize the property.

W eber 71000866 Miles Goodyear Uta STATE PROPERTY RECEIPT REGISTER NUMBER 71.2.49.000 2/24/71 DATE OF RECEIPT 11/3/20 DATA PAGE NUMBER NO YES V 1 PHOTO (S) PHOTO DESCRIP (S) MAP (S) 2 MAP DESCRIPTION (S) LOGGED ACKNOWLEDGE 11/4/20 RESUBMIT Can't be ramuated both local & national signing must be good - noved Thinks! a shame that "caropy" has to bethere! REVIEW Lev sk HISTORIAN HISTORIAN ARCHITECT Horrible Gampy, but 2 guess The cabin itself is OH Chamber 12/30/20 ASST. KEEPER KEEPER ENTRY elle 2-24-71 ed 1/6/71 al CHIEF, OASP EDITORIAL PROCESSING, EDITOR Date Federal Register Entry 16 Annual Edition Entry Logged 11-3-70-3 Card WORKING NUMBER 11213 RECEIVED NUN 3 1970 NATIONAL REGISTER 61 8 14

FEB 2 4 1971

H30-HR

Hon. Wallace F. Bennett United States Senate Washington, D. C.

Dear Senator Bennett:

We are pleased to inform you that the <u>Miles Goodyear Cabin</u> in Weber County, Utah, has been nominated by the State Liaison Officer appointed by the Governor for the implementation of the National Historic Preservation Program in Utah and has been entered into the National Register of Historic Places. Senator Prank E. Moss and Representative K. Gunn McKay have also been provided with this information. By copy of this letter, the State Liaison Officer, Mr. Milton L. Weilenman, Director, Department of Development Services, 312 State Capitol Building, Salt Lake City, Utah 84102, has likewise been notified. A leaflet explaining the National Register is enclosed.

Sincerely yours,

(Signed)

Director

Enclosure

Entered in the National Register FEB 2 4 1971

cc: Mr. Milton L. Weilenman, Director, Department of Development Services, 312 State Capitol Building, Salt Lake City, Utah 84102

Also notified:

Hon. Frank E. Moss United States Senate Washington, D. C. Hon. K. Gunn McKay House of Representatives Washington, D. C.

Southwest Region 2/23/71

Director, HR

20

H30-HR

FEB 2 4 1971

Mr. Milton L. Weilenman Director Department of Development Services 312 State Capitol Building Salt Lake City, Utah 84102

Dear Mr. Weilenman:

We are pleased to inform you that the <u>Miles Goodyear Cabin in Weber</u> County, Utah, has been placed on the National Register of Historic Places. Senators Frank E. Moss and Wallace F. Bennett and Representative K. Gunn McKay are being informed. A leaflet explaining the National Register is enclosed for the property owner. Please withhold any publicity on this until you have received a carbon copy of the Congressional correspondence.

Sincerely yours,

(Signed)

Director

Enclosure

Entered in the National Register

FEB 2 4 1971

CC: HR

2/23/71

SMarusin:naf

BASIC FILE RETAINED IN HR

3 Mounar 11

FFB 2 4 1971

H30-HR

Mr. Milton L. Weilenman Director Department of Development Services 312 State Capitol Building Salt Lake City, Utah 84102

Dear Mr. Weilenman:

We are pleased to inform you that the Miles Goodyear Cabin in Weber County, Utah, has been placed on the National Register of Historic Places. Senators Frank E. Moss and Wallace F. Bennett and Representative K. Gunn McKay are being informed. A leaflet explaining the National Register is enclosed for the property owner. Please withhold any publicity on this until you have received a carbon copy of the Congressional correspondence.

Sincerely yours,

(Signed)

Director

Enclosure

FFB 2, 4 1971 Entered in the National Register

HR

cc:

2/23/71

SMarusin:naf BASIC FILE RETAINED IN HR

FEB 2 4 1971

HJO-HR

Hon. Wallace F. Bennett United States Senate Washington, D. C.

Dear Senator Bennett:

We are pleased to inform you that the Miles Goodycar Cahin in Weber County, Utah, has been nominated by the State Liaison Officer appointed by the Governor for the implementation of the National Historic Preservation Program in Utah and has been entered into the National Register of Historic Places. Senator Frank E. Moss and Representative K. Gunn McKay have also been provided with this information. By copy of this letter, the State Liaison Officer, Mr. Milton L. Weilenman, Director, Department of Development Services, 312 State Capitol Building, Salt Lake City, Utah 84102, has likewise been notified. A leaflet explaining the National Register is enclosed.

Sincerely yours,

(Signed)

Director

Enclosure

Entered in the National Register

cc: Mr. Milton L. Weilenman, Director, Department of Development Services, 312 State Capitol Building, Salt Lake City, Utah 84102

FEB 2 4 1971

Also notified:

Hon. Frank E. Moss United States Senate Washington, D. C. Hon. K. Gunn McKay House of Representatives Washington, D. C. 57/0/2/20/11

SMarusin:naf

Director, Southwest Region HR 2/23/71

: 00

Christ of Latter-day Saints offered to purchase the land on which the museum and cabin are located and for that purchase price, acquire a new, suitable site for the museum and cabin in cooperation with the city of Ogden. As part of the purchase agreement, the church will pay for a qualified move of the historic buildings to the new site.

Appropriateness of New Setting

The new site is only a block away from the previous location. Even with the move, the cabin is remaining in the same general neighborhood; the new location has the same character and feel with no significant changes in surroundings, making the new site wholly appropriate for the historic cabin. The DUP Museum will maintain its original orientation and remain the same distance from the street, and the Goodyear cabin will remain in the open yard area south of the museum.

Effects of the Move on the Structure

The move and new location will have no significant effect on the integrity of the structure.

Effects of the Move on Archeological or Historic Resources at New Location

There were no archeological or historic resources discovered at the new location. This property had been previously developed by the city of Ogden as public parking and water retention.

Impact on Historical Significance

The Miles Goodyear Cabin is historically, rather than architecturally significant, and has actually been moved several other times in its history before it was listed on the NRHP. The move of the building to a new nearby site should have no impact on its historical significance. The cabin is the only remaining building of the original trading post and resting area known as Fort Buenaventura in Ogden.

The building will be moved one block to the west to a site with a similar setting to its current one. It will be associated with the Weber Stake Relief Society building, as it is now. The setting will be almost exactly the same as in its current location, so the integrity will be retained. It will be placed on a concrete foundation and retain the same elevation. In this regard, the building should still be considered an eligible building for retaining National Register significance.

Please find enclosed current photographs of the properties and a site map describing the proposed move.

The Utah State Historic Preservation Office has followed all the necessary notification and public hearing requirements as spelled out in the regulations 35 CFR 60.14(b)(3). The proposal to move was approved by the Utah State Historic Preservation Officer and Historic Preservation Review Board at its February 16, 2012 meeting.

Thank you for your assistance with this proposal. Should you have any questions please contact Cory Jensen at 801/533-3559, or at coryjensen@utah.gov.

Sincerely,

Wilson Martin Utah State Historic Preservation Officer

Enclosures



State of Utah

GARY R. HERBERT Governor GREG BELL Lieutenant Governor

Department of Community and Culture

JULIE FISHER Executive Director

State History

WILSON G. MARTIN Acting Director



TO:	Carol Shull, Keeper,			
	National Register of Historic Places			
FROM:	Cory Jensen, National Register Coordinator			
	Utah State Historic Preservation Office			

SUBJECT: Request for Approval to Move a National Register of Historic Placeslisted property

The following materials are submitted on this 28th day of 2012, for the request for approval to move the following property, listed on the National Register of Historic Places: Miles Goodyear Cabin (NRIS #71000866)

	_ Explanation of move
3	_ Photographic Prints
2	_ Sketch Map(s)/Figure(s)
	_ Pieces of Correspondence
	_ Other

COMMENTS: Please review

For questions please contact Cory Jensen at 801/533-3559, or coryjensen@utah.gov



UTAH STATE HISTORICAL SOCIETY ANTIQUITIES HISTORIC PRESERVATION RESEARCH CENTER & COLLECTIONS H32(2280)

RECEIVED 2280 APR 1 7 2012 NAT REGISTER OF HIS

Gen 4/15/12

Mr. Wilson Martin State Historic Preservation Officer Utah State History 300 Rio Grande Salt Lake City, UT 84101

Dear Mr. Martin:

Thank you for your correspondence of February 17, 2012, regarding the proposed move of the Miles Goodyear Cabin in the Weber County, Utah.

In accordance with Federal Regulations 36 CFR 60.14(b), the National Register approves the proposed move of the historic Goodyear Cabin. Based on the information in your letter, and in the nomination file, the National Register has determined that the property will not suffer an appreciable loss of integrity as a result of the move. The building's significant features and associations will not be adversely affected by the short move within the Ogden community and there are no known historic resources on the proposed new site. Therefore, the Cabin will remain listed in the National Register during and after the move unless integrity is destroyed.

After the Goodyear Cabin has been relocated and rehabilitated, please provide the National Register with the date of the move, photographs of the building on its new site, a revised map, acreage and verbal boundary description.

Thank you for the opportunity to review the proposed move, and for your interest in maintaining the integrity of the National Register list.

Sincerely,

(Sgc) Paul Lusignan

Paul R. Lusignan Historian National Register of Historic Places National Park Service

bcc: 2280 Loether Basic File Retained In 2280 FNP:PLusignan:OP:04-13-2012:S:/nr/goodyearcabin.mov

Correspondence

associated with the Additional Documentation

UNITED STATES DEPARTMENT OF THE INTERIOR NATIONAL PARK SERVICE

NATIONAL REGISTER OF HISTORIC PLACES EVALUATION/RETURN SHEET

REQUESTED ACTION: ADDITIONAL DOCUMENTATION

PROPERTY Goodyear, Miles, Cabin NAME:

MULTIPLE NAME:

STATE & COUNTY: UTAH, Weber

DATE RECEIVED: 7/12/13 DATE OF PENDING LIST: DATE OF 16TH DAY: DATE OF 45TH DAY: 8/28/13 DATE OF WEEKLY LIST:

REFERENCE NUMBER: 71000866

NOMINATOR: STATE

REASONS FOR REVIEW:

APPEAL: OTHER: REQUEST:	Ν	PDIL:	Ν	LANDSCAPE: PERIOD: SLR DRAFT:	N	LESS THAN 50 YEARS: PROGRAM UNAPPROVED: NATIONAL:		
COMMENT WAIVER: N								
ACCEP	г	RETURN		REJECT		DATE		

ABS TRACT / SUMMARY COMMENTS that the recent move did not adversely affect those qualities for which the Miles Goodyear Cabin was originally listed in the National Register of Historic Places. The property is significant under National Register Criterion A, for illustrating the earliest settlement era in Utah and the lifeways of those early pioneering immigrants. Over the years, the building had been moved several times, thus the building site at the time of listing had already suffered a substantial loss of integrity of setting and location. The building's rarity as a resource and its relocation to a compatible nearby setting largely mitigated the effects of the building's most recent relocation. The building's remaining significant features and associations were not adversely affected by the move. The building meets Criteria Consideration B for moved properties, as the surviving Ogden property most importantly associated with the early nineteenth century settlement of rural Utah.

RECOM. / CRITERIAAccept Appir. Down. tation						
REVIEWER AUL R. LUSIQUAN						
	DATE 8 23 2013					
DOCUMENTATION see attached comments Y/N see attached SLR YN						
If a nomination is returned to t	he nominating authority, the					

nomination is no longer under consideration by the NPS.

Wilson G. Martin State Historic Preservation Officer Utah State Historical Society 300 Rio Grande Salt Lake City, Utah 84101

Dear Mr. Martin,

In accordance with the requirements of the Certified Local Government Program, we have reviewed the proposed National Register nominations listed below and by majority approval of the Historic Preservation Commission of <u>CCAPEN CUTY</u>. We recommend that they be submitted for inclusion in the National Register.

The following nominations were considered and approved:

WEBER STAKE RELief Society Building 2104 LINCOLN Miles Goody HAR Cabin 2104 LINCUIN

Chair of Historic Preservation Commission

Date May 23, 2013

Mayor or County Commission Chair

Date _5/24 ZUB



GARY R. HERBERT Governor

GREG BELL Lieutenant Governor

Julie Fisher Executive Director Department of Heritage & Arts TO:



Brad Westwood Director



Carol Shull, Keeper, National Register of Historic Places

FROM: Cory Jensen, National Register Coordinator Utah State Historic Preservation Office

SUBJECT: National Register Nomination

The following materials are submitted on this 2nd day of July , 2013,

for the nomination of the Goodyear, Miles, Cabin, Amendment

to the National Register of Historic Places:

_____1 Original National Register of Historic Places nomination form

_____ Multiple Property Documentation form

- 5 Photographic Prints
- _____ Supplemental Photographs (prints, photocopies, or image files on CD
- _____1 Gold Archival CD-R w/Image Files & Nomination PDF
- _____1 Original USGS Map(s) or Google/Bing Maps Lat/Long printout
- _____1 ___ Sketch Map(s)/Figure(s)

_____ Pieces of Correspondence

Other

COMMENTS: Please review

For questions please contact Cory Jensen at 801/245-7242, or coryjensen@utah.gov

