Form No. 10-300 REV. (9/77)

UNITED STATES DEPARTMENT OF THE INTERIOR NATIONAL PARK SERVICE

NATIONAL REGISTER OF HISTORIC PLACES **INVENTORY -- NOMINATION FORM**

RECEIVED NOV 2 0 1978

DATE ENTERED

MAR 2 1979

SE	EE INSTRUCTIONS IN HOW T TYPE ALL ENTRIES			NS
1 NAME		A	0 0	
HISTORIC	Historic Resources of C (Partial Inventory: Hi	Columbia Multur	le Kessense U) la
AND/OR COMMO		Storre and Archite	cecurar rropercres	<u>/</u>
			•	
•				ıa
CITY, TOWN	Columbia		CONGRESSIONAL DIS	TRICT
STATE	COTUMDIA	_ VICINITY OF CODE	COUNTY	CODE
J.,,,,	South Carolina	045	Richland	079
3 CLASSIF	ICATION			
CATEGOR	Y OWNERSHIP	STATUS	PRE	SENTUSE
DISTRICT	PUBLIC	X_OCCUPIED	AGRICULTURE	MUSEUM
BUILDING(S)	PRIVATE	XUNOCCUPIED	XCOMMERCIAL	PARK
STRUCTURE	X_вотн	X WORK IN PROGRESS	XEDUCATIONAL	YPRIVATE RESIDENCE
SITE	PUBLIC ACQUISITION	ACCESSIBLE	ENTERTAINMEN	Y
OBJECT	IN PROCESS	YES: RESTRICTED	XGOVERNMENT	SCIENTIFIC
	BEING CONSIDERED	X YES: UNRESTRICTED	INDUSTRIAL	TRANSPORTATION
ltiple Resour		NO	MILITARY	OTHER:
4 OWNER	OF PROPERTY			
NAME	Multiple ownership (se	e individual inve	entory forms)	
STREET & NUMBE	R			
OTTY TOWN			CTATE	
CITY, TOWN		VICINITY OF	STATE	
TI OCA TIVO		VICINITY OF		
LOCATIO	ON OF LEGAL DESCR	RIPTION	•	
COURTHOUSE, REGISTRY OF DEE	DS,ETC. Richland County	Courthouse		
STREET & NUMBE	Corner Sumter a	nd Washington Str	eets	
CITY, TOWN	Columbia		STATE	South Carolina
6 REPRESE	ENTATION IN EXIST	ING SURVEYS		
TÏTLE	See continuation sheet			
DATE				
		FEDERAL	_STATECOUNTYLOCA	AL
DEPOSITORY FOR SURVEY RECORDS	3			
CITY, TOWN	,		STATE	
SURVEY RECORDS	5		STATE	

NATIONAL REGISTER OF HISTORIC PLACES INVENTORY -- NOMINATION FORM

FOR NPS USE ONLY
RECEIVED NOV 2 0 1978

DATE ENTERED MAR 2 1979

CONTINUATION SHEET

ITEM NUMBER

PAGE

6

2

- Columbia's Commercial Heritage: An Inventory and Evaluation of Older

 Commercial Buildings in the City Center. Compiled by Phelps Bultman,

 AIA of Bultman, Coulter, Gasque Associates of Columbia, South Carolina,

 April 1977.
- <u>Urban Design and Historic Preservation for Columbia, South Carolina.</u> Compiled by Lyles, Bissett, Carlise and Wolff, Consultants/Planning-Research-Management Inc. Columbia, South Carolina, March 1974.
- Architectural Survey of Four Historic Districts for the City of Columbia.

 Compiled by Dr. John Bryan of the University of South Carolina (Architectural Historian), Columbia, South Carolina, 1973.
- Historical and Cultural Buildings and Sites List for Columbia, South Carolina.

 Compiled by Dr. Harold Cooledge of Clemson University (Architectural Historian), Columbia, South Carolina, January 3, 1967.
- Inventory of Historic Places in South Carolina. Compiled by South Carolina Department of Archives and History, Columbia, South Carolina, 1973 (update).
- An Inventory and Plan for the Preservation of Historical Properties in the Central Midlands. Compiled by the Central Midlands Regional Planning Council, Columbia, South Carolina, June 1974.



CONDITION

XEXCELLENT XGOOD XEAIR

X_DETERIORATED

__RUINS

CHECK ONE

X_UNALTERED X_ALTERED

CHECK ONE

XORIGINAL SITE

XMOVED DATE_

See Inventory form # 4

DESCRIBE THE PRESENT AND ORIGINAL (IF KNOWN) PHYSICAL APPEARANCE

The mulitple resource nomination for the Historic Resources of Columbia consists of twenty-five individual properties of historic and architectural significance which are located within the city limits of Columbia, South Carolina. Spanning a time period from 1849 to 1940, these twenty-five properties will join a list of 31 individual sites and historic districts in Columbia which are already nominated to or listed in the National Register. Viewed as a unit, the multiple resource properties give a comprehensive view of the historical and architectural development of Columbia. Viewed individually, each of the nominated properties occupies a unique place as a cultural resource of the City of Columbia.

Unlike many major cities in the United States, Columbia did not evolve from spontaneous settlement. Instead, the city was planned specifically to serve as the state capital of South Carolina. The location of Columbia in the middle of the state was selected in 1786 in an effort to resolve the rivalry between the lowcountry and the upcountry. A site for the new capital was chosen on an undulating plateau overlooking the Congaree River, just below the confluence of the Broad and Saluda Rivers. By 1787, the street plan for the town had been laid out in a grid pattern, two miles square, with the north-south axis oriented slightly east of north. No street was to be less than 60 feet in width, and the outer boundary streets and two central cross-axial streets were to be 150 feet in width. Land was set aside in the center of town for governmental buildings, the remaining land being divided into half acre plots which went on sale to the public in September 1786. By 1790, the State House was completed, and the state government formally moved to Columbia.

Since that date, Columbia has continued to be characterized by an orderly plan of broad streets, still dominated by a centrally located State Capitol complex. The Congaree River has remained as the most dominant natural feature of Columbia, serving as an important visual resource of the city as well as being the historic source of much of Columbia's growth and prosperity.

Columbia long ago outgrew its original two-mile square grid and expanded into outlying areas in a pattern of development which lacked the planned symmetry of the historic core of the town. By 1913, the majority of these suburbs had been annexed into Columbia's city limits, thus giving more diversity to the city's visual charater. At present, the majority of the original core of the city is used for commercial, governmental and educational purposes. Residential use is, however, interspersed in the central area of Columbia and is heavily concentrated along the outlying edges of the city. Columbia presently has a population of nearly 112,000 within its city limits, with an additional 188,000 people living in the Greater Columbia area.

Located within the city limits of Columbia are 31 historic resources which are either listed on the National Register or have been nominated to the Register and are awaiting final review in Washington. (See Representation in Existing Surveys: Continuation Sheet). These resources include four historic districts and 27 individual properties. To this core list, this nomination will add 25 additional individual properties which are important resources of Columbia. Drawn from comprehensive surveys, the multiple resource properties represent a variety of types of

Form No. 10-300a (Rev. 10-74)

UNITED STATES DEPARTMENT OF THE INTERIOR NATIONAL PARK SERVICE

NATIONAL REGISTER OF HISTORIC PLACES INVENTORY -- NOMINATION FORM

RECEIVED NOV 2 0 1978

MAR 2 1979

CONTINUATION SHEET

ITEM NUMBER

PAGE

7

6

resources: commercial, residential, religious, educational, and governmental. Added to this variety of types is a wide diversity of styles and periods of architecture which defy an overall generalization. Each individual multiple resource property is indicative of a unique historic and architectural period of Columbia's growth. Each should be judged as part of the city's continuum of development.

Following its origins in the late 18th century, Columbia grew steadily into a major center for transportation and trade in South Carolina. Its location in the center of the state made it a logical point for trade between the two different economies of the upcountry and lowcountry. Thus, very early in its history. Columbia became a diverse city whose physical development would reflect a healthy blend of influences from across the state. Contributing to Columbia's steady physical growth was the city's function as a transportation hub. By 1826 no fewer than ten roads fanned out of Columbia to all regions of the state. decade 1820-1830 saw the development of the Columbia Canal (nominated to the National Register in 1978) as a major impetus to trade. With the coming of the railroad during the 1840s, Columbia had evolved into a mature city and was considered to be one of the most noteworthy capitals in the South. Columbia's early planners envisioned Senate and Assembly Streets as the two principal downtown thoroughfares, intersecting beside the city block where the original State House stood; but physical reasons considerably altered this concept. engineering reasons, the first - and many subsequent - bridges spanning the Congaree were constructed at the foot of Gervais Street. The traffic thus generated bypassed Senate Street, which became a residential area. Activity along Gervais was further stimulated by the fact that the major railways traversing the city, following the natural contours carved by the Congaree, laid their tracks across the western end of the street. Passenger and freight depots, manufacturers, warehouses and wholesalers were located around the tracks, then as now.

Due to its lower elevation, Assembly Street very early became a secondary commercial area which attracted small retail stores, feed stores and a farmer's market. The slightly higher Main Street (then Richardson Street) developed into the city's prime retail area. Several substantial residential sections were also developed in the town which became well known for its broad avenues and tree-lined streets.

During this antebellum era, the Greek Revival style of architecture was one of the most dominant forms in Columbia. Included in this nomination are four examples of this style: the McCord House (Form 1), Zimmerman House, (2), Zimmerman School (3), and the Dovilliers-Manning-Magoffin House (4). Particularly significant as a visual element of Columbia, raised Greek-revival cottages such as the Dovilliers-Manning-Magoffin House were once so prolific in the town that the style became known locally as the "Columbia Cottage."

Form No. 10-300a (Hev. 10-74)

UNITED STATES DEPARTMENT OF THE INTERIOR NATIONAL PARK SERVICE

NATIONAL REGISTER OF HISTORIC PLACES INVENTORY -- NOMINATION FORM

FOR NPS USE ONLY	
RECEIVED NOV 2 0 1978	
DATE ENTERED MAR 8 1979	

CONTINUATION SHEET

ITEM NUMBER 7

PAGE 7

With the coming of the Civil War, Columbia developed into a major Confederate munitions and supply center. On February 17, 1865, Columbia was entered by Federal forces led by General William T. Sherman. In the resulting confusion, approximately one-third of the city was destroyed by fire. Completely destroyed was the entire commercial core of the city on Main (then Richardson) Street. Thus, virtually no pre-1865 commercial structures remain in the central area of Columbia's downtown. With the close of hostilities, the rebuilding process began, borrowing elements from early styles as well as calling on newer forms.

Representative of this era is McDuffies Antiques (5), a small Greek Revival structure built circa 1872 and used during the late 1800s as a black business. Also dating from this period is the Ensor-Keenan House (6), considered to be Columbia's only extant example of a residential version of the Italianate style.

Typical of the rebuilding on Main Street is the Capitol Cafe building (7), a notable example of late 19th century Victorian commercial architecture. Also remaining from this period is the Dunbar Funeral Home (8), one of Columbia's few remaining examples of the Oueen Anne style.

Twelve of the twenty five multiple resource properties were constructed between 1900 and 1921. Typical of an eclectic approach to building design, these structures represent a diversity that was being fostered by Columbia's burgeoning economical life. This diversity is visible in the residential, religious, and commercial structures which remain extant from this period.

Notable examples of the diversity of residential architecture are the Moore-Mann House (9) designed in the Queen Anne style and the more classically dignified Lyles-Gudmundson House (10), designed in 1918 by New York architect James Brite.

The religious architecture of this era runs the gamut from the carefully proportioned twin towers of Ebenezer Lutheran Church (11) to the Bishops Memorial AME Zion Church (12) with its single brick tower and delicate interior detailing and stained glass.

During this era, the diversity of architectural forms produced two notable examples of institutional design. Logan School (13) and Columbia High School (14) were both designed in what was called the "Collegiate Italian Renaissance Style," and both have remained landmarks in the city.

The most vigorous expression of the eclecticism of Columbia's architecture of this period is found in its commercial structures. Here a wide range of architectural styles combine to give Columbia an image of visual diversity. From the



Form No. 10-300a (Hev. 10-74)

UNITED STATES DEPARTMENT OF THE INTERIOR NATIONAL PARK SERVICE

NATIONAL REGISTER OF HISTORIC PLACES INVENTORY -- NOMINATION FORM

FOR NPS USE ONLY

RECEIVEDNOV 20 1978

MAR 2 1979

DATE ENTERED

CONTINUATION SHEET

ITEM NUMBER 7

PAGE 8

sophistication of Frank Milburn's Italian Classic Revival Dispensary Building (15), to the solid commercial sensibility of Hinson Feed and Seed (16), Columbia's commercial architecture reflected the broad range of economic interests in the city. Witness the fine design of the Survey Publishing Company (17), the classic details of the Lever Building (18) and the intricately detailed terra-cotta facade of the Consolidated Building (19). Equally notable from this period is the Barringer Building (20), Columbia's first skyscraper which was designed as a "Georgian Revival skyscraper."

With Columbia's growth came the need for the new United States Courthouse (21), which was designed in 1936 in the Renaissance Revival style and constructed from poured monolithic concrete. The 1930s and 1940s saw more modern designs gain popularity. The stylized natural forms of the Art Deco style are evident in the essentially unaltered front of the S. H. Kress Building (22). While the "depression modern" style was translated into the flat geometric designs of Tapp's Department Store (23), the only major building of this mode remaining on Main Street.

Although a variety of design is most obvious in the city's commercial properties, new design forms also occurred in Columbia's suburban areas. Especially significant in this respect are the 20th century Spanish Mission Revival style Heslep House (24) and the International style Wallace-McGee House (25). Both of these residences are unique structures in Columbia and are therefore an integral part of the city's heritage.

This nomination has sought to identify and recognize those structures which are unique elements of the cultural resource of Columbia. The Kress Building (1934), Tapp's (1940), the U.S. Courthouse (1936), and the Wallace-McGee House (1937) do not meet the fifty-year criteria for nomination. This criteria should be waived for these four buildings, however, because each individual building is of exceptional importance as a cultural resource of Columbia. Each is a Columbia landmark. The Kress Building is an impressive Art Deco building in the city and a key structure on Main Street; the U.S. Courthouse is a notable landmark significant for its Classic Renaissance Revival architecture and its unusual method of building construction; Tapp's is the only important large scale building on Main Street remaining from the "depression modern" era, and the Wallace-McGee House is Columbia's only pure example of the International style of architecture which had such a momentous impact on the visual character of America. Also included within this nomination is the Dovilliers-Manning-Magoffin House, which was moved in 1964 to avoid imminent demolition. This building should be considered eligible for the National Register because it is of exceptional importance as an example of the Greek Revival "Columbia Cottage" and for its historic association with prominent Columbians. These five buildings have been nominated to the National Register because each is a unique and integral part of the evolution of Columbia's history and architecture.

Form No. 10-300a (Rev. 10-74)

UNITED STATES DEPARTMENT OF THE INTERIOR NATIONAL PARK SERVICE

NATIONAL REGISTER OF HISTORIC PLACES INVENTORY -- NOMINATION FORM

FOR NPS USE ONLY

RECEIVEROV 2 0 1978

DATE ENTERED MAR 2- 1979

CONTINUATION SHEET

ITEM NUMBER 7

PAGE G

The twenty five properties included in this nomination are located in a scattered fashion throughout the city limits. The greatest concentration of properties are six commercial structures located on Main Street; however, these structures are too isolated to be grouped together as an historic district. Other than the State Capitol complex, Columbia contains no large scale city parks or open public squares. It also does not have any outstanding natural or visual element which serves as a linkage between the diverse sections of the city.

Urban design plans for the city call for the development of such linkages and park areas. Plans are also underway which would maximize the positive effects of many of the historic resources of the city. National Register listing for the outstanding historic resources of Columbia will hopefully serve as an impetus to the conservation of Columbia's cultural resources.

SURVEY AND PLANNING METHODOLOGY

The first move towards developing a comprehensive preservation plan for the City of Columbia initiated in 1963 when City Council authorized the creation of the Historic and Cultural Buildings Commission. The Commission had the authority to review and approve applications for zoning permits within the three historic districts; also, the Commission was delegated certain limited regulatory powers to delay demolition of significant structures.

Members of the local chapter of the American Institute of Architects contributed the first concrete work toward cataloging and classifying structures of architectural and historic importance. Their study was reinforced in 1963 by a survey prepared by Dr. Harold N. Cooledge, architectural historian, of Clemson University. Authorized by the Columbia City Council, the 1967 Cooledge Report was a visual architectural survey classifying into four categories some 214 sites and structures within a ten block area surrounding the state capitol building. Although it was not a comprehensive survey providing historical documentation for each building surveyed, the study did serve to give architectural definition to a progression of styles and designs in the city by a professional architectural historian. The Cooledge Report became the basis for decisions made by the Historic and Cultural Buildings Commission on actions related to those structures under their purview.

By 1974 the Historic and Cultural Buildings Commission realized that a more efficient and innovative mechanism was needed in solving preservation problems

NATIONAL REGISTER OF HISTORIC PLACES INVENTORY -- NOMINATION FORM

FOR NPS USE ONLY
RECEIVED NOV 2 0 1978

MAR 2 1979

DATE ENTERED

CONTINUATION SHEET

ITEM NUMBER

PAGE 10

and retaining the city's historical character. Statutory limitations had seriously restricted their effectiveness to protect deserving historical structures. Consequently, between 1966 and 1974, more than 30 percent of Columbia's historical properties were demolished.

As a result of this need, the City of Columbia and the South Carolina Department of Archives and History initiated the <u>Columbia Urban Design and Historic Preservation Study</u>. This study advanced sensible preservation aims within a broad framework of needed improvements by unifying urban design elements for the central city.

Basically, the Urban Design Study emphasized and expanded traditional design elements by distinguishing the city's historical character through street beautification improvements that visually link recognized landmarks and special historic districts. The principal recommendation of the study suggested the creation of a Landmarks Commission to serve as an educational, technical, coordinating, and regulatory body for preservation and urban design. In 1975 City Council adopted an ordinance establishing the Columbia Landmarks Commission thereby granting additional regulatory provisions which are directly coordinated with the City Zoning Ordinance.

At the request of the newly formed Commission, Dr. John M. Bryan, professor of art history at the University of South Carolina, conducted a city-wide inventory and evaluation of Columbia's significant structures. The Bryan Study addressed the following criteria:

- (1) the historical significance of events or people associated with each building
- (2) the architectural merit of each structure
- (3) the incidence in the community the relative rarity or the commonplace character of each building
- (4) the historical integrity the amount of alteration or addition
- (5) the effect of any alteration or addition upon the original character
- (6) the contribution to the neighborhood and environmental impact

Realizing that many architectural styles and periods were represented in Columbia's central business district, the city of Columbia and the South Carolina Department of Archives and History funded an inventory and evaluation of older commercial buildings in the city center. In 1977 Columbia's Commercial Heritage, an extensive evaluation of more than 446 buildings, was prepared by Phelps H. Bultman, a Columbia architect and preservationist. The survey and

Form No. 10-300a (Hev. 10-74)

UNITED STATES DEPARTMENT OF THE INTERIOR NATIONAL PARK SERVICE

NATIONAL REGISTER OF HISTORIC PLACES INVENTORY -- NOMINATION FORM

FOR NPS USE ONLY

RECEIVED NOV 2 0 1978

DATE ENTERED MAR 2 1979

CONTINUATION SHEET

ITEM NUMBER

PAGE

7

11

evaluation was accomplished in the following steps:

- (1) the area of the city to be studied was defined
- (2) buildings within the area were identified
- (3) qualifying buildings were individually photographed
- (4) using the photographs, each street front was studied
- (5) survey sheets were designed, on which were entered, known and observed data on each building
- (6) evaluation of architectural merit (and known history) was numerically scored on the evaluation sheet

The commercial survey provided Columbians with a systematic tabulation of all existing commercial structures in the study area old enough to be of potential historic interest. This was the first such tabulation ever undertaken. The study also presented an informed evaluation of the buildings, rating them as objectively as possible in terms of their historic and/or architectural merit, intrinsic or potential. In its second phase, the report will focus on those buildings fronting on Main Street beautification area, and will entail studies, cost analyses and specific recommendations as to facade treatment, restoration or other steps considered necessary and desirable to insure preservation of Columbia's downtown architectural heritage.

In preparation for this multiple resource nomination, information was compiled from the above mentioned surveys of Harold Cooledge, Architect; John M. Bryan, Architectural Historian; and Phelps Bultman, Architect; the Historic Resources of Columbia nomination was also based on statewide and regional ongoing surveys conducted by the professional staff of the South Carolina Department of Archives and History and the Central Midlands Regional Planning Council.

As no comprehensive archeological survey has ever been conducted within the City of Columbia, this multiple resource nomination does not include archeological resources.

PERIOD	AF	REAS OF SIGNIFICANCE CI	HECK AND JUSTIFY BELOW	
—PREHISTORIC —1400-1499 —1500-1599 —1600-1699 —1700-1799 —X1800-1899 —X1900-	_ARCHEOLOGY-PREHISTORIC _ARCHEOLOGY-HISTORIC _AGRICULTURE XARCHITECTURE XART X_COMMERCE _COMMUNICATIONS	COMMUNITY PLANNING CONSERVATION ECONOMICS LEDUCATION ENGINEERING EXPLORATION/SETTLEMENT INDUSTRY INVENTION	LANDSCAPE ARCHITECTURE X_LAW X_LITERATUREMILITARYMUSICPHILOSOPHY X_POLITICS/GOVERNMENT	X_RELIGION _SCIENCE _SCULPTURE X_SOCIAL/HUMANITARIAN _THEATER _TRANSPORTATION _OTHER (SPECIFY)
SPECIFIC DATES		BUILDER/ARC	HITECT	

STATEMENT OF SIGNIFICANCE

The multiple resource nomination for the Historic Resources of Columbia consists of twenty-five individual properties which are of historic and architectural significance to the city of Columbia, state capital of South Carolina. Dating from the time period between 1849 and 1940, these properties join the thirty-one Columbia properties and historic districts already nominated to or listed in the National Register to serve as a visible reminder of the city's varied history. Specifically founded to serve as the state capital, Columbia was intentionally located in the center of the state along the east side of the Congaree River. Its role as the state capital and its central location have historically made Columbia a gathering point for political and economic interests across the state. The cultural resources of the city therefore reflect much of the diversity found in the state. As state capital, Columbia has also served as a focal point for many of the trends and aspirations of South Carolina as a whole. These remain visible in the notable historic and architectural resources which remain extant within the city limits of Columbia.

On March 22, 1786 the General Assembly of South Carolina passed an act establishing a new state capital called Columbia to be located on a plateau on the Congaree River just below the confluence of the Broad and Saluda Rivers. Located directly in the center of the state, Columbia was created in an effort to resolve the rivalry between the small farmers and traders of the upcountry and the large planters and merchant class of the low-country. By 1787 a careful street plan for the new town had been laid out. It consisted of a two-mile square grid of broad avenues with a centrally located state house. In 1790, with the new state house ready for use, the official public records for the state were transferred to Columbia. The town's central location soon made it a logical trading point to exchange furs and agricultural produce from the upcountry for salt, manufactured goods and imported products from the Charleston area.

By 1805 Columbia had grown to the point that it was officially incorporated as a town, with a local government independent of the legislature. With the invention of the cotton gin and the development of the upcountry as a rich cotton farming area, the town became an important cotton retailing center.

During Columbia's early history, it was primarily accessible by land. In 1824 the completion of the Columbia Canal made the Congaree River navigable and permitted large-scale economic shipment of goods to and from the frontier country of Piedmont South Carolina by water. This greatly encouraged the growth of Columbia as the trade center of central South Carolina. With the coming of the railroad during the decade 1840-1850, all earlier forms of transportation became obsolete as Columbia also became a central location for railroad lines.

NATIONAL REGISTER OF HISTORIC PLACES INVENTORY -- NOMINATION FORM

received NOV 2 0 1978

DATE ENTERED MAR 2 1979

CONTINUATION SHEET

ITEM NUMBER

PAGE 37

By 1860, Columbia had a population of 8,052. A mature city, it had developed a distinct life-style dominated by the activities of the state legislature and the educational leadership of the South Carolina College (later University of South Carolina). As state capital, Columbia was the site of many political controversies, especially with the coming of the nullification and secession movements of the 1800s. David J. McCord, builder of the McCord House, was a particularly vocal political activist and editor during the nullification controversy. With the advent of the secession controversy, Columbia became a center for political activities that culminated in South Carolina's secession from the Union in 1860. During the resulting Civil War, Columbia mobilized in support of the Confederacy and was transformed by the development of various military installations, military manufacturies, hospitals, prisoner-of-war camp, and the Confederate Printing Plant. These installations made Columbia a logical military target. On February 17, 1865, Union forces led by General William T. Sherman entered Columbia. In the resulting confusion over one-third of the city burned, and the entire downtown commercial district was destroyed. With the close of the Civil War, Columbia entered an era of rebuilding. During this Reconstruction era, the city felt new influences. Such men as Dr. Joshua Ensor, builder of the Ensor-Keenan House, came from the North to take part in post-war rebuilding. The influence of the newly-freed black population was also seen in the presence of black business people, such as Caroline Alston of the McDuffie's Antiques Building.

As Columbia emerged from the Reconstruction era, it entered a period of gradual growth. Commercial buildings, such as the Capitol Cafe, lined Main Street which was once again the economic center of the city. By 1890 Columbia had a population of 15,353. In 1891 the old Columbia Canal was enlarged and rebuilt to serve as a power source in order to attract industry into the city. As a result, several large textile plants were constructed. W. B. Smith Whaley, builder of Dunbar Funeral Home, was a major figure in the construction of several of these mills.

Although the building of the cotton mills gave a major boost to the city's economy, Columbia still was typified by a diversity of economic interests. The early 1900s were a period of great growth for the city. This was reflected in the building of additional railroads, the appearance of streetcars, electric lights, and paved streets. With the changing face of the city, Columbia began to spread outward and develop its first real suburbs. Witness the Lyles-Gudmundson House of Wales Garden, the Survey Publishing Company of Eau Claire, and Bishops AME Church of the Waverly development. In conjunction with the appearance of Columbia's suburbs came an active period of development in the downtown area. Secondary businesses along Assembly Street began to construct fine commercial structures such as Hinson Feed and Seed Store, while along Main Street the economic prosperity led to the construction of the Lever Building, Consolidated Building and Barringer Building.

NATIONAL REGISTER OF HISTORIC PLACES INVENTORY -- NOMINATION FORM

FOR NPS USE C	NLY		
RECEIVED NO	9 0 1978		
	MAAD	2 1979	
DATE ENTERED		13/3	A Contract

CONTINUATION SHEET

ITEM NUMBER

PAGE

38

In 1925 Columbia had a population of 41,225. By this time Columbia was considered to be a statewide center of hydroelectric power production, trade, manufacturers, education, and transportation. Columbia was the radiating point for more railroads than any other spot in the state and was the hub of the state highway system. It also continued to be the seat of state government.

The Depression saw a lull in Columbia's growth, but as it entered a period of economic recovery, it developed notable new images. Thus, such buildings as Kress, the United States Courthouse, the Heslep House, and the Wallace-McGee House are indicators of the growing visual diversity and experimentation within the city. Perhaps the most central image of this 'new' Columbia is the Tapp's Building. The construction of Tapp's Department Store was a major commercial commitment to downtown Columbia. It's 'Depression Modern' architecture, with its large-scale use of flat geometric lines, reflects Columbia's urge to be 'modern'. Once the symbol of the city's newest image, the Tapp's Building now remains as the only large-scale structure in the downtown area which reflects this 'Depression Modern' image.

Tapp's and the other nominated buildings are already unique reminders from their respective eras. Seen as a group, they help to offer a comprehensive view of the historic and architectural development of Columbia. Individually, each is a unique cultural resource of the city.

ARCHITECTURE

The twenty-five multiple resource properties offer a comprehensive view of the major architectural styles which typify different eras in Columbia's development. Although much of Columbia's architectural heritage has already been lost, these properties remain as some of the best extant representatives of the architectural history of the town. The architectural resources of Columbia are characterized by a wide diversity of periods, styles and materials. The Greek Revival style, typical of ante-bellum Columbia, is seen in the McCord House, Zimmerman House and School and the Dovilliers-Manning-Magoffin House. The Ensor-Keenan House is considered to be Columbia's only extant residence with Italianate influences, and the Capitol Cafe is a unique reminder of the late 19th Century Victorian commercial structures which once lined Main Street. Columbia's architecture during the late 1800s and early 1900s became an eclectic blend of a diverse variety of styles, building materials and design motifs: some of these are reflected in the Queen Anne style of Dunbar Funeral Home and Moore-Mann House, classic Lever Building, and the intricately molded terra-cotta Consolidated Building. An important landmark in the city's architectural development is also seen in Columbia's first skyscraper, the Barringer Building. With the city's continuing growth, other major architectural styles also found their expression in Columbia's buildings. Most notable are the Art Deco style of Kress, the Spanish Mission Revival style of the

NATIONAL REGISTER OF HISTORIC PLACES INVENTORY -- NOMINATION FORM

FOR NPS USE ONLY
RECEIVED NOV 2 0 1978

DATE ENTERED MAR 2 1979

CONTINUATION SHEET

ITEM NUMBER

PAGE

8

39

Heslep House, the 'Depression Modern' style of Tapp's, and the International style of the Wallace-McGee House.

The early architecture of Columbia was largely the work of local craftsmen. With the advent of the twentieth century, established architects came to dominate Columbia's building. Twelve of the twenty-five buildings of this multiple resource nomination can be attributed with certainty to specific architects. Local architects represented are Urquhart & Johnson, Gadsden B. Shand of W. B. Smith Whaley and Co., Sams and Carter, and Charles Wilson, first president of the South Carolina Association of Architects. Outof-state architects also received commissions for Columbia buildings. Frank Milburn, designer of the Dispensary Building, practiced widely in the Southeast, and James Brite of New York designed the Lyles-Gudmundson House. The work of Edward Durrell Stone is also represented in the International style Wallace-McGee House.

ART

During its early history, Columbia's artist community consisted of a small group of portraitists who often taught art in the town's small academies. Eugene Dovilliers, original owner of the Dovillers-Manning-Magoffin House, was one of the few artists living in Columbia before the Civil War.

COMMERCE

From Columbia's early origins as a trading center between upcountry and lowcountry its central location and transportation facilities have made it a major commercial center in the state. In spite of the dominance of the cotton trade in pre-Civil War Columbia, the city's commercial life has always been characterized by a healthy diversification of economic interests. Thus, the retailing and banking institutions of the city appropriately reflect a wide variety of periods, construction materials and styles. Early in its history, Columbia's commercial areas became divided between the prime retail companies of Main Street and the secondary businesses and warehouses of the Assembly Street area. The solid commercial character of such structures as Hinson Feed and Seed Store reflect the commercial structures of the Assembly Street area. The downtown area of Main Street has historically always served as the commercial center of Columbia Here Columbia's economic diversity is reflected in such structures as the Capitol Cafe, Lever Building, Consolidated Building, Barringer Building, Kress Building and Tapp's Department Store.

EDUCATION

By 1801, with the founding of the South Carolina College, Columbia became a major educational center for South Carolina. The early history of the city leaves full accounts of the many schools and academies that offered educational services on the lower levels. The Zimmerman House and School were built circa 1848 by German immigrant

NATIONAL REGISTER OF HISTORIC PLACES INVENTORY -- NOMINATION FORM

FOR NPS USE ONLY
RECEIVED ONLY
MAR 2 1979
DATE ENTERED

CONTINUATION SHEET

ITEM NUMBER

PAGE

8

40

Charles Zimmerman to serve as one such 'Female Academy'. Eugene Dovilliers, original owner of the Dovilliers-Manning-Magoffin House, was both an artist and a teacher of the Barhamville Academy in Columbia. In 1910, the General Assembly of South Carolina passed legislation which provided for funds on a matching basis for the construction of new schools in the state; Logan School and Columbia High School were both early results of this action. The technical aspects of educational services in Columbia can be seen in the Lever Building which was used in the 1920s by Draughon's Practical Business College.

LITERATURE

Louisa Cheves McCord, builder of the McCord House, was a notable woman author of the pre-Civil War era. A regular contributor to both the <u>Southern Quarterly Review</u> and <u>DeBow's Review</u>, Mrs. McCord wrote many political and economic essays, as well as poetry and drama.

Louisa McCord's husband, David James McCord, was editor of the <u>Statutes at Large of South Carolina</u> and was also the editor of the <u>Telescope</u>, a leading newspaper which was politically active in supporting the nullification controversy.

POLITICS/GOVERNMENT/LAW

One of Columbia's earliest structures associated with Columbia's political life is the McCord House. David J. McCord, builder of the McCord House, was a prominent lawyer, editor and political activist in support of the nullification movement of the late 1820s-1830s. McCord also served as both a state legislator and as intendant (mayor) of Columbia.

Another structure associated with the city's governmental life is the Survey Publishing Company Building. From 1928 to 1955 this building served as a town hall for Eau Claire, an early suburb of Columbia which was incorporated into the city limits.

Obviously of key significance is the United States Courthouse. Since its construction in 1936, this structure has housed the United States District Court and the offices of the United States District Attorney.

RELIGION

The diverse character of the city of Columbia has traditionally been reflected in its religious structures. The Ebenezer Lutheran Chapel, a notable example of early 20th Century religious architecture, is located on the site of the oldest Lutheran Church in Columbia. The Lutheran religion played a significant role in Columbia's development. In 1911, the Lutheran Seminary moved to Columbia where it purchased a portion of the Ensor-Keenan Estate to establish a permanent campus. In conjunction with this, the Survey Publishing Company Building was constructed in 1912 to house the

NATIONAL REGISTER OF HISTORIC PLACES INVENTORY -- NOMINATION FORM

FOR NPS USE ONLY
NOV 2 0 1978
RECEIVED

MAR 2 1979

CONTINUATION SHEET

ITEM NUMBER

PAGE

41

American Lutheran Survey, a nationally distributed weekly publication addressing Lutheran concerns.

For many years, a Presbyterian Seminary was also located in Columbia. James Woodrow, a professor at the seminary, was a prominent figure in the development of Presbyterian religious education and dogma. Bishops Memorial AME Zion Church was originally constructed as a memorial to James Woodrow and named Woodrow Memorial Presbyterian Church.

HUMANITARIAN

During the Civil War, Columbia became the site of various military installations, notably hospitals. Louisa Cheves McCord of the McCord House served as nursing director of the main Confederate Hospital located adjacent to her home in the South Carolina College. The McCord House was also used as a hospital itself, and it was the central depot in Columbia where local people brought food for the hospital.

SOCIAL

Columbia, as state capital, served as a focus for many statewide trends dealing with social problems. Notable among these trends was the push towards control of alcohol consumption. In 1895, partly in answer to the prohibition movement, South Carolina adopted an unusual system for regulating liquor sales. This system was called the Dispensary System, and its consisted of a state monopoly on liquor sales. The system was operated out of Columbia. The Dispensary Building, its main office, is an important reminder of this approach to alcohol control.

PRESERVATION ACTIVITIES IN COLUMBIA

At this time, preservation and restoration activities fall into several categories. With assisting support from county and city, the Historic Columbia Foundation operates four house museums within the city limits of Columbia. These properties owned by the Richland County Historic Preservation Commission, are all on the National Register of Historic Places. In addition to helping support these museums, Columbia City Government also takes an ongoing role in citywide preservation activities. Having sponsored the architectural surveys of Dr. Harold Cooledge in 1967 and Dr. John Bryan in 1975, the city replaced its Old Historic and Cultural Commission with a stronger Columbia Landmarks Commission. This serves as an educational and regulatory body for preservation and urban design. In conjunction with the South Carolina Department of Archives and History, the City of Columbia has sponsored three studies and plans dealing with its central city preservation problems - Urban Design and Historic Preservation in Columbia, Columbia's Commercial Heritage, and Columbia Commercial Building Study, as well as a special Columbia Canal Study. In the last several years, the Columbia Landmarks Commission has been

NATIONAL REGISTER OF HISTORIC PLACES INVENTORY -- NOMINATION FORM

FOR NPS USE O	NLY	Market State
RECEIVED NOV	5 0 1978	
	MADa	
DATE ENTERED	MAR 2	19/9

CONTINUATION SHEET

ITEM NUMBER 8

PAGE

42

working with the city's Department of Community Development on programs offering incentives to property owners. The Columbia City Council has also recently adopted a Columbia Facade Ordinance providing matching grants to downtown property owners for renovation of storefronts. Partially as a result of these activities, private investments have begun to take a lead in preservation and restoration activities within the city.

Although city programs have tried to take into account Columbia's historic resources, no overall implementation plan for preservation, rehabilitation, and use has been developed, although two challenge grants for the central city area were submitted to Interior in October 1978. It is anticipated that National Register status will provide further impetus to the development of such a plan.

This multiple resource nomination consists of twenty-five individual properties which are located within the city limits and are of historic and architectural significance; no archeological resources are included because there is no comprehensive archeological survey for this area. These twenty-five properties will join the thirty-one Columbia properties already nominated or listed in the National Register.

No historic districts have been included within this multiple resource nomination. This is due to the scattered location of the twenty-five nominated properties. The greatest concentration of these buildings is in the downtown area. Their scattered location and the preponderance of non-conforming structures have made a downtown historic district unfeasible.

We plan to expand Columbia's Multiple Resource Nomination with the addition of both historic districts and individual properties as additional research, new judgments, and the increasing age of more recent structures make more resources eligible for listing in the National Register. Abolishment of the disincentives of the Tax Reform Act will also result in additional nominations of properties whose owners are presently opposed.

9 MAJOR BIBLIOGRAPHICAL REFERENCES

ARTICLES

Bunchstead, Karin. "Wales Garden Retains Mood of Old South". The Columbia Record, May 12, 1977.

					continued	G • • • •
10 GEOGRA	APHICAL DATA					
		<u>See individu</u> a	1 inventory	forms		
QUADRANGL UTM REFE				QUADRANGLE S	CALE	
A L ZONE E C L		IING	B ZONE EA	ASTING I	NORTHING	1
EL	لبا ليبليل	<u>i </u>	FLL L	السلالا		
GL			н			1
VERBAL BO	JNDARY DESCRIPTION					 -
The	incorporated city 1	imits of Colu	mbia, South	Carolina		
LIST A	LL STATES AND COUNTIE	S FOR PROPERTIES	OVERLAPPING	STATE OR COUNT	Y BOUNDARIES	-
STATE		CODE	COUNTY	•	CODE	:
STATE		CODE	COUNTY		CODE	
NAME / TITLE ORGANIZATION	Julie Burr, Kappy Historic Preserva South Carolina De	tion Division		DATE		ds il
STREET & NUMBE	·			TELEPHON		
CITY OR TOWN	Columbia			STATE	South Caro	lina
12 STATE H	IISTORIC PRESI	ERVATION	OFFICER (CERTIFICA	TION	·
	THE EVALUATED SIG	SNIFICANCE OF TH	IS PROPERTY W	THIN THE STATE I	S:	
N.A	ATIONAL	STATE_	_Χ_	LOCAL		
hereby nominate	State Historic Preservation this property for inclusion dures set forth by the Natio	in the National Regi				
STATE HISTORIC	PRESERVATION OFFICER SIGNA	ATURE /			· · · · · · · · · · · · · · · · · · ·	
TITLE	Charles E. Lee State Historic Pr	eservation Of	ficer.	DATE	20v. 8	1978
FOR NPS USE ONL I HEREBY CER	Y TIFY THAT THIS PROPERT	Y IS INCLUDED IN	THE NATIONAL P		3.7.4	9
KEERER	F THE NATIONAL PERISTS	KUZU-	<u> </u>	DATE	101/2	
ATTEST:	REGISTRATION /	na		DATE	74173	

NATIONAL REGISTER OF HISTORIC PLACES INVENTORY -- NOMINATION FORM

FOR NPS USE ONLY
RECEIVED NOV 2 0 1978

DATE ENTERED MAR 2 1979

CONTINUATION SHEET

ITEM NUMBER 9 PAGE

43

"Bus Terminal is to offer modern setup". August 27, 1939. State.

Carson, Ruth. "What's a Garden For?". Collier's. April 11, 1936.

"Death Claims Dr. Magoffin, Noted Scholar". State. November 14, 1942.

"Elaborate New Tapp's Department Store to Open its Doors Tomorrow". <u>The State</u>. April 14, 1940.

Flynn, John T. "A Good Place to Live". Collier's. March 28, 1936.

"From Out of the Past: Hardaway Gets Bridge Contract". <u>Carolina Highways</u>. March 1974.

The Literary Digest. "Going Modern-Within Reason". April 11, 1936.

"Main Street History". The State and the Columbia Record. November 3 and 4, 1977, p. 15.

Palmetto Building advertisement. State. November 9, 1913.

"Palmetto Bank Stock Doubled". The State: Columbia, S.C. November 14, 1913.

"Permission Granted to Greyhound". State. December 28, 1938.

Ray, Marie Beynon. "Night Life at Home". Collier's. April 25, 1936.

"Reconstruction of Ebenezer Lutheran Church". The State. 15 October 1900.

Columbia Record. September 27, 1937, p. 8.

<u>State</u>. November 9, 1913; November 11, 1913; November 15, 1913.

Stockton, Robert P. "Carolina Landmark". <u>The State</u>. Jamuary 1, 1978; November 13, 1977; March 26, 1978; December 18, 1977; February 5, 1978.

Thompson, Helen G. "Home is Like This". Collier's. May 16, 1936.

B00KS

Annual Reports of the Public Schools. Columbia, S.C.: The State Company, 1910-11, 1912-13, 1914-15.

Bennett, Susan Smythe. "The Cheves Family of South Carolina." <u>South Carolina</u>

NATIONAL REGISTER OF HISTORIC PLACES INVENTORY -- NOMINATION FORM

FOR NPS USE ONLY
RECEIVED NOV 2 0 1978
DATE ENTERED MAR 3 1979

CONTINUATION SHEET

ITEM NUMBER 9

44

PAGE

Historical Magazine. Vol. XXXV (October 1934), pp. 143-151.

- Bennett, Susan Smythe. "The McCords of McCord's Ferry." South Carolina Historical Magazine. Vol. XXXIV (October 1933), pp. 188-192.
- Bilodeau, Francis W. and Tobias, Mrs. Thomas J., compilers and editors, Art in South Carolina 1670-1970, Charleston, S.C.: The S. C. Tricentennial Commission, 1970.
- Bultman, Coulter, Gasque Associates, Architects and Engineers. Columbia Commercial Heritage: An Inventory and Evaluation of Older Commercial Buildings in the City Center, April 1977.
- Burleigh, Manferd and Adams, Charles M., editors, <u>Modern Bus Terminals and Post Houses</u>. Ypsilanti, Michigan: University Lithoprinters, 1941. p. 27-30.
- Chesnut, Mary Boykin. A Diary from Dixie. Boston: Houghton Miffin Co.
- City Directories 1913; 1895; 1917; 1881; 1920; 1921; 1923; 1859; 1907-08; 1908-09.
- The Columbia Art Association, 1915-1975, The Columbia Museum of Art 1950-1975: A History, A publication of the Columbia Museums of Art and Science, March 23, 1975.
- Columbia Commercial, Manufacturing and Mechanical Gazette, Columbia, S.C.: Charles A. Calvo, Jr., 1880.
- Columbia, South Carolina: Chronicles and Comments, 1786-1913. Published by the Columbia Chamber of Commerce, 1913.
- Columbia Unlimited. Published by Columbia Chamber of Commerce, 1925.
- R.L. Bryan Co. Glimpses of Columbia, South Carolina. Columbia, S.C: R.L. Bryan Co., 1903.
- Hemphill, J. C. Men of Mark in South Carolina, Vol. I. Washington, D.C.: Men of Mark Publishing Co., 1907, pp. 333-336. "Edwin Wales Robertson."
- Industrial Department of the Seaboard Air Line Railway Mercantile and Industrial Review. 1908.
- Graydon, Nell S. <u>Tales of Columbia</u>. Columbia, S.C.: R.L. Bryan Co., 1964.
- Hall, William S., M.D. "Joshua Fulton Ensor, M.D." In <u>The Recorder</u>. Columbia Medical Society of Richland County, XXXII, No. 1 (January 1968).

NATIONAL REGISTER OF HISTORIC PLACES INVENTORY -- NOMINATION FORM

FOR NPS USE ONLY NOV 2 0 1978
RECEIVED MAR 2 1979

CONTINUATION SHEET

. ITEM NUMBER 9 PAGE 45

- Hennig, Helen Kohn, editor. <u>Columbia Capital City of South Carolina</u>, 1786-1936. Columbia, S.C.: The Columbia Sesqui-Centennial Commission, 1936.
- Hennig, Helen Kohn. Great South Carolinians of a Later Date. Chapel Hill: University of North Carolina Press, 1949. "James Woodrow", pp. 180-195.
- Hubbell, Jay B. The South in American Literature 1607-1900. Duke University Press, 1954.
- Huff, Archie V. <u>Langdon Cheves of South Carolina</u>. Columbia, S.C.: University of South Carolina Press, 1977.
- Kline, W. S., illustrator and compiler, <u>Columbia</u>, the <u>Capital City of South Carolina</u>. Columbia, S.C.: R.L. Bryan Co., 1904.
- Lofton, Paul Stroman, Jr., <u>A Social and Economic History of Columbia, South Carolina, During the Great Depression, 1929-1940</u>. Unpublished Ph.D. dissertation. University of Texas, Austin, 1977.
- Mercantile and Industrial Review of Columbia and Richland County, S.C. n.d. (1908 map on end page) Issued by the industrial department of the Seaboard Air Line Railway.
- O'Neal, John Belton. <u>Biographical Sketches of the Bench and Bar of South Carolina</u>. Vol. II. Charleston, S.C.: S.G. Courtnay & Co., 1859.
- A Proclamation with Illustrated Views of Columbia, the Capital City of South Carolina. Illustrated by the Walker Proclaiming Company, 1913.
- Progressive Columbia. Charleston, S.C.: Daggett Publishing Co., 1900.
- Scott, Edwin J. Random Recollections of a Long Life, 1860 to 1876. Columbia, 1884.
- Simons, Jane Kealhofer. A Guide to Columbia, South Carolina's Capital City. Columbia, S.C.: R.L. Bryan Co., 1939.
- Snowden, Yates. <u>History of South Carolina Vol. II</u>. Chicago: Lewis Publishing Company, 1920.
- The South Carolina State Gazetteer and Business Directory for 1880-81. Charleston, S.C.: R.A. Smith, 1880.
- Thompson, Ernest Trice. <u>Presbyterians in the South, Volume II, 1861-1890</u>. Richmond, Va.: John Knox Press, 1973, pp. 368-490.

NATIONAL REGISTER OF HISTORIC PLACES INVENTORY -- NOMINATION FORM

FOR NPS USE ONLY

RECEIVED NOV 2 0 1976

DATE ENTERED MAR 2 1979

CONTINUATION SHEET

. ITEM NUMBER

PAGE

46

- Wallace, D.D. <u>History of S.C. Biographical Volume</u>. N.Y.: American Historical Society, Inc., 1937, p. 992. "H. Gordon Kenna".
- Wauchope, George. Writers of South Carolina. Columbia, S.C.: The State Co., 1910. pp. 269, 270.
- Who Was Who in America, Volume II 1943-1950. Chicago" The A. N. Marquis Co., 1950, p. 341. "Ralph Van Deman Magoffin".
- Williams, James Franklin. Old and New Columbia. Columbia, S.C.: Epworth Orphanage Press, 1929.
- Withey, Henry F. & Elise Rathburn. Biographical Dictionary of American Architects (Deceased). Los Angeles, Calif.: New Age Publishing Co., 1956, p. 21.
- Woodrow, Marion W., editor. <u>Dr. James Woodrow as seen by his Friends</u>. Part I. Columbia, S.C.: R. L. Bryan Company, 1909.

MANUSCRIPTS AND INTERVIEWS

- Bolick, Paulwyn. "Walton Harlowe Greever" Unpublished thesis Lutheran Theological Seminary. Columbia, S.C. 1960.
- Bryan, Ivy Sumaydeng. "An Examination and Comparison of the Palmetto Building, the Barringer Building and the Consolidated Building" Unpublished paper, University of South Carolina.
- Bryan, John. "Wallace-McGee House" Survey for Landmarks Commission.
- Dovilliers, Eugene. Artist's File at Caroliniana Library.
- Will of Eugene A. Dovilliers, Nov. 17, 1887. Richland County Probate Court Records.
- Ebenezer Lutheran Church Council Minutes. 1899-1900. Manuscript located at South Carolina Synod Offices, Richland Street, Columbia.
- Edmonds, Marion. Survey and Evaluation. The Consolidated Building. (Unpublished paper written for History 792, U.S.C. Spring 1977.)
- Faulkner, Ronnie W. "Historic Survey of the Zimmerman House, 1332 Pickens Street, Columbia, S.C." May 1977. (Typewritten)
- Personal interview with Mr. W. J. Gooding, August 10, 1978. Columbia, S.C.

NATIONAL REGISTER OF HISTORIC PLACES INVENTORY -- NOMINATION FORM

FOR NPS USE ONLY
RECEIVED NOV 2 0 1978
DATE ENTERED MAR 2 1979

CONTINUATION SHEET

ITEM NUMBER

PAGE

9

47

- Fraser, Jessie M. "Louisa McCord". Unpublished manuscript. MA Thesis for University of South Carolina. June 11, 1919. South Caroliniana Library, Columbia, S.C.
- Graydon, Augustus T. Letter to Mr. William Fulmer, August 23, 1976.
- Johnson, Stuart. "Building Evaluation: Eckerd's Drugs". Unpublished paper by History 792, U.S.C.
- Personal interview with James Kitchens, Barringer Building, August 18, 1978.
- Papers of Mrs. J.B.S. Lyles: cost breakdown for construction of house, November 1916-December 1921.
- Payne, Mabel B. "Dovilliers-Manning-Magoffin House". Unpublished paper, April 3, 1964
- Powell, Carolyn. <u>Logan School</u> (Unpublished paper written for History 792, U.S.C., Spring 1977).
- Rubalcava, Richard C. "Historic Evaluation of the Eau Claire Town Hall-Lutheran Survey Building, Columbia, S.C." Unpublished paper for History 792, U.S.C.
- Smythe, Louisa McCord. "For Old Lang Syne". 1900. Manuscript located at South Caroliniana Library, Columbia, S.C.
- Sumner, Cheryl. Survey of the Wallace-McGee House. (Unpublished paper written for History 792, U.S.C., Spring 1977)
- Sumwalt, Elizabeth L. "McKay House, Historic Building Survey". Unpublished paper for History. U.S.C., Spring 1976.
- Interview with Henry Thomas, Palmetto Compress Warehouse, August 8, 1978.
- "United States Courthouse, Columbia, South Carolina: Architectural and Historical Inventory". GSA Determination of Eligibility, August 1977.

Form No. 10-300 (Rev. 10-74)

UNITED STATES DEPARTMENT OF THE INTERIOR NATIONAL PARK SERVICE

NATIONAL REGISTER OF HISTORIC PLACES INVENTORY -- NOMINATION FORM

FOR NPS USE ONLY
JUL 1 0 1979

RECEIVED

DATE ENTERED

AUG 28 1979

III DILI				
		O COMPLETE NATION COMPLETE APPLICAB		S
NAME C	Runher Walt	ich Ricard D	wallarted In	west on Tied
His	toric Resources of	Columbia: Supplem	ent I	!
(Pa	rtial Inventory: 1	listoric and Archit	ectural Properties	5)
AND/OR COMMON			•	
LOCATION				
STREET & NUMBER T	he city limits of (Columbia, South Car	-	uation sheet)
CITY, TOWN	· · · · · · · · · · · · · · · · · · ·	·	NOT FOR PUBLICATION CONGRESSIONAL DISTR	RICT
Col	umbia	VICINITY OF	#2	
STATE		CODE	COUNTY	CODE
	th Carolina	045	Richland Richland	079
CLASSIFICAT	TION			
CATEGORY	OWNERSHIP	STATUS	PRES	ENT USE
DISTRICT	PUBLIC	X_OCCUPIED	AGRICULTURE	MUSEUM
BUILDING(S)	PRIVATE	X_UNOCCUPIED	X COMMERCIAL	PARK
STRUCTURE X	вотн	X_WORK IN PROGRESS	X _{EDUCATIONAL}	PRIVATE RESIDEN
SITE	PUBLIC ACQUISITION	ACCESSIBLE	ENTERTAINMENT	XRELIGIOUS
	IN PROCESS	X_YES: RESTRICTED	$oldsymbol{X}$ government	SCIENTIFIC
iple Resource $_$	BEING CONSIDERED	X_YES: UNRESTRICTED	INDUSTRIAL	TRANSPORTATION
		NO	MILITARY	OTHER:
OWNER OF P	ROPERTY			
NAME Mult	tiple ownership (se	e individual invent	tory forms)	
STREET & NUMBER				
CITY, TOWN	·		STATE	
3.11, 13.11.1	Ministrative No.	VICINITY OF	55	
LOCATION O	F LEGAL DESCR	IPTION		
COURTHOUSE, REGISTRY OF DEEDS,ETC.	Richland County C	ourthouse		
STREET & NUMBER	Corner Sumter and	Washington Streets	3	
CITY, TOWN			STATE	
	Columbia		Sou	th Carolina
REPRESENTA	TION IN EXIST	ING SURVEYS		
TITLE	Inventory of Hist	oric Places in Sout	th Carolina	
DATE	1979 (update)	FEDERAL X	STATECOUNTYLOCAL	
DEPOSITORY FOR SURVEY RECORDS	South Carolina De	partment of Archive	es and History	
CITY, TOWN	Columbia		STATE	th Canalina
	אַין עוווע (מ		Sou	th Carolina

9 MAJOR BI	BLIOGRAPHI	CAL REFER	ENCES			
Anderson, H <u>A Soci</u>	. George. <u>Luthe</u> al History: The	ranism in the Hagus: Mouton	Southeaster & Co., 1969	rn United Stat 9.	es; 1860-1	<u>1886;</u>
Bachman, Ca	therine L. <u>John</u> an Church. Charl	Backman, D.D	., L.H.D., I	Ph. D., the Pa	stor of St	t. John's
Lu che)	an charen, char	escon, Marker		793WC11 00., 1	co.	ontinued
10 GEOGRAP ACREAGE OF NOM UTM REFERENCES	PHICAL DATA MINATED PROPERTY Sees S	individual i	nyentory for	rm.		
ZONE EAS C VERBAL BOUN	TING NORTH	IING	B ZONE E	ASTING N	IORTHING	<u> </u>
The incorp	orated cîty limî	ts of Columbia	a, South Car	rolina		
	·					
LIST ALL	STATES AND COUNTIE	S FOR PROPERTIES	OVERLAPPING	STATE OR COUNTY	BOUNDARIE	S
STATE		CODE	COUNTY		CO	DE T
STATE		CODE	COUNTY		CO	DE
11 FORM PRI	EPARED BY		Nancy Fore	Central Midla	nds Pogior	
NAME / TITLE	Julie Burr	2	naticy tox,	Planning Coun		10.1 a
ORGANIZATION	South Carolina	Department of	Archives &	DATE History	May 1, 19)79
STREET & NUMBER	Post Office Box	11,669, Capit	tol Station	TELEPHON	(803) 758	3-5816
CITY OR TOWN	Columbia			STATE	South Car	rolina
12 STATE HIS	STORIC PRESI					•
NATI	THE EVALUATED SIG	GNIFICANCE OF TH STATE_		ITHIN THE STATE IS LOCAL		
hereby nominate thi criteria and procedu	tate Historic Preservation is property for inclusion res set forth by the Nation	in the National Regi nal Park Service.				
TITLE	Charles E. Lee State Historic)fficer	DATE	5/23/	79
FOR NPS USE ONLY				36 177		

UNITED STATES DEPARTMENT OF THE INTERIOR HERITAGE CONSERVATION AND RECREATION SERVICE

FOR HCRS USE ONLY JUL 1 0 1979 RECEIVED AUG 28 1979

NATIONAL REGISTER OF HISTORIC PLACES INVENTORY -- NOMINATION FORM

CONTINUATION SHEET

ITEM NUMBER

PAGE

1

DATE ENTERED

Bernheim, G.D. History of the German Settlements and of the Lutheran Church in North and South America. Philadelphia; Lutheran Book Store, 1872.

Boinest, Thaddeus Street. "Diary, 1848-49." MS. in LTSS Library.

Carivile, James B. Reminiscences of Newberry Embracing Important Occurances, Brief Biographies of Prominent Citizens and Historical Sketches of Prominent Churches, to Which is Appended an Historical Account of Newberry College. Charleston: Walker, Evans and Cogswell Co., 1890.

Graydon, Nell. Tales of Columbia. Columbia: R.L. Bryan Co., 1964.

Hahn, Stephen S. "Lexington's Theological Library, 1832-1859," South Carolina Magazine. Vol. 80. No. 1. January, 1979.

Hazelius, Ernest Lewis. History of the American Lutheran Church from its Commencement in the Year 1685 to the Year 1842. Zanesville, Ohio: Edwin C. Church, 1846.

Hennig, Helen Kohn, Ed. <u>Columbia Capital of South Carolina 1786-1936</u>. Columbia: R.L. Bryan Company, 1936.

Lutheran Church Quarterly. Gettysburg, Pa. January, 1931.

Lutheran Church Visitor. Columbia, S.C., March 12, 1911.

Lutheran Theological Southern Seminary Supplement to the Catalogue. Columbia, 1978.

Minutes of the Evangelical Lutheran Synod of South Carolina and Adjacent States, 1824-1860, Columbia, S.C., LTSS Library Archives.

O'Neal, John Belton and Chapman, John A. The Annals of Newberry, Historical Biographical and Anecd tal, Newberry, S.C.: Aull and Houseal, 1892.

Salley, A.S. The History of Orangeburg County, South Carolina from Its Settlement to the End of the Revolution. Orangeburg: R. Lewis Berry, 1968.

S.C. Department of Archives and History. Unpublished List for Columbia, S.C. Multiple Resource District. 1978.

S.C. Synod of the Lutheran Church in America. History of Synod Committee. A History of the Lutheran Church in South Carolina. Columbia, S.C.: R.L. Bryan Co. 1971.

"Theological Seminary, Synod of South Carolina and Adjacent States. Proceedings of the Board of Directors. Nov. 27, 1832-May 3rd, 1878." MS. in LTSS Library.

UNITED STATES DEPARTMENT OF THE INTERIOR HERITAGE CONSERVATION AND RECREATION SERVICE

NATIONAL REGISTER OF HISTORIC PLACES INVENTORY -- NOMINATION FORM

FOR HCRS USE ONLY

RECEIVED JUL 1 0 1979

DATE ENTERED 2 8 1973

CONTINUATION SHEET

ITEM NUMBER

9

PAGE 2

The State Newspaper, Jan. 11, March 12, Oct. 5, 1911; March 21, 1936; November 12, 1978.

- Voight, Andrew G. "The Centenary of the Southern Seminary." The Lutheran Church Quarterly, IV:1. January, 1931.
- Voight, Gilbert P. The German and German-Swiss Element in South Carolina, 1732-1752. Columbia: University of South Carolina Bulletin 113. Sept., 1922.
- <u>Historical Sketch.</u> Lutheran Theological Southern Seminary, Columbia, S.C. A Columbia: Published by the Board of Trustees, 1955.
- Wallace, David D. The History of South Carolina. New York: American Historical Society, 1934. 3 vols.
- Woodmason, Charles. The Carolina Backcountry on the Eve of the Revolution; The Journal and other Writings of Charles Woodmason, Anglican Itinerant. Edited by Richard J. Hooker. Chapel Hill: University of North Carolina Press, 1953.
- Works Progress Administration. <u>South Carolina American Guidi Series</u>. New York: Oxford University Press, 1941.
- Interviews with Lutheran Theological Southern Seminary faculty members, Feb.-March, 1979: Dr. H. George Anderson, President; Dr. Curtis E. Derrick, Director of Development; and Dr. W. Richard Fritz, Librarian and Professor of Bibliography and Research.

Columbia City Directories, 1913,1917,1920,1921,1923 through 1977.

The Columbia Record September 27,1937,p.8

"Evaluation of Lynn's Heating," Unpublished paper, University of South Carolina, 1977.

United States Department of the Interior Heritage Conservation and Recreation Service

National Register of Historic Places Inventory—Nomination Form



See instructions in *How to Complete National Register Forms*Type all entries—complete applicable sections

1. Name	Coleimbra	Multiple Rec	serve Dea ((Adde tions)
historic	Historic Resou	rces of Columbia:	Supplement II	onti oc
and/or common	(Partial Inven	tory: Historic and	Architectural Prope	
2. Location	n			
street & number	The city limit	s of Columbia, Sou	th Carolina _	not for publication
city, town	Columbia	vicinity of	congressional district	Second
state South Caro	lina code	045 county	Richland	code 079
3. Classif	ication			
district bullding(s) structure _X site Publobject	ership public private both ic Acquisition In process being considered	Status X occupied X unoccupied X work in progress Accessible X yes: restricted X yes: unrestricted no	Present Use agriculture _X commercial _X educational entertainment _X government industrial military	museum parkX private residenceX religious scientific transportation other:
4. Owner	of Proper	ty		
name Multiple o	wnership (see i	ndividual inventory	y forms)	
street & number				
city, town		vicinity of	state	
5. Locatio	n of Lega	al Description	on	
courthouse, registry of	deeds, etc.	ichland County Judi	icial Center	
street & number	1:	701 Main Street		
city, town	C	olumbia	state	South Carolina 29201
6. Repres	entation i	in Existing	Surveys	
Inventory of title in South Care	Historic Places olina		pperty been determined ele	egible? yes _X_ no
date 1979 (upda	te)		federalX state	e county local
depository for survey re	ecords South Ca	rolina Department o	of Archives and Hist	cory
city, town	Columbia		state	South Carolina 29211

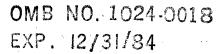
9. Major Bibliographical References

		,			ACREA	CE MU.	YFOF	1)
10. G	eograp	hical Da	ıta			ITM N	OT VER	FIFN
Acreage of no Quadrangle na	• •	y <u>See indi</u>	<u>vidual i</u> nver	itory for		Quadrangi	o coolo	
UMT Reference		See individ	ual i nv entor	y forms.		kuaurangi	e scale	
A L	sting	Northing Northing		Zone	Easting	بـــا	Northing	
C			⊥ ⊥	D F				
G L L				н			لبلبا	
Verbal bound	dary description	on and justifica	tion				· · · · · · · · · · · · · · · · · · ·	;
The	incorporate	d city limits	s of Columbi	a, South	Caroli	na.		•
List all state	s and countie	s for properties	overlapping s	state or co	unty bou	ndaries	······································	
state		code	coun	nty			code	
state		code	coun	nty			code	
11. Fo	rm Pre	pared B	У					· .
name/title Na	tional Regi:	ster staff						
organization	S.C. Dept.	of Archives 8	History	dat	te Sep	tember	23, 1980	
street & numbe	r P.O. Box	11,669, Capi	tol Station	telo	ephone	(803)	758-5816	
city or town	Columbia			sta	nte	South	Carolina	29211
12. St	ate His	toric Pr	eserva	tion C	Office	er Co	ertific	ation
The evaluated s	significance of t	his property with	in the state is:					
	national	_X_ state	local					
665), I hereby n	ominate this pro	c Preservation O operty for inclusion	on in the Nationa	ai Pa@aistera	nd certify	tbat it has	s been evalu	olic Law 89– ated
according to the	e criteria and pr	ocedures set fort		~y /		eoreation	Service.	•
State Historic P		cer signature	- u	eles	. ≪			
	les E. Lee e Historic I	reservation	Officer			date	9/25	180
artistica care								
AND STRUCTURE OF ST		TO KETAV EL ZÍMODITA	-100315 (451 -3/15)(1014101)	J#4(-k#1-)(-t-)				
	verskarteritetikk							
Aies,								
ale Maria de Carlos Con les des de Carlos					70 30 m²			

United States Department of the InteriorNational Park Service

National Register of Historic Places Inventory—Nomination Form

See instructions in *How to Complete National Register Forms*Type all entries—complete applicable sections





historic				Multiple lumbia: Suppl toric and Arch		I)
and/or cor	nmon						
2. L	ocati	on					
street & n	umber The	e city limit	s of C	olumbia, South	Carolina	(see indiv	idual inventory forn <u>WA</u> not for publication
city, town	Columbi	ia		N/A_ vicinity of	eeng	ressional district	
state So	uth Carol	lina	code (045 co un	ty Richl	land	code 079
3. C	lassi	fication	1				
Category —	ct _X_ ing(s) _X_ ture Put	nership _ public _ private _ both blic Acquisitio _ in process _ being conside	alk n	Status _X_ occupied X_ unoccupied work in progres Accessible X_ yes: restricted	s	sent Use . agriculture . commercial . educational . entertainment . government . industrial . military	museum park x private residence x religious scientific transportation x other: Vacant
4. 0	wner	of Pro	pert	no			
name	See indiv	of Propridual inven		y		· · · · · · · · · · · · · · · · · · ·	
name Street & nu	See indiv			y Orms			
name Street & nu	See indiv	ridual inven	tory fo	orms vicinity of		state	
street & nuclity, town	See indiv	on of L	tory fo	vicinity of Descript	tion	state	
street & nuclity, town	See indivumber Ocation	on of L	egal	orms vicinity of	tion	state	
street & nuclity, town 5. Lo courthouse street & nu	See indiv	on of Lo	egal	vicinity of Descript	tion	state	
street & nuclity, town 5. Lo courthouse street & nu	See indiv	on of Lo	egal	vicinity of Descript	tion	state	South Carolina 20
street & nuclty, town 5. Le courthouse street & nuclty, town	See indiv	on of Lordender of deeds, etc. R	egal	vicinity of Descript	t ion	state	South Carolina 20
street & nuclty, town 5. Lo courthouse street & nuclty, town 6. Ro	See indiv	on of Lordeds, etc. R	egal	vicinity of Descript County Judic	tion ial Cente	state er state	South Caralina 20
street & nuclty, town 5. Lo courthouse street & nuclty, town 6. Ro	Deation Columbia Columbia	on of Lordeds, etc. R	egal	vicinity of Descript County Judic	tion ial Cente	state state Yeys en determined e	South Carolina 29

9. Major Bibliographical References

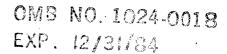
See individual inventory forms
AUNEAGE NOT VERIFIED

10. Geographical	Data		(12)
Acreage of nominated property Quadrangle name UMT References	See	individual invento Quadran	ory forms ngle scale
A Zone Easting Northing	<u> </u>	Zone Easting	Northing
C			
Verbal boundary description and just See individual inventory fo	•		
List all states and counties for prop	erties overlapping sta	te or county boundarie) \$
state N/A	code county	N/A	code
state N/A	code county	N/A	code
organization S.C. Department of A		y date telephone (803) 758-5816
city or town Columbia		state South C	
12. State Historic		on Officer (Certification
The evaluated significance of this propert s	ty within the state is:		
As the designated State Historic Preserva 665), I hereby nominate this property for in according to the criteria and procedures s	ation Officer for the National I	legister and certify that it	
State Historic Preservation Officer signatu	ure Charle	E Lee	3/26/82
Charles E. Lee State Historic Preservati	ion Officer	(CZF) date	
For NPS use only I hereby certify that this property is SEE SONTINEATION SHEET Keeper of the National Register	included in the Nationals	gate les	
Attest: Chief of Registration		- date	

United States Department of the Interior National Park Service

National Register of Historic Places Inventory—Nomination Form

See instructions in *How to Complete National Register Forms*Type ail entries—complete applicable sections





1. Name Columbia	Multiple	Besource Bre	
Historic Resources of (Partial Inventory:	Columbia: Suppleme	ent IV	
and/or common	·		
2. Location			
street & number The city limits	of Columbia, South		dual inventory form) A not for publication
city, town Columbia	N/A_vicinity of	congressional-district-	
state South Carolina co	de ₀₄₅ county	Richland	code ₀₇₉
3. Classification		·	
Category — district — public — building(s) — structure — site — object multiple resource Ownership — public — willing considered	Status _X_ occupied unoccupied work in progress Accessible _X_ yes: restricted yes: unrestricted no	Present Use agriculture commercial educational entertainment government industrial military	X_ museum park private residence religious scientific transportation other:
4. Owner of Prope	rty		
name See individual inventor	y form		
city, town	vicinity of	state	
5. Location of Leg	al Descripti	on	
courthouse, registry of deeds, etc. Ric	hland County Judici	al Conton	
street & number 1701 Main Stree	•	ar center	
6. Representation	in Existing		South Carolina 2920
Inventory of Historic Pla		oui veys	
itle in South Carolina	has this pr	operty been determined elig	ibie?yes _X no
date 1978		federal _x state	county local
depository for survey records South	Carolina Department	of Archives and Histo	ory
eity, town Columbia			outh Carolina 29211

9. Majo	r Bibliograp	hical Re	eferenc	es	A 4 (40-10)
4	IIM WIL				
	ACREAGE MOT				
10. Geo	graphical D	ata			
Acreage of nomina Quadrangle name UMT References	• •	-	See indivi	idual invent Quadrang	•
A Lasting	Northing	نَـــــ	B	sting	Northing
C			D		
Verbal boundary	description and justifi	cation			
See individua	l inventory form	*			
Liet all states an	d counties for properti	ies overlanning	state or count	tv houndaries	·
state N/A	coi			ey wouldenies	code
11. Forn	n Prepared		nty N/A		code
111 1011	rrepared	<u> </u>			
name/title Nenie	Dixon, Julie Burr,	Kappy McNulty	/		
organization S.C.	Department of Arch	ives and His	tory date	May 14, 1	982
street & number P.	.O. Box 11,669, Cap	itol Station	teleph	none <u>(</u> 803) 7	58-5816
elty or town Colu	umbia		state	South Caro	lina 29211
		reserva	tion Of		ertification
he evaluated signi	ficance of this property w	ithin the state is:			
	national state	E X_ loca	il		
65), I hereby nomir ccording to the cri	State Historic Preservation nate this property for inclu teria and procedures set f ervation Officer signature	ision in the Nation	al Register and	certify that it ha	et of 1966 (Public Law 89– as been evaluated
	Charles E. Lee	Chels !	rep	date	5/14/82
For NPS use on	y that this property is incl 	uded in the Nation	al Register : -		
Keeper of the Na	rtional Register	and the second		plate	

United States Department of the Interior National Park Service

National Register of Historic Places Inventory—Nomination Form

For NPS use only received OFT 5 1982 date entered

See instructions in *How to Complete National Register Forms*Type all entries—complete applicable sections

1. Name		
	of Columbia: Supplement V	Brown Whide
nistoric (Partial Inventory		Grown Thong
ind/or common	Dut - copy	on Bragher with
2. Location		
treet & number The city li	(See indiving the state of Columbia, South Carolina	dual inventory forms
ity, town Columbia	N/A vicinity of	
_{tate} South Carolina	code 045 county Richland	code 079
3. Classificatio	n	
Category — district — building(s) — structure — site — object TO T	_x_ yes: restricted government	museum park private residence religious scientific x transportation other:
ame See individual inve		
treet & number		
ity, town	vicinity of state	
	Legal Description	
ourthouse, registry of deeds, etc.	Richland County Judicial Center	
treet & number 1701 Main	Street	
ity, town Columbia	state	South Carolina 2920
6. Representat	ion in Existing Surveys	
	c:Places	~
Inventory of Historic tle in South Carolina	has this property been determined elig	jibie? yes <u>X</u> no
		jibie? yes _X no
tle in South Carolina ate 1978		county local

9. Major Bibliographical References

See individual inventory forms

10.	Geograp	hical Data			y
Acreage	of nominated proper	ty See individual	inventory forms		
Quadran	gle name			Quadrangle sc	ale
UT M Ref	erences		. 6		1.7
AZone	Easting	Northing	B Zone	Easting Nor	thing
c			D		
E			F [] H []		
Verbal l	boundary descript	ion and justification			
See in	ndividual invent	tory forms			•
List all	states and countie	es for properties over	lapping state or co	unty boundaries	
state	N/A	code	county N/A		code
state	N/A	code	county N/A		code
11.	Form Pre	pared By	`		
name/title	National Re	egister Staff			·
organizat	ion S.C. Depart	ment of Archives	and History dat	e September 29,	1982
street & r	number P.O. Box	11,699, Capitol S	tation tele	ephone (803 <u>)</u> 758–58	316
city or to	wn Columbia		sta	te South Carolina	29211
12.	State His	storic Pres	ervation C	Officer Cer	tification
The evalu	ated significance of	this property within the	state is:		
	national	state	X local	======================================	
665), I he according	reby nominate this p g to the criteria and p	ric Preservation Officer of the property for inclusion in the procedures set forth by the procedures are forth by the procedure are forth by th	📭 Nationai Register a	nd certify that it has be	
State Hist	toric Preservation Of		ales. Las		
itle	Charles E. Lee State Historic	Preservation Off	icer /	date 9/	30/82
l he Keepe Attest	or of the National Re	property is included in t	ne National Register	date:	
Unier	of Registration	with the second second second	10 mg (10 mg)	CONTRACTOR AND AND ADDRESS.	THE RESERVE TO SERVE THE PARTY OF THE PARTY

1111

United States Department of the Interior National Park Service

National Register of Historic Places Inventory—Nomination Form

For NPS use only received SEP 2 0 1985

date entered OCT 1 7 1985

See instructions in How to Complete National Register Forms

Type all entries—complete applicable se	ections		
1. Name		% 27	
Historic Resources of (historic (Partial Inventory: H		ent VIII ectural Properties	5)
and/or common			
2. Location			
street & number The city limits of	of Columbia, South		individual inventory forms I/A_not for publication
city, town Columbia	_N/Avicinity of		
state South Carolina code	045 county	Richland	code 079
3. Classification			
Category district public building(s) private structure both object	Status X occupied X unoccupied work in progress Accessible X yes: restricted yes: unrestricted no	Present Use agriculture _X commercial _X educational _X entertainment _X_ government _X industrial military	X museum park private residence religious scientificX transportationX other: vacant
4. Owner of Proper	ty		
name Multiple Ownership (See	individual invento	orv forms)	
street & number			
city, town	vicinity of	state	
5. Location of Lega	l Description	on	
	nland County Judic	<u></u>	
street & number 1701 Main Street	·		
city, town Columbia		state	South Carolina 29201
6. Representation i	n Existing S	Surveys	
South Carolina Inventory of itie Historic Places		perty been determined e	eligibie? yes _X_ no
date 1978-1985		federalX sta	ate county local
depository for survey records South Car	rolina Department o	of Archives and Hi	story
city, town Columbia		state	South Carolina 29211

9. Major Bibliographical References

See individual inventory forms.

10.	Geographica	al Data		
Acreage	of nominated property		See individua	l inventory forms.
	gle name			Quadrangle scale
UTM Ref	erences	α_{Y}	1	e de la companya de
A Zone	Easting Northir		B	ng Northing
clil		11111	D ,	
ε ,			F	
G			H] ,] []	
Verbal t	ooundary description and	justification		
See i	ndividual inventory f	forms.		
List all	states and counties for p	roperties overl	apping state or county	boundaries
state	N/A	code	county N/A	code
state	N/A	code	county N/A	code
11.	Form Prepar	ed Bv		
name/title	National Register S	tarr	and History	
organizat	ion South Carolina De	partment of	Archives and Histor	·y
street & n	number 1430 Senate St		telephon	e (803) 758-5816
city or to	wn Columbia		state	South Carolina 29211
12.	State Histori	ic Prese	ervation Offi	cer Certification
The evalu	ated significance of this prop	perty within the s	state is:	
	nationai	X state	local	
665), I hei		or inclusion in th	ne National Register and ce	servation Act of 1966 (Public Law 89– rtify that it has been evaluated
State Hist	toric Preservation Officer sign	nature	\mathcal{L}	,
title	Charles E. Lee State Historic Pre	servet Color	wizer d	date 9/3/85
For N	PS use only		7	
	reby certify that this property	is included in th	ne National Register	^
autoria (Constitution of the Constitution of t	Lucation	alim As	leep to Tester	date
Keepe	r of the National Register			,
Attest	:		*	date
	of Registration			

United States Department of the Interior National Park Service

National Register of Historic Places Inventory—Nomination Form

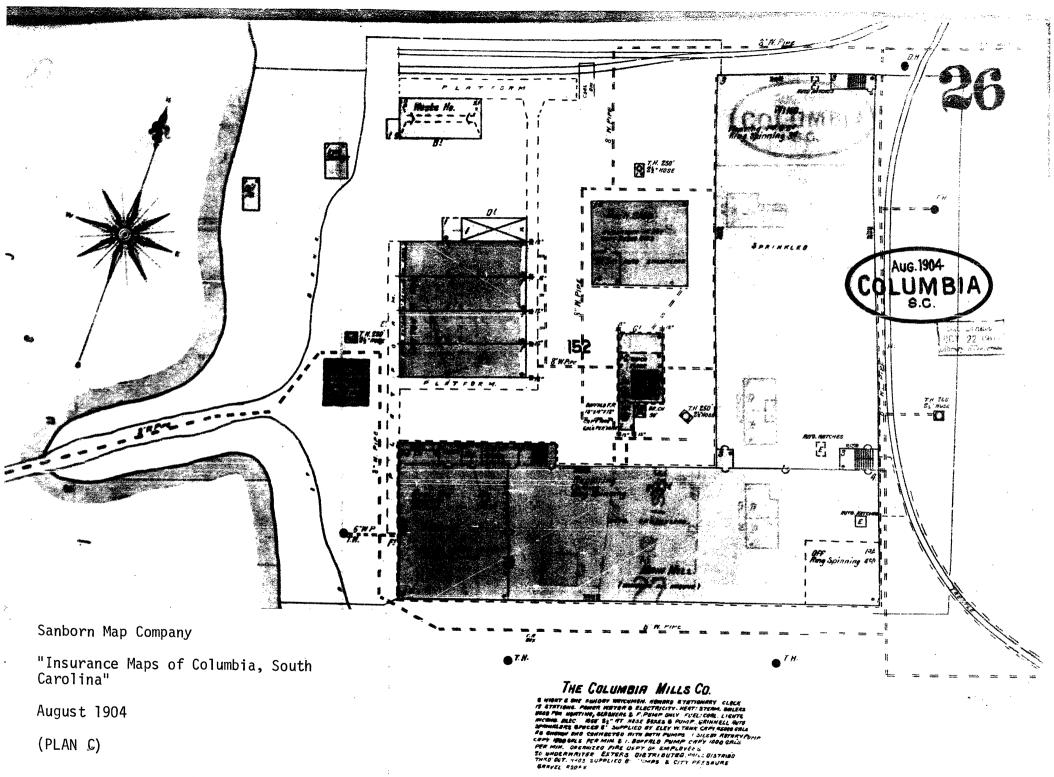
See instructions in How to Complete National Register Forms

ype all entries—complete applicable sections
. Name
Historic Resources of Columbia: Supplement IX storic (Partial Inventory: Historic and Architectural Properties)
od/or common
2. Location
(see individual inventory for the city limits of Columbia, South Carolina N/A not for publication
ty, town Columbia N/A vicinity of
ate South Carolina code 045 county Richland code 079
. Classification
Ategory Ownership district public occupied agriculture
me Multiple Ownership (See individual inventory forms)
reet & number
y, town vicinity of state
. Location of Legal Description
urthouse, registry of deeds, etc. Richland County Judicial Center
eet & number 1701 Main Street
y, town Columbia state South Carolina 29201
. Representation in Existing Surveys
South Carolina Inventory of Historic Places has this property been determined eligible? yes _x no
te 1978-1985federaiX_statecountylocal
pository for survey records South Carolina Department of Archives and History
pository for survey records South Carolina Department of Archives and History

9. Major Bibliographical References

See individual inventory forms.


10. Geographical Data	
Acreage of nominated property	See individual inventory forms. Quadrangle scale
UTM References	
Zone Easting Northing	Zone Easting Northing
c - - - - - - - - - - - -	
F 	FI III III III III III
	H
Verbal boundary description and justification	
See individual inventory forms.	
List all states and counties for properties overlap	ping state or county boundaries
state N/A code	county N/A code
state N/A code	county N/A code
11. Form Prepared By	
John M. Bryan	with the assistance of the National
Department of Art History	Register staff, S.C. Dept. of Archives & History date 13 January 1987
UHIVEISICY OF SOUCH CATOLINA	date 13 January 1987
street & number	telephone (803) 734-8608
city or town Columbia	state South Carolina 29208
12. State Historic Prese	rvation Officer Certification
The evaluated significance of this property within the sta	ite is:
nationai statex	local
As the designated State Historic Preservation Officer for 665), I hereby nominate this property for inclusion in the according to the criteria and procedures set forth by the	
State Historic Preservation Officer signature	5. CD
Charles E. Lee State Historic Preservation Officer	date 1/26/87
For NPS use only I hereby certify that this property is included in the	
Attests Chief of Registration	date



OMB NO. 1024-0018 EXP. 10/31/84

United States Department of the Interior National Park Service

National Register of Historic Places Inventory—Nomination Form



Continuation sheet

Item number

Page

Multiple Resource Area Thematic Group dnr-11

Sta	ate sc Perch	thank Co		
No	mination/Type of Review			Date/Signature
1.	Columbia Mills Buildin	g Tubetantive Review	Keeper	William H. Bracham 5.24.
	RJ#82003702		Attest	and Dubin 5/21/82
2.	Building at 303 Saluda	Avenuantered in the	Keeper	Allow Dyen 5/24/
	PJ. # 8200 3900	National Register	Attest	
3.	Bethel A. M. E. Church	Entered in the	Keeper	Delone Byen 5/24/
	R=1.482003899	National Register	Attest	
66 4.	Brown Building	Substantive Review	Keeper	<u>R</u> S
	•		Attest	Return Patrick Andres 11/12/82
8 5 .	Arcade Building	Stantive Mevier .	Keeper	Man An May 1/1/1/84
	Let # Esop 1200 rece	ved substantive review	Attest	accept Politick Andres 1/17/83
φ ₆ .	Greyhound Bus Depot		Keeper	hum ha Buy 1/1/1/
	DOE/ON	WNER OBJECTION	Attest	eligible Patrick Andres 11/19/62
7.	West Gervais Street		Keeper	Lude ho Clelland 4/27/8
	Historic District	Substantive Review	Attest	accept Patrick Andrews 4/27/23
8.	Wardlaw Junior High Sc	thoo1	Keeper	AlmoByen 9/13/84
	Ref. #8400 2096.	Entered in the National Register	Attest	
9.	Claussen's Bakery	Reference 5.55	A eeper	ShloverByan 3/9/87
		Tettopol Registor) Attest	
10.	St. Peter's Roman Catho	olic Church	Keeper	Selove Sym 9/8/89
	89001610	Intered in the	Attest	

United States Department of the Interior National Park Service

National Register of Historic Places Inventory—Nomination Form

For NPS use only received date entered

Continuation sheet

Item number

Page

Multiple Resource Area Thematic Group dnr-11

Name Columbia Mult State South Carol	iple Resource Area - ina	- Additio	ons
Nomination/Type of Review	v		Date/Signature
1. Taylor House	<u>Substantive</u> Review	Keeper Attest	William H. Brainay 7.6.82
Ref # 8200 390 3 2. Palmetto Compress an	d Warehouse Co. Bldg.	-kvKeeper	Delous Byen 10/17/
	Entered in the National Register	Attest	
3.		Keeper	
		Attest	
4.		Keeper	
		Attest	
5.		Keeper	
		Attest	
6.		Keeper	
		Attest	
7.	•	Keeper	
•		Attest	
8.	•	Keeper	
		Attest	
9.	•	Keeper	
		Attest	
10.		Keeper	
•		Attest	