National Register of Historic Places Inventory—Nomination Form

For NPS use only received JAN I 8 1985 date entered

See instructions in *How to Complete National Register Forms*Type all entries—complete applicable sections

1. Nam	е			
historic E _I	mergency Conservation Parks, 1933-1942, 1	-	rchitecture in Misso	ouri State
2. Loca	tion			
street & number	See data on dist	cricts and individ	ual properties	not for publication
city, town		vicinity of		
state Missour	ri code	29 county	see cont. sheet	code Spee cont
3. Clas	sification			
Category _X_ district _X_ building(s) _X_ structure(s) _X_ site object	Ownership _X_ public private) both Public Acquisition in process being considered X N/A	Status _X_ occupied unoccupied work in progress Accessible yes: restricted _X_ yes: unrestricted no	Present Use agriculture commercial educational entertainment government industrial military	museum X park private residence religious scientific transportation other:
	er of Proper tate of Missouri, De		al Resources	
street & number	P.O. Box 176	·		
city, town	Jefferson City	vicinity of	state	Missouri
5. Loca	tion of Lega	l Descripti	on	
courthouse, regis	try of deeds, etc. De	partment of Natura	ll Resources	
street & number	Р.	0. Box 176		
city, town	Je	fferson City	state	Missouri
6. Repr	esentation i	n Existing	Surveys	
itle Missour	ri State Historical	Survey has this pro	perty been determined elig	gible? yes _x no
late 1982-19	84	·	federalX state	e county local
lepository for sur	r vey records Nepart	ment of Natural Re	sources, P.O. Box	176
	efferson City	meno of natural Ne	state	Missouri

National Register of Historic Places Inventory—Nomination Form

For NPS use only received date entered

E.C.W. Architecture in Mo.

Continuation sheet State Parks T.R.

Item number

2

County	Code
Barry Buchanan Camden Dallas Dent Franklin Grundy Johnson Laclede Lincoln Miller Monroe St. Louis Saline Washington Wayne	009 021 029 059 065 071 079 101 105 113 131 137 189 195 221 223

7. Descriptio	n
---------------	---

Condition		Check one	Check one	
X excellent	deteriorated ruins	X_ unaltered X_ altered	_X original site moved date <u>November 7, 1984</u>	
X_fair	unexposed			

Describe the present and original (if known) physical appearance

This nomination of Emergency Conservation Work (E.C.W.) Architecture in Missouri State Parks (1933–1942), includes a total of eleven historic districts and thirty-two individual properties, comprising a total of 247 buildings and ninety-five structures, located in fourteen state parks and one historic site. The resources, dispersed throughout the state of Missouri, are linked by the following common characteristics:

- 1. They are part of the Missouri state park system.
- 2. They were constructed between 1933 and 1942 by relief workers under the New Deal program of Emergency Conservation Work (E.C.W.).
- 3. They share the qualities of ruggedness, simplicity, exquisite craftsmanship, and integration with the natural landscape in the tradition of rustic park architecture, upheld by the National Park Service in the years preceding World War II.

The resources selected (from a survey of approximately five hundred buildings and structures) for nomination to the National Register of Historic Places exhibit a high degree of integrity and convey a definite sense of the period of their construction, the era of the Great Depression.

NPS Form 10-900-a (3-82)

United States Department of the Interior National Park Service

National Register of Historic Places Inventory—Nomination Form

For NPS use only received date entered

Continuation sheet E.C.W. Architecture in Mo. Item number

Pa

7

Page 1

During the Depression, thousands of federal relief workers engaged in construction projects in Missouri's park lands. Their labor and the influx of federal funding through New Deal programs spurred development of park facilities and boosted the fledgeling state park movement. The National Park Service supervised all federally-funded construction projects, which were designated under the umbrella label of Emergency Conservation Work (E.C.W.). State park buildings and structures, constructed by relief workers, were an important expression of the National Park Service rustic architecture movement, which peaked in the years of the Great Depression.

The rustic style of park architecture drew upon numerous folk and high-style traditions. Vernacular influences included those of the pioneer log cabin, the New England salt-box, the English half-timbered cottage, and the arched stone bridge of antiquity. Important high-style influences were the mid-nineteenth century work of Andrew Jackson Downing, who emphasized the picturesque qualities of architecture and the harmony of buildings with their natural setting. H. H. Richardson and Frederick Law Olmsted, Sr. contributed ideas on the use of natural materials and the connection between architecture and the landscape. Another late-nineteenth century influence was that of the Adirondack school with its "camp beautiful" ideal.

The plans, specifications, and philosophical tenets presented by the National Park Service in its 1935 publication <u>Park Structures</u> and <u>Facilities</u> (revised and reissued in 1938) set forth the basic style of construction. In stating the ideals of rustic architecture, Albert H. Good, architectural constultant for the National Park Service, wrote:

Successfully handled, it is a style which, through the use of native materials in proper scale and through the avoidance of severely straight lines and over-sophistication, gives the feeling of having been executed by pioneer craftsmen with limited hand tools. It thus achieves sympathy with natural surroundings and with the past.

Good went on to explain that park structures should blend in with and not intrude upon the environment. Colors such as warm browns should be used to subordinate the structures to their settings. Horizontal lines and low silhouettes would achieve the same end. Building materials should have the qualities of ruggedness, durability, practicality, and `nativeness' in order to create the impression of the building as a natural outgrowth of the park itself.

At a meeting in St. Louis in May of 1935, federal and state architects and planners discussed the principles to be employed in development of state parks. Richard E. Bishop, in a discussion of architectural design, cited location of each building as the most important consideration and emphasized the need for careful preliminary planning. In general, he stated, most park buildings should be relatively inconspicuous. "Simplicity in design," he said, "Is a rule that we should seldom violate." Selection of styles should reflect the historic, scenic, and recreational values of the parks. Construction was to be "straightforward," with no "faking." He specifically rejected modern, or "ultra-modern," designs and insisted that all park structures be harmonious with their settings.⁷

National Register of Historic Places Inventory—Nomination Form

For N	PS use	only	
recel			
	entered	ı	

E.C.W. Architecture in Mo.

Item number

Page

The Depression Era structures erected by relief workers in Missouri's state parks reflected these National Park Service principles. In general, the park buildings were small-scale single—story edifices, designed to blend into the natural landscape. The materials most frequently used were native stone and timber. Modern materials, such as poured concrete, when used, were often camouflaged with stone facings. Decorative details reflected the features and themes of individual parks. Local variations in materials and workmanship tended to enhance, rather than detract from the common characteristics of ruggedness, simplicity, and integration with the environment.

Enrollees in an average of nine CCC camps per year, numbering approximately two hundred men per camp, made structural improvements in a total of fourteen areas that are now state parks. Other laborers under the Works Projects Administration erected many structures at Montserrat Recreational Demonstration Area (now Knob Noster Sate Park) and Arrow Rock State Historic Site, in addition to assisting in or completing many CCC projects. CCC and WPA improvements on state park lands included entrance gates, signs, wells, retaining walls, trail steps, bridges curbing, dams and spillways, outdoor fireplaces, concession buildings, administration buildings, shelters and recreation buildings, lookout towers and overlooks, bathhouses and swimming pools, restrooms, cabins, custodians` residences, service buildings, stables and wellhouses.

Entrance structures took a variety of forms, from stone wing walls flanking the park road to contact stations on the right hand side of the road to contact stations on both sides of the The original entrance portals at Knob Noster State Park (formerly Montserrat Recreational Demonstration Area) consist of stone retaining walls enclosing a drainage ditch and impressive stone wing walls on either side of the park entrance road. The entrance to Dr. Edmund J. Babler Memorial Park features stone wing walls at the intersection of the highway and the park entrance road as well as a contact station (now in an altered state) on the right hand side of the park road. Contact stations located on the right hand side of park roads varied from the simple three-sided log shelter at Lake of the Ozarks State Park (formerly Lake of the Ozarks Recreational Demonstration Area) to the stone cottage, which now serves as a museum, at Washington State Park. At Sam A. Baker State Park, relief workers built contact stations in the form of small-scale English half-timbered gatehouses, on both sides of the park road.

A prominent building in many of the parks laid out in the 1930's was the central dining These buildings were on a grander scale and much more conspicuous than other park structures. Construction was generally of native stone with massive fireplaces and chimneys. Rustic interiors featured hewn wooden mantels, stone interior walls, and exposed beams. The "Black Lodge" at Sam A. Baker State Park took its name from the native blue granite used in its construction. Bennett Spring State Park features a rambling CCC-built dining lodge that retains many original interior details, including decorative chandeliers with a trout motif. At Washington State Park, the beautiful dining lodge displays in both exterior and interior details the thunderbird symbol derived from the Indian petroglyphs that are a central theme of the park. The three-story lodge built by the WPA at Roaring River State Park is unique in that it originally served as a hotel.

National Register of Historic Places Inventory—Nomination Form

For NPS	use only	
received		
date ent	ered	

Continuation sheet E.C.W. Architecture in Mo. Item number

Page

Rustic picnic shelters are ubiquitous in Missouri's Depression Era parks. Typical of these is the small rectangular frame shelter at Van Meter State Park, measuring 40' x 20', open on the sides, with two stone fireplaces in the enclosed ends. Variations on this rectangular type of shelter exist in the log shelter at Roaring River State Park and the stone shelters at Montauk State Park, Arrow Rock State Historic Site, and Lake of the Ozarks State Park. An interesting stone shelter with a cruciform plan survives in the Alta Area at Dr. Edmund A. Babler Memorial State Park. The T-shaped stone shelter in Buzzard's Roose picnic area is virtually the only reminder of the CCC presence at Mark Twain State Park, and a rectangular stone shelter with a single fireplace and three open sides is the sole survivor of CCC efforts at Lewis and Clark State Park.

The Rain Shelter, previously mentioned, at Lake of the Ozarks State Park is a twentieth-century version of the traditional Adirondack shelter erected by early hunters and woodsmen of the eastern mountains. Enclosed on three sides with a roof that slopes to the rear and an overhang in front, these shelters appear also on a mountainous trail at Sam A. Baker State Park. The three shelters at Baker are of rough stone with stone fireplaces and rustic benches of hewn logs.

Lookout shelters of wood and stone are among the most dramatic examples of the Depression Era legacy. Of particular merit is the octagonal lookout tower at Meramec State Park, which was highlighted, in the 1935 National Park Service publication, Park Structures and Facilities. Another spectacular lookout shelter is the Hillside Shelter at Washington State Park, which gives the impression of being a natural outcropping of rock on a craggy bluff.

Tourist cabins built by relief workers in the rustic mode have frequently been casualties of the popular demand for modern air-conditioned facilities. Depression-Era cabin were generally small, from one to three rooms, and lacked indoor toilet facilities. The original CCC-built tourist cabins at Montauk State Park were tiny rustic structures with vertical siding of bark-covered hewn timbers. After fire and termites had done their worst, only one cabin remained, and that one has been greatly altered. At Bennett Spring State Park, Montauk State Park, and Roaring River State Park, Depression Era cabins have fallen victim to disuse, replacement, remodeling, and natural disasters. However, a wonderful group of tourist cabins, built jointly by CCC and WPA laborers, survives intact at Sam A. Baker State Park. The Baker cabins are of two types. The earlier cabins, built by the CCC between 1933 and 1935, are of stone construction with decorative details in native wood. The frame cabins built between 1936 and 1938 by the WPA are slightly larger and constructed in a much more frankly utilitarian style.

Comfort stations and restrooms, though humble facilities, were carefully designed and meticulously crafted. The National Park Service reviewed all plans for such structures. Especially noteworthy are stone restrooms at Edmund A. Babler Memorial State Park, Bennett Spring State Park, Roaring River State Park, Knob Noster State Park (formerly Montserrat Recreational Demonstration Area), and Washington State Park. The Comfort Station near the dining lodge and cabins at Sam A. Baker State Park is an exceptionally luxurious facility with a large bay window in the ladies` lounge area. The following description, from the CCC Camp newspaper, expressed the pride felt by the workers who erected this building:

National Register of Historic Places Inventory—Nomination Form

For NPS use only received date entered

Continuation sheet E.C.W. Architecture in Mo.

Item number

7

Page

4

The structure, 34×14 feet, is of stone that has been taken from this park. The roof is of native split-oak shingles. The entrances three in number are artistically designed. Two of the entrances have a small porch-like structure with a blind of sassafras lattice work that lends it a rustic appearance.

Park offices, administration buildings, and service buildings received the same careful attention as other park structures. Outstanding among park offices in Missouri state parks is the hewn log structure at Lake of the Ozarks. Also at Lake of the Ozarks is Missouri's finest surviving CCC-constructed service court. Warehouses and garages tended to be of frame construction and to follow standardized, utilitarian plans. Smaller utility buildings, such as wellhouses, were often built of stone in a more picturesque manner. An especially fine stone wellhouse now serves as the park office at Dr. Edmund A. Babler Memorial State Park.

Residences for park superintendents and custodians have generally not prevailed against the demand for the modern conveniences, which were not provided by the rustic Depression-Era buildings. However, two fine stone residences are in existence at Sam A. Baker State Park and Washington State Park. The custodian's dwelling, somewhat altered, at Bennett Spring State Park will soon function as a housekeeping cabin for overnight guests.

One very significant development, which occurred in the federal Recreational Demonostration Areas, was the construction of organized group camping facilities. Creation of these camps was the result of a New Deal effort to provide opportunities for underpriveleged urban youngsters to enjoy being outdoors in a wilderness setting. Remnants of several of these camps exist in Missouri state parks, and three group camps have survived intact, despite con tinuing heavy usage and pressure for modernization. The most salient common characteristic of these facilities was "decentralization". In constrast to the military barracks-style quarters of earlier and later periods, these Depression-Era camps featured small, primitive sleeping cabins grouped in villages or units and separated from the central service buildings. Other characteristics of these facilities were simple yet picturesque architectural designs representing variations on standard plans for such universal camp buildings as dining halls, recreation buildings, latrines, and camp offices. The three nearly pristine examples of group camping facilities, that remain in Missouri state parks are Camp Sherwood Forest at Cuivre River State Park (formerly Cuivre River Recreational Demonstration Area), Camp Shawnee at Knob Noster State Park (formerly Montserrat Recreational Demonstration Area), and Camp Pin Oak at Lake of the Ozarks State Park (formerly Lake of the Ozarks Recreational Demonstration Area).

In addition to park buildings and group camps, relief workers built roads and dams, laid out hiking trails, installed water and sewer systems, and made many other improvements on state park lands. The National Park Service upheld very strict standards for landscape architecture. The cardinal rule was that, to the greatest extent possible, the natural environment must remain undisturbed. Roads and trails were to serve the single purpose

National Register of Historic Places Inventory—Nomination Form

For NPS use only received date entered

Continuation sheet E.C.W. Architecture in Mo. Item number

7

Page 5

of allowing park users to move from one place to another in order to enjoy the natural beauty of the park. In constructing the wide curving lanes at Babler and the narrower, less conspicuous roads at Sam A. Baker and Lake of the Ozarks, relief workers showed great respect for the landscape. Ditch dams, curbing and guttering of native stone enhanced the beauty of these park roads. The Mudlick Trail at Sam A. Baker is an excellent example of an inconspicuous trail that leads the hiker up the side of a steep mountain to points of observation of a spectacular view. Equally dramatic, although with more obvious man-made elements, are the 1,000 Steps Trail at Washington State Park and Deer Leap Trail at Roaring River State Park.

One characteristic structure that appears in many Missouri parks is the arched bridge of concrete and stone. These bridges exemplify the use of modern materials in structures of rustic appearance and design. The construction method was, as follows:

First a concrete vault one or two feet thick and 20 to 30 feet wide would be constructed spanning the obstacle in question. Then rustic stone walls would be erected on each side of the concrete vault to simulate an arch.

Bridges of one, two, or three arches appear with frequency in Missouri's state parks. In Crowder State Park, a small stone bridge with a single arch remains the only surviving example of CCC construction. Of particular beauty and grace are the triple-arched spans at Arrow Rock State Historic Site and Bennett Spring State Park.

Conspicuously absent from most of the parks included in this nomination are the original CCC encampments, the barracks, mess halls, and recreation buildings that housed the young enrollees engaged in park development projects. These encampments were considered temporary shelters and were routinely razed when the CCC moved out of an area. In Missouri, a few of the officers' barracks remain at Bennett Spring State Park and in a highly altered condition at Meramec State Park. The four remaining barracks at Roaring River State Park were schedule for demolition in 1940, when citizens' groups protested and managed to save the buildings for use as a youth camp. Camp Smokey, as it is now called, has great historical value and is an important complement to the more ornamental structures in the legacy of New Deal architecture in Missouri state parks.

Survey Methodology

The survey for this nomination resulted from a recognition on the part of Mr. John Karel, Director of the Missouri Division of Parks and Historic Preservation, of the crucial role played by New Deal relief workers in the development of Missouri's state parks. The survey began with a search through in-house archives of the Division of Parks and Historic Preservation. Other major sources of information included building inventory data sheets in the files of the Division, archaeological survey data collected by parks archaeologist Larry Grantham, and interviews with park employees, former park employees, and members of the National Association of CCC Alumni. In July 1984, James M. Denny and Bonnie Wright examined National Park Service records on file at the National Archives and Records Service in Washington, D.C.

National Register of Historic Places Inventory—Nomination Form

For NPS use only received date entered

Continuation sheet E.C.W. Architecture in Mo. Item number

Page 6

7

Field investigations included on-site inspections of properties in fifteen state parks and one state historic site in which New Deal relief workers had been involved in construction projects. Excluded from the survey were areas such as Big Spring State Park, which is now under federal supervision as part of the Ozark National Scenic Riverways, and other properties now under the administration of the Missouri Department of Conservation. Also excluded were numerous CCC and WPA projects in municipal parks and rural areas outside the state park system.

The intensive two-year survey, initiated in June 1982, utilized the results of preliminary partial surveys by Steve Brewer and Jean O'Brien. Principal participants in the survey effort were Judith Deel and at a later date, Bonnie Wright, both of whom are employed as cultural resource preservationists by the Missouri Division of Parks and Historic Preservation. Guidance was provided by James M. Denny, chief of the Division's nomination section and author of Item 8. Division staff members Lee Gilleard and Larry Grantham prepared all the maps submitted with this nomination. Another staff member Joetta Davis-Smith was active in research, field work and final preparation of the nomination. Booker Rucker, director of the Historic Preservation Program, and John Karel, director of the Division of Parks and Historic Preservation, were the driving forces behind the investigation.

During the course of the investigation, researchers photographed more than 480 buildings and structures built by relief workers between 1934 and 1942. By 1982, many park buildings of the Depression Era had already been destroyed. Among the losses were several large group camping facilities at Lake of the Ozarks State Park, Cuivre River State Park, and Knob Noster State Park. The demand for modernization within the park system had already resulted in the drastic alteration of many CCC and WPA structures. This process continued during the course of the survey, but has been abated, due to a heightened awareness of the historic value of these buildings. In Meramec State Park, plans are going forward to relocate several CCC buildings in order to save them from demolition when a new highway and a new bridge are constructed. Identification of historic properties through this survey has resulted in the modification of on-going park development projects. It is hoped that recognition of these properties will have a positive and lasting impact on park development policies.

Eliminated from consideration for nomination were buildings and structures that had been or would be relocated, remodeled, or drastically altered. Ruins and archaeological sites were not considered. Also eliminated were several buildings planned and initiated with CCC labor, but completed with contract labor after Work War II. The only surviving CCC building in Pershing State Park fell into this latter category, eliminating the park from the nomination.

National Register of Historic Places Inventory—Nomination Form

For NPS use only received date entered

Continuation sheet E.C.W. Architecture in Mo.

Item number

7

Page

7

PARKS: DISTRICTS AND PROPERTIES NOMINATED

Included in the nomination are eleven historic districts and 32 individual properties, comprising a total of 247 buildings and 95 structures, located in fourteen state parks and one state historic site. For the sake of clarity, the district and site data and supporting documentation have been arranged under the names of the parks in alphabetical order. A brief introduction, giving basic descriptive information and historical background, has been included with the data for each park. The following is a digest of this information, identifying districts and properties associated with each park and historic site:

Arrow Rock State Historic Site

Located in Saline County, Arrow Rock State Historic Site includes the village of Arrow Rock, the George Caleb Bingham Home and a recreational area south of the village. WPA workers were active there between 1934 and 1937. Properties nominated are the stone bridge, the lookout shelter, the open picnic shelter, and the grave shelter.

Bennett Spring State Park

Bennett Spring State Park is located twelve miles west of Lebanon in Dallas and Laclede counties. There was a CCC camp in the park between 1933 and 1937. Nominated in this park is one historic district, the Bennett Spring Hatchery-Lodge Area Historic District, and one non-contiguous site on which are located the shelter house and water gauge station.

Crowder State Park

Crowder State Park is located two miles west of Trenton in Grundy County. A CCC company was active in the park from 1939 to 1942. Only one structure, a stone bridge, is nominated in this park.

Cuivre River State Park

Cuivre River State Park was established in the 1930's as the federally-funded Cuivre River Recreational Demonstration Area. There was a CCC camp in the area between 1935 and 1938. A WPA transient camp also functioned in the area between 1934 and 1942. This park contains two historic districts, the Cuiver River State Park Administrative Area Historic District and the Camp Sherwood Forest Historic District.

Dr. Edmund A. Babler Memorial State Park

Dr. Edmund A. Babler Memorial State Park is located in St. Louis County, approximately thirty-two miles from donwtown St. Louis. Between 1935 and 1942, there were two CCC camps in the park. CCC enrollees, with assistance from WPA workers, were principally responsible for the development of this park. The park has been nominated as a historic district.

National Register of Historic Places Inventory—Nomination Form

For NPS use only received date entered

Continuation sheet E.C.W. Architecture in Mo.

Item number

7

Page

8

Knob Noster State Park

Knob Noster State Park came into existence in the 1930's as Montserrat Federal Recreational Demonstration Area. WPA workers played a crucial role in developing this park between 1938 and 1941. This park contains one historic district, the Camp Shawnee Historic District, and four non-contiguous sites: the entrance portals, the bridge on the entrance road, the warehouse and repair shop, the spillway at Lake Buteo, and the rock bath house.

Lake of the Ozarks State Park

Lake of the Ozarks State Park was established in the 1930's as Lake of the Ozarks Recreational Demonstration Area. Between 1934 and 1939, there were three CCC camps were active in the area. Nominated in this park are three historic districts: the Lake of the Ozarks State Park/Highway 134 Historic District, the Camp Pin Oak Historic District, and the Camp Hawthorne Central Area District. Also nominated are five non-contiguous sites: the recreation hall at Camp Clover Point, the recreation hall at Camp Rising Sun, the garage/warehouse in Kaiser Area, the shelter house at McCubbin Point, and the Rising Sun shelter.

Lewis and Clark State Park

Lewis and Clark State Park is located on the shores of Sugar Lake in Buchanan County. A CCC company was active there between 1933 and 1934. Nominated in this park is the open picnic shelter.

Mark Twain State Park

Mark Twain State Park is located in Monroe County. An all-black CCC company was active in the park between 1939 and 1942. Nominated in this park is the picnic shelter in the Buzzard's Roost area.

Meramec State Park

Meramec State Park is located in Franklin County, approximately sixty-five miles southwest of St. Louis. There was a CCC camp in this park between 1933 and 1935. Nominated in the park are the stone pumphouse, the shelter house on the Lodge Trail. and the stone observation tower.

Montauk State Park

Montauk State Park is located in the southern portion of Dent County, twenty-one miles southwest of Salem. There was a CCC camp in the park between 1933 and 1935. Nominated in this park are the old mill, the old shelter and footbridge, and the dam and spillway near the fish hatchery.

Roaring River State Park

Roaring River State Park is located seven miles south of Cassville in Barry County. There was an active CCC camp in the park between 1933 and 1939. The park contains the only remaining CCC officers'compound in the state park system. This compound has been nominated as the Camp Smokey/Company 1713 Historic District. Also nominated are the following non-contiguous sites: Deer Leap Trail, the lodge, the clubhouse, the honeymoon cottage, the log shelter and stone restroom, and the dam/spillway near the fish hatchery.

National Register of Historic Places Inventory—Nomination Form

For NPS use only received date entered

Continuation sheet E.C.W. Architecture in Mo. Item number

Page

7

9

Sam A. Baker State Park

Sam A. Baker State Park is located in Wayne County in the St. Francois Mountains. enrollees set up camp in the park in June 1933 and were active there until October 1935. After 1935, WPA workers completed many of the CCC projects. Because relief workers were largely reponsible for developing this ruggedly beautiful state park, the park has been nominated as a historic district.

Van Meter State Park

Van Meter State Park is located approximately twelve miles northwest of Marshall in Saline County. There was an active CCC camp in the park between 1934 and 1935. Nominated in this park are the large shelter house and the small shelter house in the Walnut Grove area.

Washington State Park

Washington State Park is located approximately fourteen miles northeast of Potosi in Washington County. An all-black CCC company was active in the park from 1934 to 1939. Because CCC enrollees were pimarily responsible for development of this park, within its original 1932 boundaries, the park has been nominated as a historic district.

Footnotes

1Perry Merrill, Roosevelt's Forest Army: A History of the Civilian Conservation Corps (Montpelier, Vt., 1981), pp. 144-146.

2National Park Service, Western Regional Office, Cultural Resource Management, National Park Service Rustic Architecture 1916-1942 (February 1977), p. 91.

3Ibid., p. 3.

4Mary Mix Foley, The American House (New York: Harper & Row, 1980), p. 57.

5Albert H. Good, Park and Recreation Structures (Washington, D.C.: Government Printing Office, 1938), Pat I, p. 5.

6Íbid., pp. 6-7.

National Park Service, Meeting of Fifth Regional Staff State Park Conservation Work, Inspectors Land Program Personnel (St. Louis, Mo., May 1935), p. 67.

8Albert H. Good, Park Structures and Facilities (Rahwey, N.J., 1935), pp. 114-115. 9Ibid., p. 154.

10The Spirit of 740, June 15, 1935, p. 1.

llNational Park Service, Meeting of Fifth Regional Staff State Park Conservation Work Inspectors Land Program Personnel (St. Louis, Mo., May 1935), p. 32.

12Ibid., p. 56.

13National Park Service Rustic Architecture 1916-1942, pp. 68-71.

14 Trene Horner, Roaring River Heritage (Cassville, Mo., 1978), pp. 33-48.

8. Significance

Period prehistoric 1400–1499 1500–1599 1600–1699	agriculture X architecture	community planning conservation economics education	_X_ landscape architectur law literature military music	re religion science sculptureX social/ humanitarian
1700–1799 1800–1899 _X 1900–	art commerce communications	engineering exploration/settlement industry invention		theater transportation X other (specify Recreation
Specific dates	1933-1942	Builder/Architect yari	ous National Park Se	ervice design

Statement of Significance (in one paragraph)

The Emergency Conservation Work resources of the Missouri State Park System are exceptionally, significant under criteria A and C to wit: that they were associated with the programs of the New Deal that made an exceptionally significant contribution to broad patterns of recent history; and that they possess high artistic values ,having the distinctive characteristics of park rustic architecture, a major expression of recreation construction in national and state parks from 1916 to 1942. The areas of significance are as follows:

Politics/Government-Social/Humanitarian Recreation (Part 1):

New Deal reform and relief measures not only provided relief to the unemployed but also had a pervasive effect on the built environment. The Emergency Conservation Work Act of 1933, which created the Civilian Conservation Corps, was a New Deal program that had an important humanitarian influence on unemployed young men and also resulted in lasting improvements in the form of reforestation, erosion control and the development of state and national parks. The state of Missouri benefitted greatly from E.C.W. activities within its borders.

Politic/Government-Recreation (Part 2):

E.C.W. activities greatly accelerated the development of national and state parks through forest fire protection, extensive construction activities, reforestation and erosion control, roadside improvement and the restoration of historic sites and buildings.

Politics/Government-Recreation (Part III):

E.C.W. activities had an exceptionally significant influence on the development of the Missouri State Park System. During the E.C.W. period, 1933-1942, the majority of state park funding came from federal sources making possible the nearly doubling of state park acreage and an extensive building campaign which made improvements to most state parks, some of which were completely developed under the E.C.W. programs. The impact of these funds for recreational development changed the nature of the state park system from a wildlife orientation to a recreational one. This resulted in the reorganization of 1936-37 which separated the two functions into different agencies. Furthermore, E.C.W. funds made possible the preparation of a state parks master plan to chart the long range development of the state park system. The New Deal thus left a stronger state park system than it found, reorganized to reflect its newly defined mission, which was laying plans for its future development.

<u>Architecture/Landscape Architecture:</u>

E.C.W. activities resulted in the building of numerous park structures which possess exceptional significance to the devlopment of 20th century park architecture. There are two reasons for this. The first is because the National Park Service strictly supervised all park construction activities in accordance with a well defined concept of rustic

National Register of Historic Places Inventory—Nomination Form

For NPS use only
received
date entered

Page

Continuation sheet E.C.W. Architecture in Mo. Item number 8

architecture that had developed during the 1920's and early 1930's, based on an approach calling for overall park planning directed by professional technicians. An examination of a 1935 meeting of the fifth region of NPS supervisors and inspectors, shows the detailed and close supervision of state parks work by NPS, and the adherence to the tenets of rustic architecture. The second reason is that NPS designs were executed by the large labor intensive crews of the CCC and WPA under close supervision. This made possible the large amount of stone and timber construction work in the park system. Not only was the work extensive, but also of high quality. This is particularly reflected by the inclusion of several Missouri examples in a 1938 NPS publication, Park and Recreation Structures. State park E.C.W. work was a major culmination of the NPS rustic architecture movement that played its part in creating the conservative image of modern parks.

National Register of Historic Places Inventory—Nomination Form

For NPS use only received date entered

Continuation sheet E.C.W. Architecture in Mo. Item number

Page 2

8

The purpose of this nomination is to recognize on the National Register of Historic Places resources erected by New Deal Emergency Conservation Work (E.C.W.) programs in Missouri State Parks, and in three federal Recreational Demonstration Areas that would become State Parks, during the period 1933-1942. The decision to so recognize these resources was prompted by two considerations: First, the New Deal period with its infusion of funds, quidance, and personnel had a pervasive influence on the development of the Missouri State Parks System. Through its influence, not only did the system experience a great expansion, but it also changed in character and mission, which culminated in the reorganization of 1936-1937. Second, the building activity that resulted from the New Deal activity was of a high and distinctive quality, reflective of the "rustic architecture" design philosophy of the National Park Service which supervised building activity in state parks, and of the well supervised, labor intensive construction carried out by CCC and WPA crews using locally obtained materials worked on the site. Because of these two factors, the 342 resources deemed register worthy which survive from that period, bear the distinctive stamp of their era, and represent some of the best construction achieved during the sixty-seven year history of the Missouri State Parks System. Because the on-going development needs of the growing state parks system, continually impact resources of the depression era, it was decided that these resources should be evaluated according to National Register criteria as a first step toward providing for maintenance schedules sensitive to their historic character. This nomination will be an important tool in providing for the long term protection of E.C.W. recources in the planning processes of the Missouri State Park System.

Because much of the construction occurred after 1934 and is therefore less than fifty years old, it must be shown for National Register purposes to posess exceptional importance, to be the product of major historical developments rather than minor trends, to reflect lasting values, not passing whims. Scholarly research must be available to substantiate the exceptional nature of the resource.

For this project, a variety of literature is available that can be used to establish the exceptional importance of Emergency Conservation Work architecture in the Missouri State Park System. The national context of the New Deal has, of course, been extensively evaluated in several books which have clearly established it as a major epoch of modern American history. The Civilian Conservation Corps has also received scholarly study that has established its importance as a relief measure, but more significantly as a program that produced lasting benefits to numerous conservation projects and state and federal parks.

National Register of Historic Places Inventory—Nomination Form

	.	-1	
For NP	S use or	uy	
receiv	ea		
date e	ntered		
uate e	iliteren		

Continuation sheet E.C.W. Architecture in Mo. Item number

8

Page

3

The exceptional quality of the architecture produced by the New Deal Emergency Conservation Work programs has been established primarily in National Park Service publications. The design standards for Emergency Conservation Work activities in Missouri State Parks were defined by the National Park Service. Several publications, prepared under the guidance of Albert Good during the 1930's revealed that design of park structures was based on a carefully thought out commitment to deeply held principles. These principles were set forth clearly, along with measured drawings and photographs. The lasting value of the structures that these design principles produced is established in a recent NPS study, National Park Service Rustic Architecture.

The evaluative context to establish the exceptional importance of New Deal E.C.W. programs to the development of the state park system was generated from a variety of sources in the Missouri State Park archives and in the National Archives. These sources included a 1938 State Park Master plan, several unpublished histories of the park system, minutes of a regional Emergency Conservation Work staff meeting, construction reports thoroughly documenting E.C.W. activities, correspondence, official state manuals and a numerous other items. Added to these was a comprehensive field survey of existing work relief resources. This total data base made it possible for the nominations staff to generate an evaluation that clearly establishes that New Deal E.C.W. activities were of exceptional significance to the development of the Missouri State Park System and its resources.

The essay that follows provides a more detailed analysis of the areas of significance into which the construction activities of the New Deal E.C.W. programs in the Missouri State Park system can be classified.

Politics/Government-Social/Humanitarian-Recreation (Part 1)

The New Deal was formulated as a response to the despair and privation of the Great Depression. Under the leadership of President Franklin Delano Roosevelt a variety of government programs were devised to address a broad spectrum of problems. Reforms were enacted to stabilize the banking system, secure the right of collective bargaining, regulate business, provide for social security, meet housing needs, and stabalize agriculture. To reduce the growing sense of national despair, a series of relief measures, the "alphabetical" agencies, was developed. The CCC, CWA, FERA, WPA, AAA, FSA, etc., not only provided relief to unemployed workers, farmers, minorities, etc., but it also had a profound impact on the built environment. The WPA, for example, built or improved 600,000 miles of roads, highways, and streets, built more than 116,000 bridges, and constructed or reconstructed more than 110,000 buildings including public libraries, schools, auditoriums, etc. An average of 10 public buildings was built in each county in the nation.

National Register of Historic Places Inventory—Nomination Form

For NPS use only received date entered

Continuation sheet E.C.W. Architecture in Mo. 1

Item number

8

Page

4

One area where the New Deal exercised a profound influence was in the development of national and state parks. Using the Civilian Conservation Corps and later the Civil Works Administration (CWA) and the WPA (Works Progress Administration), hundreds of parks were developed through landscaping and road work and by means of erecting a variety of service, administrative, and recreational buildings and facilities. This infusion of funds and manpower greatly accelerated the development of national and state park systems. This aspect shall receive greater discussion in Parts 2 & 3. Of more immediate concern is the establishment of the CCC.

The CCC, which proved to be one of the most popular of the New Deal programs, was created during the "first hundred days", period of New Deal legislative activity with passage of the Emergency Conservation Work Act of 1933, and was finally disbanded during the early years of WWII to divert resources to the war effort. Its purpose was twofold: to ease the critical unemployment situation for America's young men, and to provide for the conservation of the nation's devastated forest and soil resources. In one of history's most impressive and mobilizations of men, materials, and transportation in a short period of time, in just 37 days, 250,000 young men between the ages of 18 and 25, were in CCC Camps. By 1935 a peak enrollment of 500,000 was reached. By the end of its nine-year history over 3 million young men, including 250,000 WWI veterans, would enroll in the CCC.

A portion of the enrollees' monthly wages were sent home to their families—a total that came to \$123 million in FY 1935—1936 alone. In addition to the skills acquired in the various CCC activities, young men benefitted from exercise and the outdoors. Their educational needs were also provided for in a variety of courses offered after working hours. Histories of the period often mention the renewed sense of hope for their futures as well as that of the nation, and the sense of personal pride that were instilled in the lives of the young men who passed through the CCC.

If the value of the CCC as a relief agency was important, even more so were its accomplishments. The main emphasis of the CCC was forest and soil conservation. Seventy-five percent of all CCC camps (12,119 of a total of 16,953) were administered by the Department of Agriculture, and of these more than half were alloted to activities in national, state, and private forests. W.E. Leuchtenburg has observed that of all the forest planting in the nation's history, more than half was done by the CCC. They constructed 3,470 fire towers, laid 97,000 miles of roads, spent millions of man days fighting forest fires. Under the direction of the Soil Conservation service, 20 million acres were brought under erosion control. Because CCC Camps produced accomplishments of

National Register of Historic Places Inventory—Nomination Form

Ear N	PS usi	a only		
1 01 11				
	seed.			
recei	veu			
oate	entere	ra -		

Continuation sheet E.C.W. Architecture in Mo.

Item number

0

Page

5

lasting value, and gave an economic boost to local areas, the CCC was, perhaps, the most popular of all New Deal programs. It performed a vital service in the conservation of the national resources, helped develop its parks, and produced lasting benefits for its enrollees. It marked the first attempt by the federal government to provide solutions for the problems of youth in an increasingly urban society.

The State of Missouri profited greatly from CCC activity within its borders. By June 10, 1935, Missouri ranked 6th nationally in total numbers of camps, with a total of 88. The average annual number of camps operating in Missouri during the CCC period was 41. Of these 15 were alloted to national and state forests, while 28 were involved in soil conservation activities. The 93,445 enrollees and 8,646 camp officers and supervisors active in Missouri during the life of the CCC built 126 lookout towers, 47,118 erosion control check dams, planted nearly 12 million trees to control erosion, and over 36 million for reforestation purposes. These activities were of profound importance to the development of Missouri's subsequent forestry and erosion control programs. A total of \$71,127,000 was obligated to Missouri while the dependents of enrollees were alloted \$24,174,443.

The accomplishments of the circa 9 camps active each year in Missouri parks shall be discussed shortly in the third section.

Politics/Government-Recreation (Part 2)

Even if it was not the main thrust of the E.C.W. programs, their efforts had an exceptionally significant impact on the development of national and state parks. Of the initial 245 camp allotment to the Department of the Interior in 1933, 70 were allocated to National Parks, 102 to state parks. In the following year those numbers rose to 102 and 263 respectively. At the peak in 1935, 475 CCC camps were at work in state parks, 115 in national parks.

Conrad Wirth who was in charge of E.C.W. park activities in NPS, has stated that the National Parks System benefitted immeasurably. The CCC constructed fire trails, lookout towers and ranger cabins, and provided areas with the best fire protection in the history of the service. The manpower and materials of the CCC led to the construction of many administrative and public use facilities, and also to reforestation and erosion control, roadside improvement, and the restoration of historic sites and buildings. Wirth considered that the CCC was not just a pick and shovel operation; it contributed tremendously to the nation's thought on parks and recreation. The following table summarizes in a concrete way the contribution of the CCC to National and State Parks:

National Register of Historic Places Inventory—Nomination Form

For NPS use only received date entered

Continuation sheet E.C.W. Architecture in Mo. Item number 8 Page 6

ITEM	UNIT	NATIONAL PARKS	STATE PARKS AND RELATED AREAS	TOTAL
Bathhouses	Number	13	152	165
Cabins	Number	14	1,463	1,477
Large dams	Number	0	197	197
Telephone lines	Miles	1,850	1,707	3 , 557
Water lines	Miles	188	635	823
Roads and truck trails	Miles	2,186	5 , 246	7,432
Campground development	Acres	5,310	11,587	16,897
Picnic ground development	Acres	404	5,370	5,774
Fighting forest fires	Man Days	250,000	408,276	658,276
Fire suppression	Man days	414,000	436,823	850,823

In an address delivered at the dedication of the Dr. Edmund A. Babler State Park on October 10, 1938, Department of Interior Secretary Harold L. Ickes noted that since the National Park Service joined hands with the states in 1933, state park acreage had increased by 70 percent. This was the result of an unprecedented action: the establishment for the first time of federal aid to state parks through which the National Park Service provided technical assistance and administrative aid for both immediate park improvements and long range planning. The E.C.W. programs were the vehicle for carrying this agenda to fruition. Through them, the development of state parks received a tremendous impetus. To carry out their supervisory role, the National Park Service divided the county into administrative regions. A federal-state partnership was devised whereby the NPS would provide guidance and supervision through its staff of inspectors, camp superintendents, and various techninicians and foremen, while the Department of Labor handled the enrollee selection process. The camps, each consisting of approximately 200 enrollees, were operated by Army. The states submitted work programs, and acted as procurement agents.

Conrad Wirth noted that the beginning of this new NPS-state partnership was complicated by the eneven rates of development of the various state park systems, where any existed. Many states were not prepared to utilized the proffered manpower and materials because the majority of them had practically no state park system or organization.

Politics/Government-Recreation (Part 3)

Missouri could hardly have been numbered among the states lacking a state park system. Indeed, its 1917 founding by the Missouri State Legislature followed by just a year the establishment of the National Park Service. By the dawn of the New Deal, Missouri's park system had grown to fourteen states parks totaling 38,400 acres.

National Register of Historic Places Inventory—Nomination Form

r	or NP	S use	only		
r	ecelv	ed			
	ate e	ntered	3		

Continuation sheet E.C.W. Architecture in Mo.

Item number

8

Page

_Z

This growth was paralled by that of the state highway system which was established in the same year as the parks system. The accelterated construction of hard surfaced highways opened to the automobile areas in Missouri with the greatest tourist potential. Missouri officials during the 1920's were hardly unaware of the bountiful harvest in tourist trade being reaped by state parks in Florida and California. Early park plans called for a chain of parks through Missouri's rugged and scenic Ozark region. Although this region was long a hunting and fishing retreat, poor roads kept the tourist and resort industry in a state of infancy. Twelve of the first fourteen parks were located in the Ozarks, with only the remaining two, Arrow Rock and Mark Twain being north of the Missouri River. These latter two were also the only historic sites.

As strong as the regional bias of the early state park system was its philosophical committment to the propagation of fish and game. This bias was inherent in its very founding. The state park system was established with a funding base consisting of five percent of the revenue of the state Game and Fish Department. In 1925, its share was increased to 25 percent. It is hardly suprising that the Game and Fish Department felt the primary purpose of the state park system was to establish game and bird refuges, public hunting grounds, fish hatcheries, and public fishing and camping areas. Public recreation areas were incidential to their mission as they perceived it. This was to be expected of a park system financed by sportsmen. Their investment was reflected by the fact that in 1928, 90 percent of state park acreage was devoted to game refuge work.

Still the state park system was growing rapidly in popularity. By 1927, visitation had surpassed the 100,000 mark; by 1931 this peak would rise to 400,000. Only the devestation of the depression could halt this momentum after 1932, when attendance dropped by about 100,000 per year.

It was at this juncture that the New Deal entered the picture. It was to have a profound influence on the future direction of the state park system. This was manifested at many levels, the most basic of which was funding. Of the 29 million dollars spent in Missouri on conservation-recreation between 1933-1937, 95 percent of it came from federal sources. Equally awesome was the infusion of manpower, consisting of the CCC, which arrived in June of 1933 when camps were established in three state parks: Baker, Meramec & Roaring River. Within a year, 4,000 men wold be employed on 40,000 acres. By 1936, ten state parks and three federal Recreational Demonstration Acres had camps active in a variety of tasks from quarrying, to road, bridge and dam construction, to landscaping and trail development, to building a wide variety of service, administrative and recreational buildings and facilities. As a result of the first five years of improvement, two-thirds of Missouri's parks could claim to have been brought up to contemporary standards of park development with adequate roads, sanitary camp sites, lodges and cabins and other facilities.

National Register of Historic Places Inventory—Nomination Form

For NPS use only received date entered

Continuation sheet E.C.W. Architecture in Mo. Item number

Page

8

The Missouri Game and Fish Commission proclaimed in a ca. 1935 brochure that "during the last two years more progress has been made in the development of Missouri's State Parks into public recreational areas....than had been accomplished in the first ten years of the state park system's steady growth". This was hardly an understatement. During that time the system nearly doubled in size, growing from 38,400 to 72,840 acres. Of the 26 state parks that existed by 1938, 20 were developed to some extent by E.C.W. manpower. is might range from a park like Sugar Lake (now Lewis and Clark) which had but one camp for single six month "camp period." Only a stone picnic shelter remains from CCC involvement in that park, while two shelters survive from a single camp period in Van Meter State Park. Usually Missouri parks were allotted several camp periods, and this made possible more extensive development. In some cases, parks that had been in the system for several years received their first large scale development for recreation purposes. This was true at Meramec, acquired in 1927, where trails were laid out and a dining hall, recreation hall, concession building and shelters were built. A similar development campaign was pursued at Roaring River (1924), Montauk (1926) and Bennett Spring (1925). At Sam A. Baker (1926) the extensive development activity that occurred during five camp periods included installation of telephone and water lines, trail development, tree planting, fire fighting, and an ambitious building campaign resulting in bridges, cabins, latrines, a stable and the beginning of the dining lodge (to be completed by the WPA).

WPA (Works Progress Administration) involvement in state parks development was by far less than that at the CCC, but still the WPA made an important contribution. In addition to Sam A. Baker, the WPA supplemented CCC projects at Roaring River (1928) where they built a three story stone and timber dining lodge, and at Arrow Rock (1923) where they built picnic facilities, a bridge and swimming pool, and restored the historic George Caleb Bingham home. They also developed the Montserrat Recreational Demonstration Area (1936), (Knob Noster State Park) creating an artificial lake, service buildings, a park office and two group camps.

Several state parks acquired during the 1930's received major development attention. Notable among these was Washington (1932) where one of Missouri's few black CCC companies left behind after eleven camp periods a legacy of fine rustic stone structures including the dining lodge with its "Thunderbird" motif. Dr. Edmund A. Babler State Park (1937) was one of the greatest beneficiaries of CCC activities. Two companies were active there for a total of 24 camp periods, and during that time completely developed the park.

National Register of Historic Places Inventory—Nomination Form

For NP	S use on	y	
receive			
IECEIV	2 0		
date e	ntered		

Continuation sheet E.C.W. Architecture in MO. Item number 8 Page

Missouri benefited greatly from the New Deal Recreational Demonstration Area program designed to reconvert sub-marginal farm lands to recreational purposes. Of the 46 RDA's, three of them, involving over 25,000 acres, were in Missouri. Montserrat, developed by the WPA, has already been mentioned. The other two, Cuivre and Lake of the Ozarks, were developed by the CCC. During fifteen Camp periods at Cuivre, roads were impoved, quarries dug, trees planted, fires fought, and two large group camps built. At Lake of the Ozarks, three camps spent a total of sixteen camp periods constructing a variety of facilities including group camps, administrative buildings, roads and public beach #1.

These RDA's introduced the concept of group camps to the state park system. In 1946, all three were donated by the federal government to the state park system.

In 1936, the Game and Fish Commission Report stated: "The enormous sums of money spent by the federal and state governments not only proved of great benefit to Missouri from a financial standpoint, but the construction work accomplished will remain indefinitely for the enjoyment of this and future generations of Missourians and visitors to the state". The 342 work relief structures documented in this nomination continue to bear telling witness to the truth of that observation made nearly fifty years ago.

The infusion of the money and manpower of the New Deal had resulted in a greatly improved state park system that was beginning by 1938 to attract a half million visitors annually. But more than that, New Deal activity had changed the very nature of the park system. Its recreational potential had become so vastly expanded that the existing park structure under the Game and Fish Commission could no longer function under its existing mandate.

The time had obviously come for a parting of the ways between sportsmen and advocates of recreation. The 25 percent diversion of game and fish funds to parks had long been agitated against as being unfair to sportsmen. Matters cultimated in 1936 with popular approval of a constitutional amendment to create a new Conservation Commission to regulate wildlife. As no mention of parks was made, the legislature, early in 1937, created a separate State Park Board and repealed the 25 percent diversion in favor of an annual legislative appropriation. All wildlife functions and four parks (mainly game preserves and reciepents of little CCC activity) went to Conservation. All recreational functions and the remaining 19 parks were placed under the direction of the new Park Board. This board more faithfully reflected the new recreational dimension acquired by state parks under the powerful influences of New Deal federal aid programs.

Conrad Wirth has noted that the National Park Service had a broader objective that extended beyond helping states achieve immediate park improvements. They recognized the need for long range planning and the need for a nationwide survey to determine the state of state park systems. In 1936 the Park, Parkway and Recreation Act was passed to assist states in preparing master plans.

National Register of Historic Places Inventory—Nomination Form

For NPS use only received date entered

Continuation sheet E.C.W. Architecture in Mo. Item number

Page 10

8

Missouri participated in this program. In 1938, the Missouri State Planning Board in cooperation with the State Park Board, the National Park Service and the Works Progress Administration, prepared a master plan for Missouri State Parks. This was the first such plan to emerge in the 20 year existence of the system. Thus, not only were the immediate needs of Missouri's State Parks met, but so were its long range needs, as well. The New Deal had left a stronger state park system than it found, reorganized to reflect its newly defined mission, which was laying plans for its future development.

Architecture-Landscape Architecture

The E.C.W. resources in the Missouri State Park System cannot be evaluated independently from the development of the "Rustic Architecture" movement within the National Park Service. From the inception of NPS in 1916, there was a strongly felt need for the involvement of professional landscape architects in park planning and development. Improvements to parks were to harmonize with the landscape, and were to be carried out from a preconceived plan developed with special reference to the preservation of the landscape. From this founding philosophy, the first NPS Rustic designs began appearing in the early 1920's. Not only were new buildings built to harmonize with the immediate environment, but also to harmonize in a cultural sense. To this end pioneer construction techniques began to be employed.

The National Park Service experienced considerable expansion during the generous funding years of the Hoover administration. Not only did this create an enlarged landscape division, but also made possible an extensive building campaign throughout the National Park System firmly rooted in the tenets of rustic architecture. By the early 1930's, serious park master planning had also begyp, further strengthening the influence of landscape architects in park development.

The philosophy which had evolved by that time called for building structures of modest extent, using native materials, which were subordinate to their natural settings and to the large park plan. Its specific tenents have already received extensive discussion in Item 7 of this nomination.

Of more immediate concern at the moment is the influence this philosophy had on the design of the structures built by the E.C.W. programs in the state parks. The E.C.W. programs, mainly the CCC, in the various state parks had been placed from their inception under the supervision of the National Park Service. NPS created a State Park Division which was further subdivided into regions.

National Register of Historic Places Inventory—Nomination Form

For NPS use only received date entered

Continuation sheet E.C.W. Architecture in Mo. Item number

8

Page 11

From the beginning, it was made clear that the same standards for park design and development which had emerged from the NPS landscape division would also govern the emergency conservation work in the state parks. NSP insisted the work go forward based on principles of good land use planning, sound management and development. Federal planners had noticed with concern trends towards substandard planning in some states in the form of unnecessary or poorly designed structures, and lack of planning for developing and maintaining roads, placing water distribution and waste disposal facilities, etc. Conrad Wirth recalled that NPS' implied message to the states was that if they failed to adopt sound planning, development and management practices, CCC camps would be reassigned elsewhere.

The administrative front lines for the state programs were the regions, and the point people for ensuring the NPS standards were met were the camp inspectors.

By 1935, Missouri had been placed in the fifth of eight regions. In that year, an NPS sponsored meeting convened in St. Louis, Mo. There were present the various inspectors and supervisors of the fifth region charged with seeing that NPS park development policies were translated into practice in state park activities. The transciprtion of the meeting provides an interesting insight into the close level of involvement of NPS landscape design professionals in the E.C.W. program in the state parks. In this concentrated three day meeting, the entire range of park planning, design and development was covered.

Herbert Evison, director of the State Park Division, was in attendance and addressed the meeting. Richard E. Bishop, Associate Architectural Engineer for the fifth region, set the tone for the gathering when he stated: "We...have a responsibility for setting a high standard and that is particularly true now when we have so many park men who are trained technicians. The buildings, the grounds, and all the projects we are working on will be seen by millions of people and the work being done now in our state parks will probably influence the trend of much private work". Where quality was concerned, the inspectors were urged to be as firm as possible with state authorities.

The philosophy of park design and rustic architecture that had been maturing for over a decade in the NPS landscape division was faithfully laid out in great detail at the meeting. The foundations of this philosophy were planning and professionalism. It was emphasized that the whole park must be planned in advance of development. Protection of the park itself was the first consideration. A careful analysis of topography must dictate the location of roads, and public, administrative and service areas. Water and waste facilities must be planned in advance. Long term development objectives must be considered along with immediate ones.

National Register of Historic Places Inventory—Nomination Form

For NPS use only received date entered

Continuation sheet E.C.W. Architecture in Mo. Ite

Item number

8

Page 12

The precepts of rustic architecture were strongly emphasized. Buildings should not call undue attention to themselves, but should rather try to fit naturally into their settings. Simplicity of design was a cardinal rule. Three considerations for rustic style were the historical background of an area, use of appropriate materials, and efficient, practical design. Local materials left in a somewhat rough form should be used in building, and for the mid-West those materials were considered to be stone and timber. Designs for cabins and residences should be kept as simple and modest as possible. A statement by Richard Bishop is a fine definition of the rustic style:

If the building seems to fit the park by its attractive relation to the natural topography and if it belongs in the historical setting, it is probably a good design, but if it is strange or peculiar or unnecessarily complicated, it is almost always bad design.

A wide variety of topics were taken up. Major headings were stream control works, including dams, revetment walls and bridges, as well as design and construction of water mains, wells, and sewage treatment works. Use of heavy equipment was discussed. Wildlife and forest management in state parks received attention as did new developments such as youth hostels and organized camping. Problems of bureauracy received their due: personneland financial procedure.

The most often repeated concerns expressed at the conference were with the design of park entrances and with the excessive numbers of park roads being built.

One specific example can illustrate the level of review that park structures received from camp inspectors. The design of latrines was one of a whole variety of concerns in the state park system. The feeling in the program at that time was that not only good sanitary provisions but also provisions for light and fresh air needed to be incorporated into the design of latrines. This conviction as well as others are in evidence in one inspectors critique of a design for a comfort station at Sam A. Baker State Park:

"We are a bit in doubt about the effectiveness of the screens at the entrance. The open trellis, unless pretty well covered would hardly do, and it is none too wide either. Additional ventilation might be desirable if it could be incorporated into the roof construction. Our only aesthetic comment is that the brackets at posts and lintels look, a bit weak and effeminate. A huskier and more rugged effect would seem perferable".

There is no evidence that Missouri officials involved in the park program resisted in any way the control exercised over park development and design by the NPS. On the contrary, if a statement by the Game and Fish Department in the 1935-36 Official Manual is any indication, they whole-heartedly empraced the ideals established by NPS:

National Register of Historic Places Inventory—Nomination Form

For NPS use only received date entered

Continuation sheet E.C.W. Architecture in Mo. Item number

Page 13

8

[in the work being directed by the NPS], Nature is disturbed as little as possible and then only in such areas as are set aside for use and enjoyment by park patrons at no expense to them...The landscape architects do their work in such a naturalistic manner that it is never suspected that man has influenced nature. The architects blend their building into their settings so that they intrude as little as possible into the scenic picture and yet fulfill their utilitarian and functional purpose. The engineers soften the lines of their constructions so that they accord more nearly with nature's engineering and yet adequately fulfill their intended purpose. The foresters, the wild-life technicians, and other experts combine their efforts toward the fullfillment of a unified program.

The well supervised, labor intensive nature of the emergency conservation work in Missouri's parks was as important to the enduring quality to the resources that were built as were the mature and strictly enforced design policies of the National Park Service. The average of 200 workers assigned to each CCC camp garanteed the availability of a sizable labor pool for park work. The photographs that accompanied work reports invariably depicted large crews of young men at work. Without these crews, the enormous amount of stone work employed in the construction of this period, and the quarrying necessary to produce it, could not have been otherwise accomplished without prohibitive expenses. The same can be said for the timber work is well.

This intensive concentration of labor was evident not only in the extent but also in the quality of the construction produced. Excellent supervision is everywhere evident in the stone and timber work executed throughout the system. At its best, it achieved a genuine distinctiveness which can be noticed in numerous small details such as the trout chandliers in the dining lodge at Bennett Spring, the sensitive exterior and interior use of the thunderbird motif in the dining lodge at Washington State Park, or the acorn-drop trusses in the dining hall at Camp Pin Oak at Lake of the Ozarks State Park. Pioneer hewn log techniques were employed in several structures at the Lake of the Ozarks (RDA) State Park to achieve a sense of continuity with the folk building traditions of the area.

Even the less dramatic structures such as the numerous intentionally simple frame over night cabins show a sensitivity to the rustic ideal with their rock faced concrete footings, small porches and rough sawn siding.

If subsequent work of comparable quality cannot be encountered in the Missouri state park system, it is in large measure because the modern equivalent of the large work crews of CCC or WPA workers are no longer available to lavish the time and energy necessary to produce it.

OMB No. 1024-0018 Exp. 10-31-84

NPS Form 10-900-a

United States Department of the Interior National Park Service

National Register of Historic Places Inventory—Nomination Form

For NPS use only received date entered

Continuation sheet E.C.W. Architecture in Mo. Item number

Page 14

8

At the 1935 inspectors conference in St. Louis, Richard Bishop announced that he had collected pictures of projects in Illinois, Kentucky, Missouri and Indiana to submit to the Washington office architect, Albert Good, as good design examples for a proposed publication on park rustic architecture. When this three volume work, Park and Recreation Structures, appeared in 1938, there were indeed several Missouri examples included: cruciform picnic shelter at Babler State Park, the overlook shelters at Meramec and Washington State Parks, and two arched bridges at Bennett Spring State Park. structures were obviously considered to embody the rustic design principles NPS had promulgated. But many other Missouri examples could have effectively been substituted for the ones that were selected. Many fine shelters, bridges, lodges, cabins and other structures were erected in Missouri state parks, all of which were faithful expressions of the rustic ideal. This was no less true of the deliberately plain cabins and residences or the utilitarian but unobtrusive service buildings. All these buildings had their predetermined place and appearance in accordance with dictates of an over-all park plan. All of the representative classes of structures included in this nomination are equally important to the understanding of the level of park planning and development which had evolved in the Missouri state park system under the quidance of the National Park Service during the New Deal era (and because of it). The authors of National Park Service Rustic Architecture stated that buildings constructed in state parks under the Emergency Conservation Work program were one of the major culminations of the National Park Service rustic architecture movement. It is therefore important that the rustic architecture in state park systems such as Missouri's be thoroughly evaluated. This is essential if park rustic architecture movement of the 1920's and 1930's is to be fully comprehended and appreciated. Missouri's emergency conservation work resources are a valuable and historically important asset to our park system and an important expression of a set of architectural and landscape design ideals which profoundly influenced the conservative image of modern parks-"an image that for better or worse still dominates the public's park expectations to a much larger degree than is generally appreciated."

National Register of Historic Places Inventory—Nomination Form

For NPS use only received date entered

Continuation sheet

E.C.W. Architecture in Mo. State Parks T.R.

Item number

8

- 1. Donald S. Howard, <u>The WPA and Federal Relief Policy</u> (New York: Russell Sage Foundation, 1943), Chapter V.
- 2. Fred E. Leake and Ray Carter, "Roosevelt's Tree Army, A Brief History of the Civilian Conservation Corps," (Carmichael, CA: National Association of Civilian Conservation Corps Alumni, nd.) np.; Conrad L. Wirth, Parks, Politics, and the People (Norman: University of Oklahoma Press, 1980), p. 146; John A. Salmond, The Civilian Conservation Corps, 1933-1942: A New Deal Case Study (Durham, NC: Duke University Press, 1967) pp. 37, 63.
- 3. Salmond, Chapter 7 and 8; Wirth Chapters 5 and 6.
- 4. Wirth, p. 127; Leuchtenburg quote in Salmond, p. 121; Leake and Carter.
- 5. Perry H. Merrill, <u>Roosevelt's Forest Army: A History of the Civilian Conservation</u> Corps, 1933-1942. (Montpelier, Vt., 1981), p. 144.
- 6. Wirth, 127
- 7. Wirth, p. 147-151, table on page 145.
- 8. Harold L. Ickes, "Our Expanding State and National Parks," delivered at Chase Hotel, October 10, 1938, np; Salmond, chapter 4; Wirth chapter 5.
- 9. Wirth, p. 150
- 10. "Chronicle of the Missouri State Parks System," in A State Plan for Missouri (Missouri State Planning Board in cooperation with the Missouri State Park Board, United States Department of Interior and the Works Progress Administration, 1938), p. 10.
- 11. "Chronicle", pp 2-10.
- 12. Ibid, p. 8.
- 13. Ibid, p.11.
- 14. Ibid, pp. 12-17.
- 15. "Missouri's Parks and Playgrounds" (Jefferson City: Missouri State Game and Fish Department, nd.) np.; chronicle, p. 13.

National Register of Historic Places Inventory—Nomination Form

For NPS use only received date entered

Continuation sheet

E.C.W. Architecture in Mo. State Parks T.R.

Item number

8

- 16. Chronicle, p. 13; It will be noted that the E.C.W. activities in 6 parks are not included in this nomination. The reasons are that Chesapeake State Park (which received but one camp period) was transferred to the Conservation Commission in 1937 while Big Spring and Alley Spring State Parks were transferred to the National Park Service in 1970. The E.C.W. resources at Big Springs were placed on the National Register in 1981 as the Big Spring Historic District. Pershing, and Big Lake State Parks were considered to no longer possess register-worthy resources. The remaining state park, Big Oak Tree, received no E.C.W. activity.
- 17. This information was compiled from materials in the archives, Division of Parks and Historic Preservation, Mo. Department of Natural Resources, and the National Archives, Washington, D.C., record group 79, Recreation and Planning and State Cooperation Division.
- 18. Missouri State Game and Fish Commission Report, 1936, cited in chronicle, p. 12.
- 19. Chronicle, p. 13-17. Seguiota, Chesapeake, Indian Trail and Deer Run State Parks were transferred to the Conservation Commission.
- 20. Wirth, 118, 147-151.
- 21. See <u>A State Plan for Missouri, op. Sit</u>. in Archives, Division of Parks and Historic Preservation, Missouri Department of Natural Resources.
- 22. William C. Tweed, Laura E. Soulliere, and Henry G. Law, <u>National Park Service Rustic Architecture: 1916-1942</u> (National Park Service Western Regional Office, Division of <u>Cultural Resource Management</u>, 1977), Chapter 2.
- 23. Ibid, chapter 4.
- 24. Ibid, p. 75-76; Wirth, 112-113.
- 25. Meeting of Fifth Regional Staff State Conservation Work; St. Louis, Mo., May 4,5 & 6, 1935, pp. 44, 57, 66.
- 26. Ibid, pp. 65-74.
- 27. Ibid, p. 66.
- 28. Ibid, pp. 1-130.
- 29. Ibid, pp. 16, 69-70.

National Register of Historic Places Inventory—Nomination Form

For NPS use only received date entered

Continuation sheet

E.C.W. Architecture in Mo. State Parks T.R.

Item number

8

- 30. Ibid, p. 70; C.A. Doland to Emmitt T. Reid, August 2, 1934, Archives, Division of Parks and Historic Preservation, Department of Natural Resources.
- 31. Official Manual of the State of Missouri (1935-1936) pp. 719-720.
- 32. Meeting of Fifth Regional Staff, p. 72; Albert H. Good, <u>Park and Recreation</u>
 Structures (United States Department of Interior, National Park Service, 1938) Part 1, pp. 193, 199; Part II, pp. 6, 100-101.
- 33. National Park Service Rustic Architecture, pp. 91,106.

9. Major Bibliographical References

See continuation sheets.

10. Geograph	nical Data	See data on dist	ricts and properties.	
Acreage of nominated property Quadrangle name See dist	_ Approximately			
Quadrangle name See dist	ricts and proper	cties nominated.	Quadrangle scale Various.	
UTM References (See data	on districts an	nd properties nomina	ited,)	
A		В		
Zone Easting	Northing	Zone Eas	ting Northing	
E		F L L		,
G		H		
Verbal boundary description	n and justification			
See data o	n districts and	properties nominate	ed.	
List all states and counties	for properties over	rlapping state or county	boundaries See continuation	shee
state	code	county	code	
state	code	county	code	
11. Form Pre	nared Ry			
Department Prganization Historic P	enny and Bonita of Natural Reso reservation Prog	urces	November 7, 1984	
street & number P.O. Box 1	76	telepho	ne 314/751-4096	
ity or town Jefferson	Ci ty	state	Missouri	
12. State His	toric Pres	ervation Off	icer Certification	
The evaluated significance of the	nis property within the	state is:		
national	X_ state	local		
As the designated State Histori 665), I hereby nominate this pro according to the criteria and pro	perty for inclusion in t	the National Register and c	reservation Act of 1966 (Public Law 89– ertify that it has been evaluated	
State Historic Preservation Offi	cer signature	An Karel		
John Karel, Direct officer, Division	or & Deputy Stat of Parks and His	e Historic Preserva toric Preservation	tion date 12/27/84	
For NPS use only			,	
I hereby certify that this p	roperty is included in t	the National Register	, , ,	
Bith Grosvena			date 3/34/85	
Weeper of the National Reg	ister		/, /	
Attest:			date	
Chief of Registration				

National Register of Historic Places Inventory—Nomination Form

S.,	NĐ	S us	a on	lv		
				•		
	elv	e:0				
60	e e	nter	ea			

E.C.W. Architecture in

Continuation sheet Mo. State Parks T.R.

Item number

9

Page

1

Bennett Spring Bugle Brice, Missouri, June 28, 1935. Brandle, Annabeth and G.A. Bruder, Jr. "The History of Sherwood Forest Camping Service, Inc. " Typscript, copy on file at DNR.

Brewer, Wanda Eve. Roaring River Realties, Kansas City, Mo.: Lowell Pr. 1973.

Caldwell, Dorothy J. "Missouri's National Historic Landmark: Village of Arrow Rock, George Caleb Bingham Home," published by the Friends of Arrow Rock, Inc., 1968.

Cassville Democrat, January 25, 1940.

Cassville Republican, January 25, 1940.

Cohen, Stan. The Tree Army: A Pictorial History of the Civilian Conservation Corps, 1933-1942. Missoula, Mt.: Pictorial Histories Publishing Co., 1980.

"The Conservation Progam at Work," in Missouri Magazine July-August 1933, p. 12.

"Cuivre River Recreational Demonstration Area, Troy, Missouri," draft on file at DNR.

Daily Democrat-News, Marshall, Mo., June 5, 1937.

Denslow, William Rayi. Centennial History of Grundy County, Missouri 1839-1939. Trenton, Mo. 1939.

Elgin, Robert L. "Restoration Plan Bingham House Arrow Rock State Park," 1963, typescript on file at DNR.

Federal Security Agency. "Civilian Conservation Corps: A Brief Summary of Certain Phases of the CCC Program -- Missouri, April 1933 - June 30, 1942. " 1942.

Foley, Mary Mix. The American House. New York: Harper & Row, 1980, p. 57.

Godsey, Townsend. "Missouri's State Parks in the Making," in Missouri Magazine, February 1934 pp. 5-8.

. The State Parks of Missouri. Jefferson City, Mo.: Missouri Game and Fish Department, 1931.

Good, Albert Houghton. Park Structures and Facilities, prepared by the U.S. Department of the Interior and National Park Service. Rahway, N.J.: Quinn and Boden, 1935.

. Park and Recreation Structures. Washington, D.C.: GPO, 1938.

National Register of Historic Places Inventory—Nomination Form

For NPS use only
received
date entered

E.C.W. Architecture in **Continuation sheet** Mo. State Parks T.R.

Item number

9

Page

2

Grow, Maureen (Mrs.). Interview May 23, 1984, in Trenton, Missouri.

Hamilton, Jean Tyree. Arrow Rock: <u>Where Wheels Started West</u>. Centralia, Mo.: Guard Printing and Publishing, 1972.

Horner, Irene, Roaring River Heritage. Cassville, Mo.: Litho Printers, 1978, pp. 33-48.

Howard, Donald S. The WPA and Federal Relief Policy. New York: Russell Sage Foundation, 1943, Chapter V.

Ickes, Harold L. "Our Expanding State and National Parks," delivered at Chase Hotel, October 10, 1938.

"The Jacob L. Babler Outdoor Education Center for the Handicapped: A Special Place for Special People," Division of Parks and Recreation, Department of Natural Resources, Jefferson City, Mo., n.d.

Kansas City Star, June 13, 1937.

Lake of the Ozarks Area Council of the Arts. 50th Anniversary Bagnell Dam 1931-1981, n.p., n.d

Lange, Howard L. The CCC: A Humanitarian Endeavor During the Great Depression. New York: Vantage Press, 1984.

Leake, Fred E. and Ray Carter, "Roosevelt's Tree Army, A Brief History of the Civilian Conservation Corps," Carmichael, California,: NACCCA, n.d.

McCanse, Keith. Annual Report of the State Game and Fish Commissioner to the Honorable Sam A. Baker, Governor of the State of Missouri, for the Year Ending December 31, 1925, Jefferson City, Mo., 1925.

"Mark Twain: A Missouri Legend,: in Spotlighting Missouri, May 1960

"Meramec State Park" flyer. Jefferson City, Mo., n.d.

Merrill, Perry H. <u>Roosevelet's Forest Army</u>: <u>A History of the Civilian Conservation Corps</u>.

Montpelier, Vermont, 1981.

Continuation sheet

United States Department of the Interior National Park Service

National Register of Historic Places Inventory—Nomination Form

Mo. State Parks T.R.

E.C.W. Architecture in

Item number

9

For NPS use only received date entered

- Missouri: A Guide to the "Show Me" State, compiled by the Workers of the Writers' Program of the Works Projects Administration in the State of Missouri. New York: Duell, Sloan and Pearce, 1941.
- Missouri Department of Natural Resources, Division of Parks and Historic Preservation. Archives. (In-house).
- Missouri Game and Fish Department. <u>Missouri's Parks and Playgrounds</u>, an Outdoor Wonderland. Jefferson City, 1946.
- Missouri-Kansas District Civilian Conservation Corps Area Fort Leavenworth, Kansas, n.p., 1937
- The Missouri Magazine, August 1931, Pershing Military Park Edition, pp. 7-17.
- Missouri State Planning Board. A State Plan for Missouri: Manual of Missouri State Parks
 Attendance and Use Data 1938, typescript on file at DNR.
- "Missouri's State Park System," typescript, draft, on file at DNR (1970).
- "Missouri's State Parks System April 9, 1917 April 9, 1980," draft on file at DNR.
- National Park Service. Branch of Recreation, Land, Planning and state cooperation. Project reports on CCC Projects in state and local parks, 1933-1937. National Archives & Records Service.
- National Park Service. Meeting of fifth Regional Staff State Park Conservation Work. Inspectors Land Program Personnel. St. Louis, Mo., May 4,5,6, 1935.
- National Park Service. Western Regional Office. Cultural Resource Management. <u>National Park</u> Service Rustic Architecture 1916-1942. February 1977.
- Nixon, Edgar B., ed. <u>Franklin D. Roosevelt & Conservation 1911-1945</u>, 2 vols. Hyde Park, N.Y. General Services Administration, 1957.
- Organized Group Camps Missouri State Parks Mo. State Park Board, 1971.
- Petition protesting assignemnt of a black CCC company to Mark Twain State Park in 1939, on file at DNR.

National Register of Historic Places Inventory—Nomination Form

received date entered

For NPS use only

E.C.W. Architecture In

Continuation sheet Mo. State Parks T.R.

Item number

9

Page 4

Petition supporting assignment of a black CCC company to Mark Twain State Park in 1939, on file at DNR.

Pope, Rowena May. The Hungry Years. Circle Pines, Montana: Bold Blue Jay Press, 1982.

Roaring River Ripples, January 28, 1983.

Rucker, B.H. "A Project in Historic Archaeology: The Bingham House, August 4, 1963." typescript on file at DNR.

Salmond, John A. The Civilian Conservation Corps, 1933-1942: A New Deal Case Study. Durham, N.C.: Duke University Press, 1967.

"Sam A. Baker State Park," flyer, n.d.

"Sam A. Baker State Park Camp SP-5 and WC-4: CCC Work Accomplished under the supervision of the National Park Service June 22, 1933 to October 18, 1935 ERA January 20, 1936 – January 31, 1938," unpublished document on file at DNR.

Schlesinger, Arthur M., Jr. The Coming of the New Deal. Boston: Houghton Mifflin, 1958.

Sloane, Eric. An Age of Barns. New York: Funk and Wagnall's 1966.

Spirit of 740, Sam A. Baker State Park, June 15, 1935.

Suroski, A. J. "The Story of the Company," typescript history of CCC Co. 3746, Arpil 16, 1935 to January 3, 1936. (at Lake of the Ozarks State Park, on file at DNR.

Tilden, Freeman. The State Parks: Their Meaning in American Life. New York: Alfred A Knopf, 1962

Troy Free Press & Silex Index, October 13, 1982.

Turnbull, Olin, interview conducted by Marjorie Evans, Janaury 24, 1976.

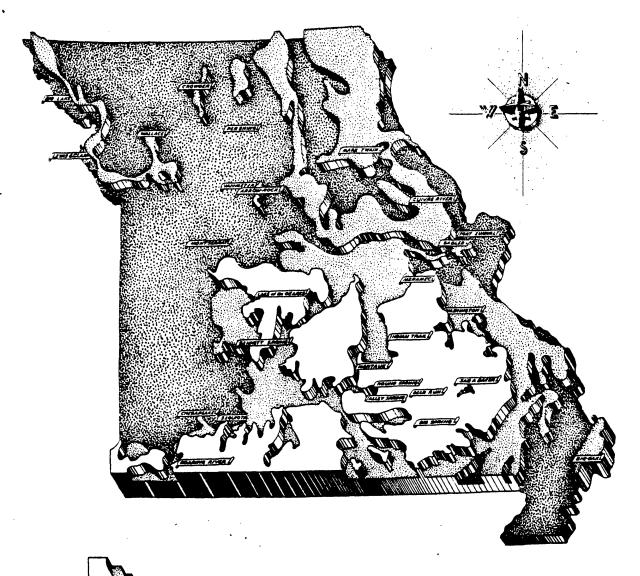
Van Ravensway, Charles. "Arrow Rock, The Story of a Town Its People and Its Tavern," reprinted from Missouri Historical Society Bulletin 1959. On file at DNR.

Wirth, Conrad L. Parks, Politics, and the People. Norman: University of Oklahoma Press, 1980.

Wood, Jack. "Jacob Babler: His Contribution to the State Park Movement in Missouri,: in Missouri Historical Society Bulletin (July 1959), pp. 285–295.

Ye Olde Goldbrickers Journal, August 1939 (V. 4&8), Co. 3771, SP-13, Troy, Mo.

LANDS SUITABLE FOR RECREATION



SUBMARGINAL LAND OF OUTSTANDING SCENIC VALUE CONTAINING 90% OF THE GREAT SPRINGS AND MANY CLEAR STREAMS BEST ADAPTED FOR CONSERVATION AND RECREATION.

MARGINAL LAND OF LIMITED SCENIC VALUE SUITED TO FOREST PRODUCTION AND RELATED USES.

LAND OF HIGH AGRICULTURAL VALUE WITH FEW AND SCATTERED SCENIC ATTRACTIONS.

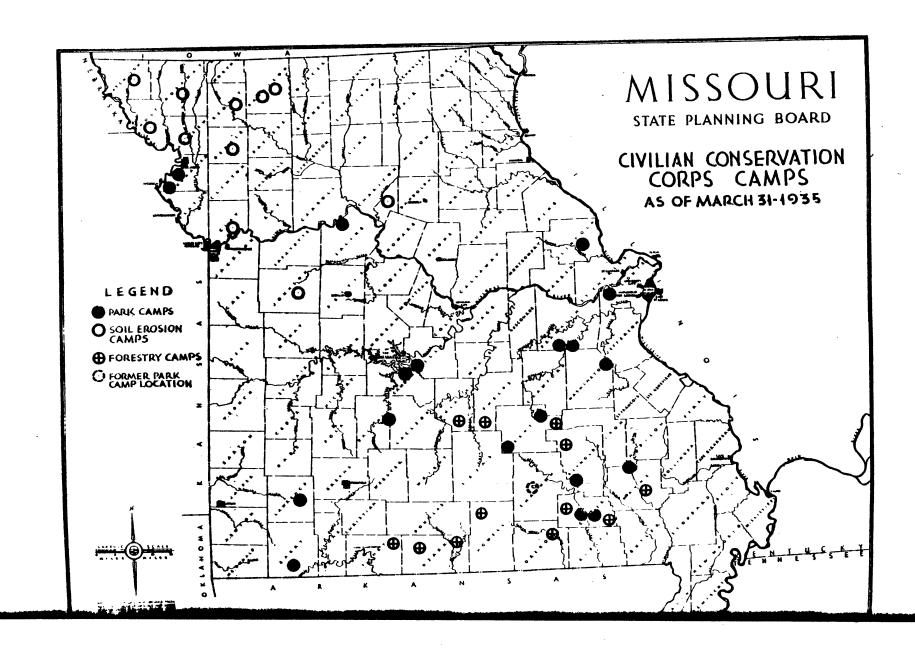
EMERGENCY CONSERVATION WORK ARCHITECTURE IN MISSOURI STATE PARKS, 1933-1942, THEMATIC RESOURCES

Source:

Missouri State Planning Board. Park, parkway, and recreational area study. 1936. P. 10.

Map of Missouri, showing marginal and sub-marginal farmlands suitable for recreational development.

Exhibit #1 of 6



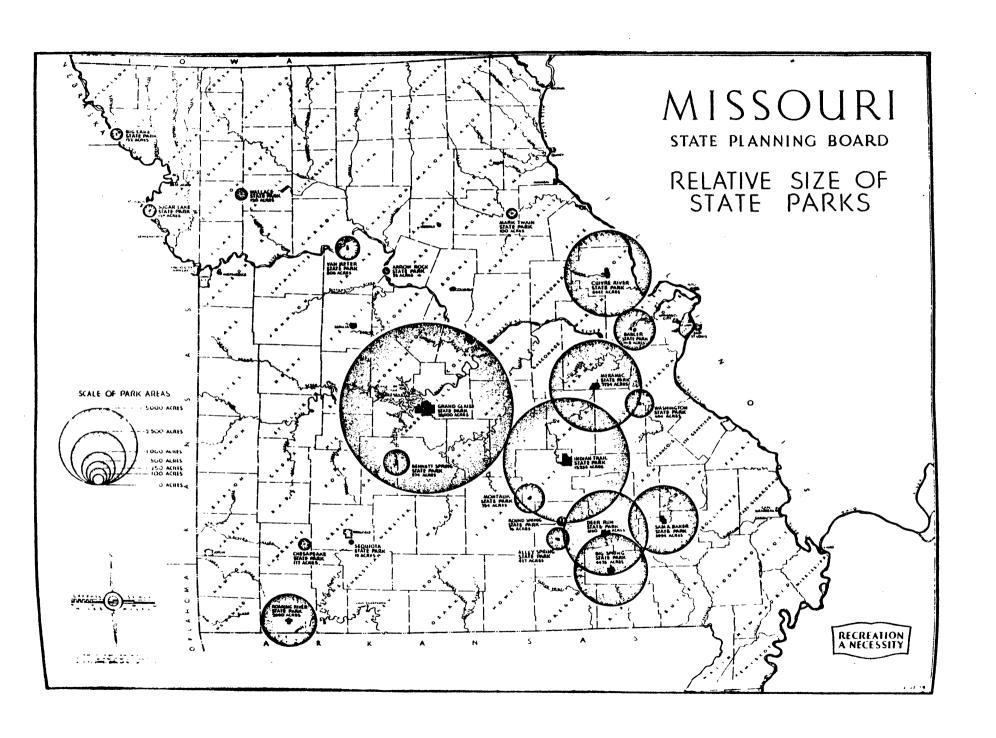
EMERGENCY CONSERVATION WORK ARCHITECTURE IN MISSOURI STATE PARKS, 1933-1942, THEMATIC RESOURCES

Source:

Missouri State Planning Board.
Facts, Findings and Recommendations
on State Planning for Missouri,
April 15, 1935, Plate 84.

 ${\tt Map\ of\ Missouri\ showing\ locations\ of\ CCC}$ camps as of March 1935.

Exhibit #2 of 6



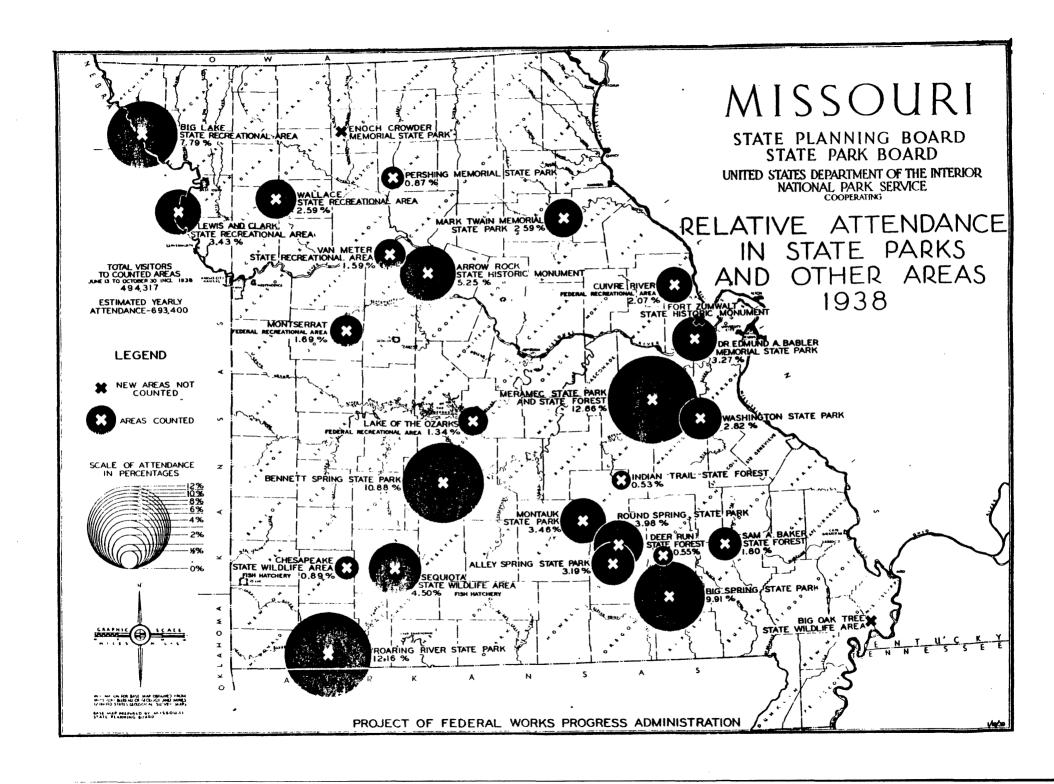
EMERGENCY CONSERVATION WORK ARCHITECTURE IN MISSOURI STATE PARKS, 1933-1942, THEMATIC RESOURCES

Source:

Missouri State Planning Board Facts, Findings and Recommendations on State Planning for Missouri, April 15, 1935, Plate 72

Map of Missouri indicating relative size of state parks.

Exhibit #3 of 6



EMERGENCY CONSERVATION WORK ARCHITECTURE IN MISSOURI STATE PARKS, 1933-1942, THEMATIC RESOURCES

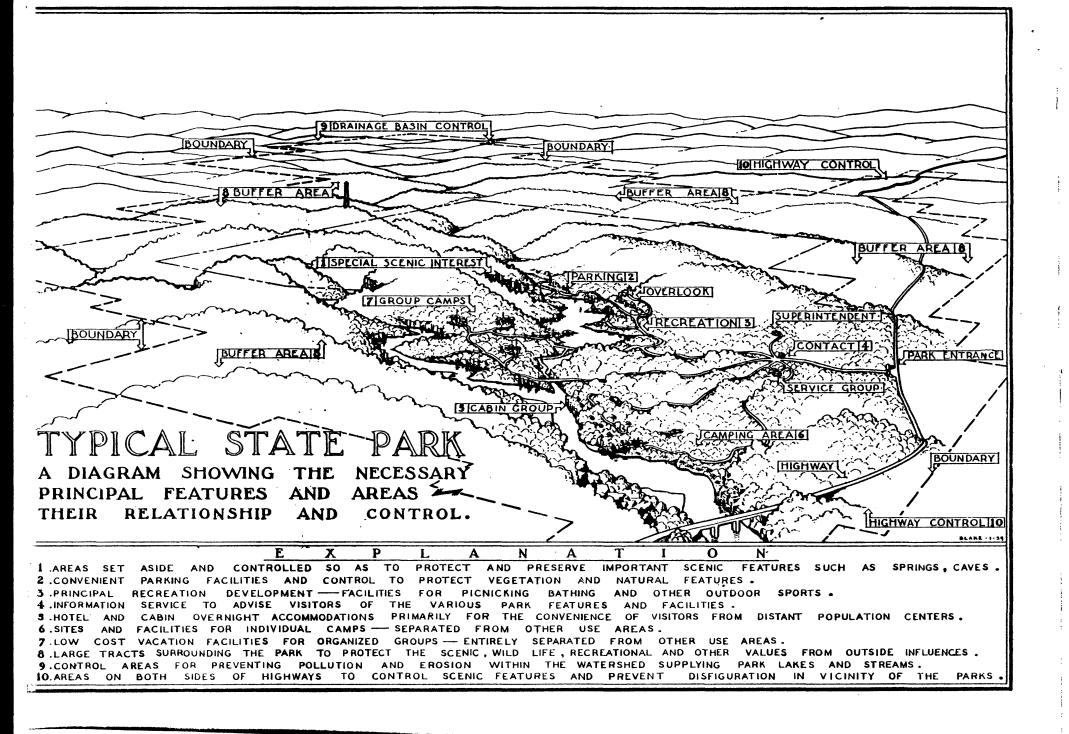
Source:

Missouri State Planning Board Park, parkway, and recreational

study, 1936, p. 20.

Map of Missouri showing locations of and relative attendance in state parks and other recreational areas.

Exhibit #4 of 6



EMERGENCY CONSERVATION WORK ARCHITECTURE IN MISSOURI STATE PARKS, 1933-1942, THEMATIC RESOURCES

Source: Missouri State Planning Board

Park, parkway, and recreational

area study, 1936, p. 22.

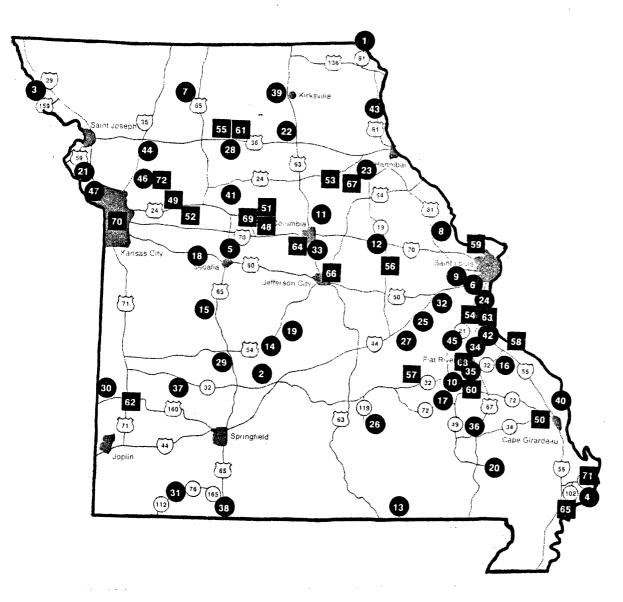
Diagram showing basic plan for a typical state park development project.

Exhibit #5 of 6



Missouri Department of Natural Resources

Division of Parks and Historic Preservation



STATE **PARKS**

- Battle of Athens
- Bennett Spring Big Lake
- Big Oak Tree
- Bothwell
- Castlewood
- 7. Crowder

- 8. Cuivre River
- Dr. Edmund A. Babler Memorial
- 10. **Elephant Rocks**
- 11. Finger Lakes
- 12. Graham Cave
- 13. Grand Gulf
- 14. Ha Ha Tonka
- 15. Harry S Truman
- 16. Hawn
- 17. Johnson's Shut-Ins
- 18. **Knob Noster** 19.
 - Lake of the Ozarks
 - 20. Lake Wappapello
 - 21. Lewis and Clark
 - 22. Long Branch
 - 23. Mark Twain
 - 24. Mastodon
 - 25. Meramec
 - 26. Montauk
 - Onondaga Cave

- 28. Pershing
- 29. Pomme de Terre
- Prairie
- Roaring River
- Robertsville
- 33. Rock Bridge Memorial
- 34. St. Francois
- 35. St. Joe
- 36. Sam A. Baker
- 37. Stockton


- 38. Table Rock
- 39. Thousand Hills
- 40. Trail of Tears
- Van Meter
- 42. Victoria Glade
- 43. Wakonda
- 44. Wallace
- 45. Washington
- 46. Watkins Mill
- Weston Bend



- Arrow Rock
- Battle of Lexington 50.
- Bollinger Mill 51. Boone's Lick
- Confederate Memorial

- Union Covered Bridge
- Sandy Creek Covered Bridge
- 55. Locust Creek Covered Bridge
- 56. Deutschheim
- 57. Dillard Mill
- 58. Felix Valle Home
- 59. First State Capitol
- 60. Fort Davidson 61. Gen. John J. Pershing Boyhood Home
- 62. Harry S Truman Birthplace

- 63. Gov. Daniel Dunklin's Grave
- 64. Jewell Cemetery
- 65. Hunter-Dawson Home
- 66. Jefferson Landing/Capitol Complex
- Mark Twain Birthplace and Museun 67. Missouri Mines
- Sappington Cemetery
- 70. Thomas Hart Benton Home and Stu
- Towosahgy 71.
 - Watkins Woolen Mill



EMERGENCY CONSERVATION WORK ARCHITECTURE IN MISSOURI STATE PARKS, 1933-1942, THEMATIC RESOURCES

THE STATE PARKS AND STATE HISTORIC SITES OF MISSOURI IN 1984

Source:

Department of Natural Resources Division of Parks and Historic

Preservation

Jefferson City, Missouri

Exhibit #6 of 6

National Register of Historic Places Inventory—Nomination Form

For NPE use only
received UN 18 1985
date entered

Continuation sheet

Item number

Page

Multiple Resource Area Thematic Group

dnr-11

tai	te <u>Barry County, MISSOURI</u>	<u>.</u>		
Ion	nination/Type of Review			Date/Signatúre
•	Camp Smokey/Company 1713 Historic District	Substantive Reviet	Keeper Attest	Beth Grosvena 2/26
•	Roaring River State Park Dam/Spillway	Enterolled Meterial Medical	lan.	HelausByen 2/
<i>'</i>	Roaring River State Park Deer Leap Trail	Substantive Review		Beth Grovena 2/26,
	•	•	Attest	100
·	Roaring River State Park Hotel	mountive Review	Keeper	Dy 1/2 44
,	Hoter		Attest	
	Roaring River State Park Shelter Kitchen No. 2 and	#####################################	Keeper	Both Groven of
	Rest Room		Attest	
•	Roaring River State Park Bat House	h Substanting Movi		Ony Trops
			Attest	
	Roaring River State Park Honeymoon Cabin	A TOP TO	-	Bith Grovena Sp
			Attest	
•	Sugar Lake State Park Open Shelter	Santa Comment Manager of	Keeper	Albred Jen 2/2
			Attest	
_	Lake of the Ozarks Recreation Demonstration Area Shelter		-	Bet Girouna 2/26,
	at McCubbin Point		Attest	1 1
).	Lake of the Ozarks Recreation Demonstration Area Barn/Gar in Kaiser Area	nal Fiftered in the	v K éeper	Silveres 3/2

National Register of Historic Places Inventory—Nomination Form



Continuation sheet

Item number

Page

Nan	ne ECW Architecture in Mi	ssouri State Parks	1933-1942	Thematic Resources
Stat	e Missouri			
Non	nination/Type of Review	The second secon		Date/Signature
* ¹ 11.	Lake of the Ozarks Recrea Demonstration Area Risi	,	Keeper	Beth Growing 3/36/
	Shelter		Attest	
12.	Lake of the Ozarks State Camp Rising Sun Recreat	Park ion		The May 3/20
	Hall		Attest	1 8 = 1
ν 13.	Lake of the Ozarks State Camp Clover Point Recre	Substantive Reviewant Park action	Keeper	On Mas 41
	Hall		Attest	
14.	Camp Hawthorne Central Ar District	ea Estered in the Mational Regist	Keeper	DeliverByen 2/28/
		•	Attest	
15.	Camp Pin Oak Historic Dis	trict.	Keeper	Beth Growing 4/21/8.
			Attest	
16.	Lake of the Ozarks State Highway 134 Historic Di	etrict		Beth Grovena 3/20/85
		Commence of the Medical	Attest	
U 17.	Bennett Spring State Park Hatchery-Lodge Area His		Keeper	J 77001
		Substantive Leview	Attest	AUCTON SHIPS
18.	Bennett Spring State Park Shelter House and Water		Keeper	Achoren 3/28/
	Gauge Station	Metional Register	Attest	
19.	Old Mill at Montauk State Park	Sanakaloù k ya K avi s v	Keeper	Beth Gresvens 6/03/8
			Attest	,
20.	Montauk State Park Open	Edical In the		Selvres Byun 2/2
	Shelter	Mational Register	Attest	

National Register of Historic Places Inventory—Nomination Form

For NPS use only
JAN 18 1985
received
date entered

Continuation sheet

Item number

Page

Nam	e ECW Architecture in Missouri State Parks 1	1933-1942	Thematic Resources
Stat	e Missouri		
Nom	ination/Type of Review	•	Date/Signature
21.	Dam and Spillway in the Hatchery Area at Montauk State Park Substantive Revi	Keeper !⊕₩ Attest	Boll Grovena 2/24/85
22.	Meramec State Park Lookout House/Observation Tower		Helour Byen 2/2 8/85
d 23.	Meramec State Park Shelter Substantive Review	⊮Keeper	Bith Grovena 2/36/85
24.	Meramec State Park Pump House	Attest Keeper	Selvus Byen 2/28/85
25.	Crowder State Park Vehicle Bridge Substantive Review	Attest Keeper Attest	Any Alle
νυ 26.	Montserrat Recreational Demonstration Area Rock Bath House	Keeper Attest	Ay Han 7/1/2
^{(27.}	Montserrat Recreation Demonstration Area Dam and Spillway Substantive Review	Keeper Attest	Jy J Jos 1/85
, < 28.	Montserrat Recreational Demonstration Area Warehouse #2 and Workshop Substantive Mevicon	Keeper Attest	Any 1 Top 3/4/85
;3 29.	Montserrat Recreation Demonstration Area Bridge	Keeper Attest	Dy 7 /2/1/81
	Montserrat Recreation Demonstration Area Entrance Portal	Keeper Attest	Ay 340
	Substantive Review	Accest	

National Register of Historic Places Inventory—Nomination Form

For NPS use only received JAN 1 8 1985 date entered


Continuation sheet

Item number

Page

Stat	e <u>Missouri</u> Missouri	:	
Nom	ination/Type of Review	Date/signatus	
31.	Camp Shawnee Historic District	Keeper A	4
		Attest	
32.	Camp Sherwood Forest Historic District	Keeper /	1
		Attest	
33.	Cuivre River State Park Administrative Area	Keeper 7	2
	Historic District	Attest	_
34.	Mark Twain State Park Picnic Shelter at Buzzard's Roost	Keeper /	
		Attest	
35.	Arrow Rock State Historic Site Lookout Shelter	Keeper Beth Consvens	2/
		Attest	<u>_</u>
36.	Arrow Rock State Historic Site Open Shelter **Tational Register**	freeper Helonesbyen.	2/
	NECTOR	Attest	
37.	Arrow Rock State Historic Site Grave Shelter Substantive February	Keeper Bitt Gravena 2/3	7
		Attest	
38.	Arrow Rock State Historic Site Bridge Substantive Review	Keeper	?
		Attest	
39.	Van Meter State Park Combination Building	Keeper Beth Grovena 3/3	7/
	COMPINACION DUITAGING "	Attest	
40.	Van Meter State Park	Keeper SelversByen 2	12
	Shelter Building National Register	Attest	

National Register of Historic Places Inventory—Nomination Form



Continuation sheet

Item number

Page

Na		ssouri State Parks 19	33-1942	Thematic Resources
Sta	te Missouri			
	mination/Type of Review MEdmund A. Babler Memorial	Substantive Meview		Date/Signature
41. 0	State Park Historic Dist	rict	Keeper Attest	Beth Growena 0/31/85
⊘ 42.	Washington State Park CCC Historic District	Substantive Review	Keeper	Ay 2 141
43.	Sam A. Baker State Park Historic District	Substantive Review	Attest Keeper	Beth Grosvena 3/37/85
44.	Pin Oak Hollow Bridge	Estational a mevie.	Attest Keeper	Beth Grovena 9/13/83
45.	Meramec State Park Beach Are	ea Hidtoric District	Attest Keeper	12/6/91
46.			Attest Keeper	
			Attest	
47.			Keeper Attest	
48.			Keeper	
49.		·	Attest Keeper	
50			Attest	-
50.	•		Keeper Attest	