United States Department of the Interior Heritage Conservation and Recreation Service

National Register of Historic Places Inventory—Nomination Form

For HCRS use only received FEB 1 6 1982 data entered APR 2 1982

Sec	e inst	ructions	in How to	Complete	National	Register	Forms
Ту	oe all	entries-	-complete	applicable	e sections	s Č	

1. Name

historic Ant	tebellum Homes in E	utaw hemati	e Resources	
and/or common				
2. Loca	ation			
street & number	see individual in	nventory sheets		not for publication
city, town E	utaw and vicinity	vicinity of	congressional district	7
state A	labama cod		Greene	code 063
	sification			
Category district _X building(s) structure site object	Ownership public _X_ private both Public Acquisition in process being considered	Status _X_ occupied _x_ unoccupied _x_ work in progress Accessible _x_ yes: restricted yes: unrestricted no	Present Use agriculture commercial educational entertainment government industrial military	museum park x private residence religious scientific transportation other:
name <u>Mu1</u> street & number	tiple Ownership (se	e individual invento	ory sheets)	
city, town		vicinity of	state	
5. Loca	ation of Leg	al Descriptio		
courthouse, regi	stry of deeds, etc.	Probate Office		
street & number	Greene County Co	urthouse		
city, town	Eutaw		state	Alabama
6. Repi	resentation	in Existing	Surveys	
title Alabama	Inventory 2. HABS	has this pro	perty been determined ele	gible? yes _X no
date 1970-pre	esent 2. 1930	Ds	_2_federal _1_state	e county local
depository for su	rvey records 2. Libi	oama Historical Comm rary of Congress	nission	
	. Montgomery . Washington		state	Alabama D. C.

7. Description

Condition		Check one
excellent	deteriorated	unaltered
good	ruins	altered
fair	unexposed	

Check one original site moved date

Describe the present and original (if known) physical appearance

The residential area radiates irregularly for approximately a half mile from courthouse square and business district; heaviest concentrations being west and south, along Mesopotamia and Main Streets to the west, Prairie & Wilson to the south. A lesser concentration of 4 significant dwellings is at the intersection of Springfield and Pippen Streets due North of the courthouse square. Severe commercial inroads have occurred to the East of courthouse and have taken a toll of some early houses. However, the principal and traditionally finest portions of the residential area are largely intact.

All of forty or so dwellings surviving from the ante-bellum period are of wood construction, brick being employed only for basements and foundations and for handful of extant dependencies.

Most of the dwellings have lost dependencies, the only significant groups being those connected with Catlin Wilson, G. W. Shawver, and W. F. Pierce houses. (The latter seem to be post-bellum). The best group is that to the rear of the Wilson house, including brick kitchen-washhouse and double storage house, and frame servants' quarters (now ruinous). The Shawver house retains a brick kitchen and square hiproofed smokehouse. (Note: It is interesting that the kitchen dependencies are built of brick while the main house of frame; this indicates a concern with fire.)

All houses are one and two stories. Most (approximately 60%) are one to one-and-ahalf stories in height, with the latter predominating. Stylistic elements represent overwhelmingly the Greek Revival period, although traces of Federal style are seen on earlier houses, and of Victorian on last houses in time-period covered (circa 1830-1861). More important, however, are the fundamental forms to be noted, as discussed under significance, and the meshing of these with stylistic currents of three decades.

Most houses still occupy relatively large lots, although the original plots have been subdivided repeatedly through the years. Most have retained, to an unusual degree, their character.

Despite commercial encroachments and some unfortunate losses of significant dwellings within the past decade, most survive in moderately sound condition and relatively little altered. Still, it should be noted that presently four of these houses are in deteriorating condition (Grassdale, Richard G. Steele house, J. W. Elliott house and C. L. Roberts house). The latter three, all of great significance to the ensemble, are approaching a condition in which preservation efforts may be too late.

8. Significance

Period	Areas of Significance—C	heck and justify below		
Period prehistoric 1400–1499 1500–1599 1600–1699 1700–1799 1800–1899 1900–	archeology-prehistoric archeology-historic agriculture X architecture art		Iandscape architectur Iaw Iterature Iterature Iterature military Iterature philosophy Iterature politics/government	re religion science sculpture social/ humanitarian theater transportation other (specify)
<u></u>				

Specific dates

Builder/Architect

Statement of Significance (in one paragraph) 27 Dubie 4/4/82

This nomination consists of **26** houses in Eutaw, united by the common theme of antebellum residential construction. Clay Lancaster's recent study of the antebellum architecture of that city (published as Eutaw: <u>The Builders and Architecuture of an Ante-Bellum</u> Southern Town), serves as the survey for this nomination. Although Mr. Lancaster identified 44 residences as antebellum, those which are not included have been either badly attlered or had their antebellum character so obscured by later additions as to no longer represent the period in which they were constructed. Some of these latter structures are eligible for National Register of Historic Places listings for other reasons, but not part of a thematic nomination of antebellum homes.

* * * * *

With some forty pre-Civil War residences, representing over 70% of better dwellings built before 1861, the town of Eutaw represents one of most intact ensembles of antebellum domestic architecture left in Alabama. Buildings are instructive intrinsically; an ensemble is instructive collectively for what the overall character and spatial interrelationships suggest about patterns of life in a small, wealthy, deep-southern, pre-Civil War plantation community.

Architecutrally

- a. exemplifying nature of architecture to be found in what was, in terms of per capita wealth of free populace, one of the state's most important plantation-based communities
- b. exemplifying stylistic and constructional trends:
 - + application of style (in this case Greek Revival, which was overwhelming stylistic influence during Eutaw's florescent period) to domestic architecture of an inland town, removed from main currents of change, as pointed out by architectural historian Clay Lancaster
 - + tenacity, beneath cosmetic overlay of shifting stylistic (and patternbook) detail, of forms and preferences brought by settlers largely from South Atlantic source areas
 - + innate conservatism to be observed in domestic architecture of rural homogeneous community, even where economic base permitted an unusual degree of leisure and culture. (It is significant that Italiante and other Victorian vocabularies, which by end of 1850's prevailed in larger communities of state such as Mobile and Montgomery, had made little inroads at Eutaw on eve of Civil War.)

AC 9. Major Bibliographical References

Lancaster, Clay. Eutaw: The Builders and Architecture of an Ante-Bellum Southern Town. Jostens: Clarksville, Tennessee, 1979. Gamble, Robert "Rough notes on Eutaw Architecture." In Eutaw files at the Alabama

Historical Commission

Geographical Data 10.

SEE INDIVIDUAL FORMS

FEU

Acreage of nominated property		
Quadrangle name <u>Eutaw</u>		Quadrangle scale <u>1:62500</u>
UMT References		
A LL _ L LL _ L _ L L L _ L L L L L L L L L L L L L _ L L _ L L _ L L _ L L _ L L L L _ L L _ L L L L _ L L _ L L L _ L L _ L L _ L L _ L L _ L L _ L L _ L _ L L _ L _ L _ L _ L _ L _ L _ L _ L _ L _ L _ L _ L _ L _ L _ L _	В	Zone Easting Northing
	D	
	F	
GLII LII LIII	ні ні	
Verbal boundary description and ju	stification	
SEE INDIVIDUAL FORMS For <u>Includes house, any depend</u> List all states and counties for prop		ary see yellow line on attached plat maps inder one ownership. or county boundaries
state	code county	code
state	code county	code
11. Form Prepare	d By	
<u></u>		
name/title Mr. and Mrs. Roy S	Swayze	·
organization Greene County Hist	torical Commission	date
street & number 111 Kirkwood	d Drive	telephone
city or town Eutaw		state Alabama
12. State Historic	: Preservatio	on Officer Certification
The evaluated significance of this proper	7	
	state local	
As the designated State Historic Preserv 665), I hereby nominate this property for according to the criteria and procedures	inclusion in the National Re	Il Historic Preservation Act of 1966 (Public Law 89– gister and vertify that it has been evaluated
State Historic Preservation Officer signal	16	J. Soward. K.
- 1.1.1		
For HCRS use only		date 10-6-81
I hereby certify that this property is	s included in the National Re	ogister
	the her not	date
Keeper of the National Register	and for each	Unit in the second seco
Attest: Chief of Registration		date

United States Department of the Interior Heritage Conservation and Recreation Service

National Register of Historic Places Inventory—Nomination Form

Romieste			Ale Harris
Hochived			1994 P. H
	Page	2	

Apropos of community planning, it reveals the proclivity in the small-town Deep South for residential areas to develop in a rather sprawling, irregular fashion from a nucleus, in contrast to the orderly compactness of many counterpart Northeastern and Midwestern communities. Thus in Eutaw, beyond the courthouse square & gridiron layout immediately around it, dwellings were scattered randomly along radiating streets. Even smaller houses occupy relatively large lots (sometimes the equivalent of a block or more) that accomodated customary dependencies: kitchen, servants' quarters, smokehouse, stables, wellhouse, corncribs, privies, barns and grazing lots for stock. (This suggests the pervasive agrarian orientation among all inhabitants: professional people, artisans, and planters alike. Eutaw dwellings represent a cross section of merchants, professional people, craftsmen and planters, although upper echelons of all it would appear.)

Item number

8


The location of the community itself -- rolling, wooded, sandy-soiled site adjacent to, rather than on, the fertile prairies to the south-- illustrates a pattern in the Alabama Blackbelt region where, despite immense cotton productivity, prairies were popularly considered in the 1830s and long afterward to be unhealthy as places of permanent habitation.

Though Greene County (the eastern half of the original county is now Hale) was established in 1818, the town of Eutaw did not come into being until 1838 when the site was selected as the seat of justice to succeed the former county seat of Eire, a few miles east on the Black Warrior River. The tract where the town was laid off was owned by Asa White, whose extant residence has been hypothetically identified as a prototype for several of the large houses erected in the 1840s and 50s. In the fall of 1838, White conveyed to the county a 20 acre square on which a courthouse square and surrounding commercial lots (National Register Historic Places) were platted that same December. Contiguous land was profitably sold off by White for residential lots over the next several years, as the community evolved along a half-doxen roads leading from the courthouse square and encircling commercial area.

Underpinned by its advantageous position in the midst of one of the richest cotton growing areas of the South, Eutaw developed as a local trade and cultural center which attracted merchants, lawyers, doctors, teachers, planters, builders, and carriagemakers. In 1856, it had an estimated population of 1200-- including a large number of slaves -- as well as five Protestant churches (Baptist, Episcopal, Methodist, and two Presbyterian), three academies, two newspapers, a Masonic & Oddfellows hall, carriage and harness manufactory, three hotels, and several retail establishments. Along with its neighbor, Greensboro, it was one of two centers of population in a county whose free white population of slightly more than 7,000 was outnumbered more than 3 to 1 by over 24,000 slaves. No county in Alabama had a larger ratio of slaves to whites. The county also ranked near the top in cotton production. This is the socio-economic context, that of a quintessential plantation culture, in which the domestic architecture of Eutaw developed.

United States Department of the Interior Heritage Conservation and Recreation Service

National Register of Historic Places Inventory—Nomination Form



8

As mentioned, the common thread to be discerned in both extant dwellings and those known to have once existed in and about Eutaw is the persistence of forms brought by the community's settlers from the South Atlantic states, most notably the piedmont and coastal regions of the Carolinas and Georgia. These may be most basically identified by characteristic profiles, although other factors may figure as well. They may be discerned whether decorative overly is waning Federal, vigorous Greek Revival, incipient Victorian, or a mixture of these. Even in some of the stylistically most formal essays, this quality reveals itself in some elements if not in the general configuration. In 1856, well over half of the county's registered voters listed Georgia, the Carolinas or Virginia as their birthplace. More significantly, of the seven builders resident in Eutaw -- or working there-- whose birthplace can be identified, six came from either the Carolinas or Georgia. These included David R. Anthony (1808-1871), N.C. born and one of the best known of the builders, as well as South Carolinians Benjamin Gullett (b. 1814) and Philip Schoppert (1800-1871). The homes of all three still stand in Eutaw. The origin of builders and settlers may have also determined to some extent an overwhelming preference for wood construction, since this was the almost exclusive medium in much of the South Atlantic region.


Item number

The earliest existing houses in Eutaw are those associated with the pre-existing village of Mesopotamia. Located slighlty Northwest of the present town, it was abported into the larger community after 1838. Houses include the John Coleman residence or Grassdale (#26), the Richard G. Steele house (#2), and the Rev. John H. Gray house (#1). All are variants of the so-called "I" type, characterized in profile by narrow 2-story main block with a gabled roof and, commonly, end-chimneys. They may or may not have single-story shed-porches across the front and/or shed extensions at the rear; or may likewise have a rear ell. Numerous prototypes still exist in the seaboard states, among some of the better-known are Georgia's Traveler's Rest, the James Dunklin house and Walnut Grove in S.C. The plan is ordinarily a central hall with a large room to either side; or more rarely, 2 contiguous rooms with separate entries. Upon the basic core is applied, in more ambitious examples, ornamental features such as the semicircular fanlight to be seen at the Gray house, elements that were usually pattern-book inspired. Or again, decorative elements could be strictly colloquial, as with an exterior paneled dado running the lenght of the front porch at the Richard Steele house. At Eutaw, the house type was more ceremonially defined in the 1840s by an application of neo-classical entablatures, prehaps with pedimented porticos and pilastered doorways, as in the William P. Webb house (#17) and the John M. Winston residence, the latter destroyed by fire in 1921.

The hipped-roof variant of the basic "I" form, related to inherited Georgian and Federal traditions and was also rooted in the South Atlantic source area, is illustrated by the Philip Schoppert house (#23), which has in profile a shed-roof extension, and by the Duncan Dew house, where there is a 2-story rear ell. The latter is not included in the nomination because of subsequent remodeling. Two other houses in the same catagory were the Alexander Graham house (burned 1917) and the John W. Womack house, razed in 1973, an example of the form to which was applied a cosmetic neo-classicism in piered, distyle pedimented portico and doorway adapted from Asher Benjamin.

United States Department of the Interior Heritage Conservation and Recreation Service

National Register of Historic Places Inventory—Nomination Form




The most distinctive and at the same time more numerous of the transplanted forms to be found in Eutaw is that defined in profile by a gable--sometimes broken but nonetheless continuous--with an inset porch undercutting the lenght of the front slope, and sometimes the rear slope as well (though not in extant Eutaw dwellings). This is the form that appeared from the Albemarle Sound and Chesapeake region southward as early as mid-18th century, eventually spreading into Piedmont or "Upcountry" and thence westward into the interior of the Gulf States with the tide of early 19th-century emigration. Among the better-known 18th century prototypes are the so-called Sloop Point and Cornwallis houses in and near Wilmington, the James Coor house at New Bern, and the Wild Heron near Savannah. Proportions changed, stylistic application and utilitarian elements such as chimneys varied, but the basic form persisted underneath. As with the prototypes, existing Eutaw examples (altogether some 16 in number) occur in both $1 - 1\frac{1}{2}$ and $2 - 2\frac{1}{2}$ story form. Generally, but with some significant exceptions, Eutaw houses have exterior end-chimneys. One of the earliest and largest of the 2 story specimens is the Asa White house (#3), with a full-lenght double gallery and transitional detail mixing both lighter-scaled Federal and heavier Greek Revival elements. Other examples built from the 1840s onward reflect the growing impact of the Greek Revival in the use of colossal-ordered piered or columned porticoes, as at the 1856 Meriwether-Clark House (#25). This is so even in smaller scaled dwellings such as the Benjamin Gullett (#4) and the Herndon-Webb houses. Beginning in the late forties, a tendency toward increasingly monumental interpretation of form is visible in the Shawyer (N.R.H.P., Coleman-Banks House), the Perkins (#22) and Reese (#21) houses -- the latter built on the eve of the Civil War-- with formal Ionic porticos and generous neo-classcial detailing. Of the same type was at least one area plantation house, now destroyed --Rose Hill near Forkland said to have been built by David R. Anthony. (NOTE: A parallel translation of the underlying form into the neo-classical idiom occurs on the seaboard, as exemplified among other houses by Athol, at Edenton, N.C.) The similarity of the 1856 Sydenham Moore house in neighboring Greensboro to the Shawver, Perkins and Reese houses hints that it may also have been erected by a Eutaw builder. In only one of the Eutaw houses falling into this category of form, if not scale, is an order other than Ionic used: in the Doric-porticoed Jincy P. Glenn house. A renovated I-form house this dwelling is smaller in scale and less pretentious than the three mentioned above. In the last-built of the 2-story houses belonging to this general group, the circa 1860 residence (#5) which builder Anthony erected for himself, the portico is composed of octagonal piers, an innovation also introduced at 2 large country houses in the county. the carpenter and Pippen residences near Clinton, and on several $1 - 1\frac{1}{2}$ story dewillings as well (e.g. Strawberry Hill, near Forkland).

Item number

One to one-and-one-half story versions of the same fundamental form (inset porch covered by main gable)are the John W. Elliot (#15), Burr W. Head, and the Randolph -Bell houses, as well as the old Presbyterian manse at Mesopotamia. The latter has been razed, while the former two are excluded from the nomination because of subsequent renovations. The double pitched gable variant of the form occurs only twice in Eutaw: in the l_2 story front part of the Attoway R. Davis house (#33), where the slope breaks near the ridge to extend over a full-length porch, and in the William C. Oliver house (#20), later occupied and renovated by Gustave Braune.

United States Department of the Interior Heritage Conservation and Recreation Service

National Register of Historic Places Inventory—Nomination Form



The most novel variant on form in Eutaw is exhibited by the Iredell P. Vaughn (#8), Littleberry Pippen (#9), and Daniel R. Wright (#10) houses: all L-shaped and occupying corner lots with 2 exposed elevations. The gabled-end profiles show the characteristic recessed porch which in these houses wraps around both outer elevations. But at the intersecting angle, the roof is hipped. The combination of hip with gable on L-shaped house again has an 18th c. precedent, one of best-known examples being the Peyton Randolph house at Williamsburg. The use of the form to cover extensive galleries seems, however, a distinctly deep-southern innovation.

Item number

8

In all these 1-1 1/2 story houses (especially, in the latter group cited, the Daniel R. Wright house) can be traced, as in two-story houses falling into the same category, the inclination toward larger scale & a more studied & self-conscious "style" through application of neo-classical formulae around the mid-century.


Less distinctive, far more regionally ubiquitous, but within the same general "anglo" tradition brought from seaboard states to Eutaw are single and double-pile, gabled, one-to-one-and-a-half-story houses that comprise the bulk of the remaining residential architecture. They differ from the previous category discussed in that the porch or portico is extruded from the main body of the house, and they thereby also relate to 2-story "I" houses. Like "I" houses, these "cottages" might or might not have ells attached to the main block. In Eutaw examples, the porch is usually a narrow, distyle pedimented structure with slender piers subsituted for columns. Single-pile examples are William C. Jones (#11), Samuel W. Gowdey, first Edwin Reese, and Caleb W. Taylor houses. (The latter three have undergone considerable renovation, especially the Taylor & Reese houses to which second stories were added, and are not included in the nomination.) Double-pile cottages having the same distinctive portico originally are Dr. J. C. Anderson, Gardner Elliott, and both first and second Samuel W. Cockrell houses. Of these, only the Elliott (#15) and second Cockrell (#6) houses are included, the others having been substantially altered in the 20th century.

Four of the double or single-pile cottages have full, 4-bay pedimented porticoes: two of them, the Catlin Wilson (#13) and Stephen F. Hale (#12) houses originally utilizing Doric order; two others, Samuel R. Murphy (#14) and William A. Rogers (#7) houses employing octagonal piers. In recent years octagonal supports have also replaced Doric columns on the portico of the Hale house.

Variations from the groupings described above were unusual in ante-bellum Eutaw, judging from the extant or known residences. Two, however, were the C. L. Roberts house (#19)-actually a 2-story double-pile house with a characteristic distyle, pedimented, piered portico; also, the Forster-Herndon house (#16), displaying originally the same type of portico as the Roberts house, but unique in its sidehall plan. The arrangement is probably explained by the fact that it was built as an addition to an earlier I-type house no longer standing.

United States Department of the Interior Heritage Conservation and Recreation Service

National Register of Historic Places Inventory—Nomination Form



In addition to the survival of the earlier forms under a superficial overlay of fashion, the weight of traditional building practices is also reflected piecemeal in utilitarian or decorative components. These seem to occur randomly among the basic types identified above. Thus, there is the use of decorative exterior dado (John W. Elliott - Attoway R. Davis, and the already-cited Richard Steele houses). Where interior chimneys were utilized instead of the usual exterior end-chimneys, the practice was of placing a chimney just to the rear of the ridge of the main gable (as at David R. Anthony, Meriwether-Clark, and Dr. J. C. Anderson houses). Both practices are peculiarities of the South Atlantic region. Also, charcteristic is treatment of the porch whereby freestanding supports carry the roof out and over a deck-like floor, as at the Shawver, and Spencer houses, and at Kirkwood. (Seen also in surrounding country-side, e.g.: Rosemount and Strawberry Hill).

Item number

8


The raised basement of the south Atlantic region likewise reappears at Eutaw: in the use of piers to raise body of house 3-4 feet above ground level; and in a fully developed ground floor enclosed by masonry foundation walls. In three Eutaw examples of the latter -- William C. Jones (#11), Daniel R. Wright (#10), and William F. Pierce houses, basement rooms are partially sunken below ground level. (The latter house was omitted from the thematic nomination because of extensive post-bellum renovation.) Myrtle Hall (formerly Boligee Hill) some miles south of Eutaw is the best example in the area of a raised-basement house. A perceived affinity with the raised cottages of the Gulf coast has fostered a colloquial application of the term "Creole cottage" to local examples of raised houses.

Only at the very end of the ante-bellum period is there significant breaking away from tradition-related forms in domestic architecture as increasingly instructive patternbooks combined with the availability of ornamental Victorian components, such as brackets and scroll cut work, introduce electicism which dominated late the 19th century. (During the heyday of Greek Revival, a virtually unique example of a dwelling unrelated to predominant local patterns was the Dr. Willis Meriwether's first house (ca. 1845), so completely altered in early 1900's as to forebear inclusion in thematic category. It was highly architectonic in its use of three advanced pedimented pavilions, two end pavilions enclosing a loggia-like Doric gallery. The house, however, related closely to two Travis houses at Gainesville, some miles west, built by Mobile merchant-brothers as summer residences. It is likely that the same architect, perhaps Mobile-based, designed all three of these highly individualistic houses.)

Kirkwood (National Register of Historic Places), begun about 1860 and still unfinished when the Civil War broke out, represents, at once the most ambitiously-scaled domestic building in Eutaw and, with bracketed eaves and oversized cupola juxtaposed with L-shaped Ionic colonnade, the most forceful expression of pictureque eclecticism--harbinger of the Victorian Era -- in ante-bellum Eutaw.

United States Department of the Interior Heritage Conservation and Recreation Service

National Register of Historic Places Inventory—Nomination Form



The Gustave Braune house (#20), assuming its present form about the same time that Kirkwood was under construction, is a complete non sequeter architecturally. Its odd shape and turret-like, octagonal second-story room have been explained as the result of a German-born watchmaker and jeweler for whom it was built having wished to recall something of spirit of architecture in native Saxony, albeit very provicially. It may also represent a growing taste for picturesque shapes and massing in architecture. The front portion of the house, formerly a law office which Braune acquired from William C. Oliver, relates strongly to a studio-home built shortly afterward (before 1863) by Braune's brother, Charles--now at 151 Kirkwood Dr. after having been moved twice and enlarged by the addition of wing.

Item number

8

The moribund plantation economy arrested the domestic architecture of Eutaw largely in the ante-bellum mold until 1880's. (Renovation of previously-cited William Pierce house is one of few expressions of post war activity.) Provincial Queen Anne-style houses of the eighties and nineties are relatively few in number and have none of distinct local flavor of pre-War dwellings; nor do, for most part, early 20th century residences.

In the process of reusing inherited forms and components (perhaps largely unconsciously) under new conditions and at different points in time, and subject to local limitations, the builders and populace of ante-bellum Eutaw unwittingly evolved a subtly unique character for their homes and for their town which isolation promoted and preserved.

NPS Form 10-900-a (7-81)

United States Department of the Interior National Park Service

National Register of Historic Places Inventory—Nomination Form

OMB NO. 1024-0018 EXP. 12/31/84



Continuatio	on sheet	Item number		Page
		Multiple Resource Thematic Group		dnr-11
Nar Sta		Eutaw Thematic Resour	ces	
Nor	nination/Type of Review			Date/Signature
^{4°} 1.	Anthony, David Rinehart, H	House Entered in the National Registe	Keeper	Delous Byen 4/2/8
·			Attest	
ut 2.	Braune, Gustave, House	Substantive Review	Keeper	William H. Brownam 4.2
		·	Attest	Court Dubie 4/1/82
3.	Cockrell, Samuel W., House	Entered in the National Register <	<i>Keeper</i>	Au Byen Byen 1161
			Attest	
4.	Coleman, John, House (Gras	ssdale) Entered in the National Regia		duenne Bogers afor
		the second second	Attest	
5.	Davis, Attoway R., House		Keeper	Delous Byen 4/2
		:	Attest	
6.	Elliott, John W., House	Substantive Review	Keeper	Williamf Bracham 4.2
الجمرية			Attest	Curl Dulie 4/1/82
··· 7.	Garconniere of James B. C.	lark House Substantivo Revie	Keeper	
,	and a second		Attest	
8.	Glenville (Jincy P. Glenn	Electric California a de la Maria	Keeper	Delous Byen 4/2/
		Fetional Mentors	Attest	•
9.	Gray, Rev. John H., House	kabarat an tha Kawinin'i Rogistor	Keeper	Delaus Byers 4/2/
		,	Attest	
^{ه۱} 10.	Gullett, Benjamin D., Hou	1960198 77 789	Keeper	Selow Byen 4/24
		baticzal Register	Attest	

United States Department of the Interior National Park Service

National Register of Historic Places Inventory—Nomination Form

OMP NO. 1024-0018 12/31/84 EX. .



Continuation sheet	Item number	4	Page
			e Resource Area natic Group
Name Antebellum Homes State Alabama	s in Eutaw Thematic Resou	rces	
Nomination/Type of Review	,		Date/Signature
1° 11. Hale, Stephen Fowler,	House 2 to color that	Keeper	Actures Byen 4/2/82
		Attest	
12. Herndon-Liverman Hous	Babalantive Heview	Keeper	Ret.
		Attest	-
13. Jones, William C., Ho	1Se State and States	Keeper	dienes Byers 4/2/82
		Attest	
v il4. Meriwether, Dr. Willi	s, House <u>Annaka in Gin</u> An Charles Majis is	Keeper	delous Byers 4/2/82
		Attest	
15. Murphy, Samuel R., Ho	use Enterod in the National Register	Keeper	Delore Byers 4/2/82
		Attest	
16. Perkins, William, Hou	se lational Do jister	Keeper	delmer Byen 4/2/82
	·	Attest	

Attest Attest Autoria Deglación Keeper

1'17. Pippen, Littleberry, House Substanting Keeper

William H. Brachan 4.2.82 mini and Ret

delour Byen 4/2/82

20. Rogers, William A., House

19. Roberts, Charles L., House

18. Reese, Edwin, House

NR

decisión to Reman

Bational Register

Substantive Review Keeper

Attest

Attest

Attest

NPS Form 10-900-a (7-81)

United States Department of the Interior National Park Service

National Register of Historic Places Inventory—Nomination Form

۰.

CMB NO. 1024-0018 EXP. 12/31/84



Continuation sheet	Item number		Page	
			e Resource Area natic Group	
Name Antebellum Homes in Eu State Alabama	taw Thematic Resource	:S		
Nomination/Type of Review			Date/Signature	
دا والاعلام Schoppert, Phillip, House	include in the National Register	Keeper	Selour Byen 4/2/82	
		Attest		
e ¹ 22. Steele, Richard G., House	Substantive Heview	Keeper		
		Attest	Relation	
23. Vaughan, Iredell P., House	Entered in the Nutional Register	Keeper	Delores Byen 4/2/82	
		Attest		
24. Webb, William Peter, House	Int ered in the Norigeni, Register	Keeper	Allores Byers 4/2/82	
		Attest		
25. White, Asa, House	le de la cánta das das Mensional Register	Keeper	Delous Byen 4/2/82	
		Attest		
26. Wilson, Catlin, House	ji depende die Alles Dependence, Bestandung	Keeper	delous Byen 4/2/83	
	2	Attest	tund tonin 4/1/92	
⁴ ⁶ 27. Wright, Daniel R., House (Murphy-Dunlop House)	ABRANTIN MART	Keeper	William H. Aramany 4.2.82	
		Attest	land Dubie 4/1/82	
28.		Keeper		
		Attest		
29.		Keeper		
· ·		Attest		
30.		Keeper		

Attest