United States Department of the Interior

National Park Service

NATIONAL REGISTER OF HISTORIC PLACES CONTINUATION SHEET

	Page			
	SUPPLEM	ENTARY LIST	ING RECORD	
NRIS Refere	nce Number: 040	000774	Date Lis	ted: 8/05/2004
First Stree			<u>Napa</u>	<u>CA</u>
Property Na	me		County	State
<u>Highway Bri</u> Multiple Na	dges of Califor me	rnia MPS		
Places in a subject to notwithstan	the following	the attache exceptions, nal Park Ser	ed nominatio exclusions,	of Historic on documentation or amendments, ication included
1-11/	Name .			
Signatura (a	f the Veener		3/5/04	
Signature o	f the Keeper		3/5/04 te of Actio	n
~===== <i>+</i> ≠==	f the Keeper		3/5/ <i>04</i> te of Actio	
Amended Ite	ms in Nominatio	on:	ite of Actio	 n ==========
Amended Ite Resource Coun The Reso Significance: Transpor [Bridges	t: curce Count should restration is deleted as an	ad: One (1) contr a area of significa arion C alone are	nce. normally judged	significant under the area

Nominating Authority (without nomination attachment)

NPS Form 10-900 (Rev. 10-90)

OMB No. 1024-0018

United States Department of the Interior National Park Service

NATIONAL REGISTER OF HISTORIC PLACES REGISTRATION FORM

28-0060 114940

This form is for use in nominating or requesting determinations for individual properties and districts. See instructions in How to Complete the National Register of Historic Places Registration Form (National Register Bulletin 16A). Complete each item by marking "x" in the appropriate box or by entering the information requested. If any item does not apply to the property being documented, enter "N/A" for "not applicable." For functions, architectural classification, materials, and areas of significance, enter only categories and subcategories from the instructions. Place additional entries and narrative items on continuation sheets (NPS Form 10-900a). Use a typewriter, word processor, or computer, to complete all items.

1. Name of Property
historic name: First Street Bridge other name/site number: Bridge No. 21C-95
2. Location
street & number: <u>First Street across the Napa River</u> not for publication: <u>N/A</u> city/town: <u>Napa</u> vicinity: state: <u>California</u> code: <u>CA</u>
county: Napa code: 055 zip code: 94559
3. State/Federal Agency Certification
As the designated authority under the National Historic Preservation Act of 1986, as amended, hereby certify that thisX nomination request for determination of eligibility meets the documentation standards for registering properties in the National Register of Historic Places and meets the procedural and professional requirements set forth in 36 CFR Part 60. In my opinion the property _X meets does not meet the National Register Criteria. I recommend that this property be considered significant nationally statewide _X locally. (See continuation sheet for additional comments.) Signature of certifying official Date
CALIFORNIA OFFICE OF HISTORIC PRESERVATION State or Federal agency and bureau
In my opinion, the property meets does not meet the National Register criteria. (See continuation sheet for additional comments.)
Signature of commenting or other official Date
State or Federal agency and bureau

4 National Par	k Service Certification	_			
		=========			
entered in th See contin determined of See contin determined of	e National Register uation sheet. eligible for the National Rejuation sheet. uation sheet. not eligible for the Natonal m the National Register		6	Anfra-	<u> </u>
other (explai	n):				
			∠ Sigr	nature of Keeper	Date of Action
5. Classification	า				
	perty (Check as many boxerivate ubliclocal ublicstate ublicFederal erty (Check only one box) uilding(s) istrict te eructure bject rces within Property: ing Noncontributin)		
	$\begin{array}{ccc} \underline{1} & & & \underline{0} & \text{bu} \\ \underline{0} & & & \underline{0} & \text{sit} \\ \underline{0} & & & \underline{0} & \text{str} \end{array}$	ildings es uctures jects			
	outing resources previously nultiple property listing: H	=		-	
6. Function or	Use				
Historic Functions Category:	s (Enter categories from ins	structions) -	Sub:	road related (vehicu	lar)
Current Functions Category:	(Enter categories from ins	 structions) 	Sub:	road related (vehicu	lar)

USDI/NPS NRHP Registration Fe	orm
First Street Bridge	
Napa County, California	

Page	2
1 450	J

7. Description	
Architectural Classificat	oion (Enter categories from instructions) Other: Concrete Girder Bridge
Materials (Enter categories) foundation roof	concrete
walls	concrete
other	deck: concrete
Narrative Description (continuation sheets.)	Describe the historic and current condition of the property on one or more
8. Statement of Sign	nificance
for National Register list A Proper pattern B Proper Constructions Criteria Considerations A owned B remove C a birth D a ceme E a recom G less that	rty is associated with events that have made a significant contribution to the broad as of our history. rty is associated with the lives of persons significant in our past. rty embodies the distinctive characteristics of a type, period, or method of a uction or represents the work of a master, or possesses high artistic values, or ents a significant and distinguishable entity whose components lack individual tion. rty has yielded, or is likely to yield information important in prehistory or history. (Mark "X" in all the boxes that apply.) I by a religious institution or used for religious purposes. ed from its original location. place or a grave.
Areas of Significance (E	Engineering Transportation
Period of Significance	1914
Significant Dates	1914
Significant Person (Con	nplete if Criterion B is marked above) N/A
Cultural Affiliation	<u>N/A</u>
Architect/Builder	Leonard and Day (designer) Gildersleeve, C. H. (contractor)

Narrative Statement of Significance (Explain the significance of the property on one or more continuation sheets.)

9. Major Bibliographical References	
Bibliography (Cite the books, articles, and other sources used in prone or more continuation sheets.)	reparing this form on
Previous documentation on file (NPS):	
preliminary determination of individual listing (36 CFR 67) has previously listed in the National Register previously determined eligible by the National Register designated a National Historic Landmark recorded by Historic American Buildings Survey # recorded by Historic American Engineering Record #	s been requested.
Primary Location of Additional Data:	
State historic preservation office X Other state agency Federal agency Local government University Other Name of Repository: Cultural Studies Office, California Department 1120 N Street, Sacramento, CA 95814	t of Transportation,
10. Geographical Data	
Acreage of Property: less than one acre	
UTM References: Zone Easting Northing Zone Easting 1 10 563109 4239326 3 4 See continuation sheet.	ting Northing
Verbal Boundary Description (Describe the boundaries of the prop continuation sheet.)	erty on a
Boundary Justification (Explain why the boundaries were selected on sheet.)	on a continuation
11. Form Prepared By	
Name/Title: <u>Donald S. Napoli</u>	
Organization: Napa Landmarks, Inc. Date:	March 31, 2003
Street & Number: 1614 26th Street Telephone:	(916) 455-4541
City or Town: Sacramento State: CA	ZIP: <u>95816</u>

OMB No. 1024-0018

United States Department of the Interior National Park Service

NATIONAL REGISTER OF HISTORIC PLACES CONTINUATION SHEET

Section 7 Page 1		First Street Bridge
	name of property	
		Napa Co., CA
	county and State	

DESCRIPTION

This reinforced concrete bridge, which uses four T-girders, measures approximately 155 feet long and 61 feet wide. It has three spans. The center span is 50 feet long; those on each side are 35 feet long. In elevation the bridge displays a central pseudothree-centered arch and two half-arches. The center arch is flanked on each side by a closed, incised spandrel and a slightly raised pilaster. Beneath each pilaster are a stubby buttress and a pier with a projecting top band. The half-arches have a single spandrel. Each of their spans ends in a wall, the edge of which has been scored to simulate quoins. Above the arches is a flat parapet wall with recessed oblong panels. On the deck are a two-lane, asphalt-covered roadway and sidewalks. The railings are formed by the inner sides of the parapet walls. Each is plain except for short posts, one at each end and two in the center which mark the edges of the central span. Topping each end post is a short pylon that has a wide base and narrow shaft with a recessed vertical panel. Beneath the pylon on the southwest is a plaque giving the date of construction and the names of those responsible for the bridge—the mayor, city council members, engineering firm, and contractor. Except for the layer of asphalt on the deck, the structure appears unaltered. The bridge is located in an area of mixed uses about a half-mile from the center of downtown Napa. Copia, a tourist attraction focusing on food and wine, is immediately adjacent on the west.

OMB No. 1024-0018

United States Department of the Interior National Park Service

NATIONAL REGISTER OF HISTORIC PLACES CONTINUATION SHEET

Section 8 Page 2

First Street Bridge

name of property county and State

Napa Co., CA

SIGNIFICANCE

The First Street Bridge meets the standards for National Register listing as set forth in the multiple property submission for historic highway bridges of California. Specifically, the structure satisfies the registration requirements for concrete girder bridges.

The State Department of Transportation undertook a survey of such bridges in 1986 as part of an effort to identify all the state's historic bridges. Hundreds of concrete girder bridges were documented and evaluated. The survey found only six examples that were more important than the First Street Bridge.

The evaluation system considered several factors in determining a bridge's overall significance. The First Street Bridge rated highly for its early construction date and technological merit. Concrete girder bridges only began to make an appearance in California around 1910. They were still on the cutting edge of bridge technology in 1914, when the First Street Bridge was constructed. The bridge was also credited for its aesthetic appeal—both of the structure itself, notable for its sweeping central arch, and of its remarkably bucolic setting in the center of Napa. Finally, the bridge received credit because of the importance of its designers, the engineering firm of Leonard and Day. The senior partner, John B. Leonard, was perhaps the state's most important designer of concrete bridges in the first two decades of the last century.

In 1986 the First Street Bridge was determined eligible for listing in the National Register. This conclusion came as part of a larger consensus determination between the California State Historic Preservation Officer and the Federal Highway Administration. They determined that all of the fourteen concrete girder bridges evaluated as meeting register standards by the Department of Transportation were eligible for the register.

OMB No. 1024-0018

United States Department of the Interior National Park Service

NATIONAL REGISTER OF HISTORIC PLACES CONTINUATION SHEET

Section 9 Page 3 First Street Bridge
name of property

Napa Co., CA
county and State

BIBLIOGRAPHY

"Historic Bridges in California: Concrete Arch, Concrete Girder, Concrete Slab, Canticrete, Stone Masonry, Suspension, Steel Girder and Steel Arch (Thematic)." National Register of Historic Places, Determination of Eligibility. Sacramento, 1986. Copy at Cultural Studies Office, California Department of Transportation, 1120 N Street, Sacramento, CA.

"Historic Highway Bridges of California." Multiple Property Submission, 2003. Copy at State Office of Historic Preservation, 1416 Ninth Street, Sacramento, CA.

Historic Highway Bridges of California. Sacramento: California Department of Transportation, 1990.

Sacramento, CA. California Department of Transportation. Cultural Studies Office (1120 N Street). California Bridge Inventory Files.

Snyder, John W. "The Bridges of John B. Leonard, 1905 to 1925. Sacramento, n.d. (Typewritten.) Copy at Cultural Studies Office, California Department of Transportation, 1120 N Street, Sacramento, CA.

OMB No. 1024-0018

United States Department of the Interior National Park Service

NATIONAL REGISTER OF HISTORIC PLACES CONTINUATION SHEET

Section 10 Page 4 First Street Bridge
name of property
Napa Co., CA
county and State

VERBAL BOUNDARY DESCRIPTION

A rectangle 155 feet by 60.9 feet, which conforms to the deck of the bridge on First Street across the Napa River and which includes the bridge as well as the river and riverbed beneath the deck.

BOUNDARY JUSTIFICATION

The boundary includes the historic resource and its immediate setting.

OMB No. 1024-0018

United States Department of the Interior National Park Service

NATIONAL REGISTER OF HISTORIC PLACES CONTINUATION SHEET

Additional Documentation Page 5

First Street Bridge

name of property

Napa Co., CA

PROPERTY OWNER

City of Napa P. O. Box 660 Napa, CA 94559

PHOTOGRAPHS

The accompanying photographs have the following information in common:

Photographer: Donald S. Napoli. Date of Photographs: March 2003.

Location of original negatives: Napa Landmarks, Inc., 822 Brown Street, Napa, CA.

The views of the accompanying photographs are as follows:

Photo No. 1

North elevation, from the northwest

Photo No. 2

South elevation, from the southeast

Photo No. 3

South elevation, from the east

Photo No. 4

Deck, from the west

Photo No. 5

Pylon and plaque, from the north

Photo No. 6

South elevation and Napa River, from the south

United States Department of the Interior National Park Service

NATIONAL REGISTER OF HISTORIC PLACES CONTINUATION SHEET

Additional Documentation Page 6

First Street Bridge

name of property

Napa Co., CA

county and State

PHOTOGRAPHS

Prints are included separately.




Photo No. 1 North elevation, from the northwest




Photo No. 2 South elevation, from the southeast

United States Department of the Interior National Park Service

NATIONAL REGISTER OF HISTORIC PLACES CONTINUATION SHEET

Additional Documentation Page _7_

name of property

Napa Co., CA
county and State




Photo No. 3 South elevation, from the east




Photo No. 4 Deck, from the west

United States Department of the Interior National Park Service

NATIONAL REGISTER OF HISTORIC PLACES CONTINUATION SHEET

Additional Documentation Page 8

First Street Bridge

name of property

Napa Co., CA





Photo No. 5 Pylon and plaque, from the north



Photo No. 6 South elevation and Napa River, from the south

United States Department of the Interior National Park Service

NATIONAL REGISTER OF HISTORIC PLACES CONTINUATION SHEET

Additional Documentation Page 9

First Street Bridge
name of property

Napa Co., CA
county and State

LOCATION MAP

A topographic map is included separately.

