NPS Form 10-900 Oct. 1990)		SEGISTER OF HISTORIC PLACES	a TAN	OMB No. 10024-0018
Jnited States Departme lational Park Service	nt of the Interior	DEC 1 0 Sta	OCT 2 5 2001	
National Register Registration Form		131	1486	
lational Register of Historic Pla y entering the information required in the information required in the information of the second s	ces Registration Form (Nuested. If an item does n prials, and areas of signi	inations for individual properties lational Register Bulletin 16A). C not apply to the property being c ficance, enter only categories ar S Form 10-900a). Use a typewrite	complete each item by marking ' focumented, enter ''N/A'' for ''n id subcategories from the instru-	'x" in the appropriate box or ot applicable." For functions, ctions. Place additional
. Name of Property		·		
istoric name	Union Cemet	ery Gardener's Cotta	age	
ther names/site number		·	·	
. Location				
reet & number	Union Cemet	ery	W	Anot for publication
ty or town	Iowa Falls			NZA vicinity
ateIowa	code <u>IA</u>	countyHardin	code083	zip code <u>50126</u>
State/Federal Agency	Cartification			
Signature of certifying of	Rical Society OF	CONA	·	
State of Federal agency				
In my opinion, the prope comments.)	rty 🗌 meets 🗌 does n	ot meet the National Register cr	iteria. (See continuation she	et for additional
Signature of certifying of	ficial/Title	Date		
State or Federal agency	and bureau			
National Park Service	e Certification	loge	·	· · · · · · · · · · · · · · · · · · ·
erreby certify that the propert dentered in the National See continuation	ry is: Register.	Galand Signature of the t	keeper Beall	Date of Action 1・24・のこ
determined eligible for National Register	the			
determined not eligible National Register.				
removed from the Nation Register.				
other, (explain:)				
******		······································		
	,	,		

Union Cemetery Gardener's Cottage Hardin County, IA Name of Property County and State 5. Classification **Ownership of Property Category of Property** Number of Resources within Property (Check as many boxes as apply) (Check only one box) (Do not include previously listed resources in the count.) 12x private x building(s) Contributing Noncontributing Dublic-local □ district 0 1 _ buildings 🗆 site Dublic-State D public-Federal Structure _ sites □ object structures _ objects 1 0 Total Name of related multiple property listing Number of contributing resources previously listed (Enter "N/A" if property is not part of a multiple property listing.) in the National Register Architectural & Historical Resources of Iowa Falls, IA 0 6. Function or Use **Historic Functions Current Functions** (Enter categories from instructions) (Enter categories from instructions) FUNERARY FUNERARY 7. Description Architectural Classification **Materials** (Enter categories from instructions) (Enter categories from instructions) LATE 19th/EARLY 20TH C. American Movements: CONCRETE foundation ___ Craftsman/Bungalow STONE walls _ STUCCO CLAY TILE roof __ other _

Narrative Description

(Describe the historic and current condition of the property on one or more continuation sheets.)

8. Statement of Significance

Applicable National Register Criteria (Mark "x" in one or more boxes for the criteria qualifying the property for National Register listing.)

- XX A Property is associated with events that have made a significant contribution to the broad patterns of our history.
- □ B Property is associated with the lives of persons significant in our past.
- XX C Property embodies the distinctive characteristics of a type, period, or method of construction or represents the work of a master, or possesses high artistic values, or represents a significant and distinguishable entity whose components lack individual distinction.
- D Property has yielded, or is likely to yield, information important in prehistory or history.

Criteria Considerations

(Mark "x" in all the boxes that apply.)

Property is:

- □ A owned by a religious institution or used for religious purposes.
- B removed from its original location.
- **C** a birthplace or grave.
- D a cemetery.
- E a reconstructed building, object, or structure.
- □ F a commemorative property.
- G less than 50 years of age or achieved significance within the past 50 years.

Narrative Statement of Significance

(Explain the significance of the property on one or more continuation sheets.)

9. Major Bibliographical References

Bibilography

(Cite the books, articles, and other sources used in preparing this form on one or more continuation sheets.)

Previous documentation on file (NPS):

- preliminary determination of individual listing (36 CFR 67) has been requested
- previously listed in the National Register
- previously determined eligible by the National Register
- designated a National Historic Landmark
- recorded by Historic American Buildings Survey
- recorded by Historic American Engineering Record #

Hardin County, IA

County and State

Areas of Significance (Enter categories from instructions) SOCIAL HISTORY ARCHITECTURE **Period of Significance** 1918-1951 **Significant Dates** 1918 Significant Person (Complete if Criterion B is marked above) N/A **Cultural Affiliation** Architect/Builder Peddicord, W.L. (Archt) Primary location of additional data: XX State Historic Preservation Office □ Other State agency □ Federal agency

- XX Local government
- University
- Other ·
- Name of repository:

	<u>y Gardener's</u> Cottage		Hardi	n County, IA	
Name of Property			County and	State	
10. Geographical	Data				
Acreage of Prope	tyLess than one acre.				
UTM References (Place additional UTM	references on a continuation sheet.)				
1 1 5 4 77 Zone Easting 2 1	8 2 0 4 7 0 8 2 0 0 Northing		3 Zone 4 See	Easting Northing Continuation sheet	
Verbal Boundary (Describe the boundari	Description ies of the property on a continuation sheet.)				
Boundary Justific (Explain why the boun	ation daries were selected on a continuation sheet.)				
11. Form Prepare	ed By				
name/title	Molly Myers Naumann, Consultant	<u></u>			
organization			_ date	May 2001	
street & number	167 West Alta Vista		telephone	(641) 682–2743	
city or town	Ottumwa	_ state	IA	zip code <u>52501–1437</u>	
Additional Docum					
Submit the following it	ems with the completed form:				
Continuation She	ets				
Maps					
A USGS n	nap (7.5 or 15 minute series) indicating the pr	operty's	location.		

A Sketch map for historic districts and properties having large acreage or numerous resources.

Photographs

Representative black and white photographs of the property.

Additional items

(Check with the SHPO or FPO for any additional items)

Property Owner							
(Complete this item at the request of SHPO or FPO.)							
name	Ladies Social Gathering, Inc.	c/o Sue Crotty					
street & number_	1600 River Road	telephone(641) 648-4017					
city or town	Iowa Falls	stateIA zip code _50126					

Paperwork Reduction Act Statement: This information is being collected for applications to the National Register of Historic Places to nominate properties for listing or determine eligibility for listing, to list properties, and to amend existing listings. Response to this request is required to obtain a benefit in accordance with the National Historic Preservation Act, as amended (16 U.S.C. 470 et seq.).

Estimated Burden Statement: Public reporting burden for this form is estimated to average 18.1 hours per response including time for reviewing instructions, gathering and maintaining data, and completing and reviewing the form. Direct comments regarding this burden estimate or any aspect of this form to the Chief, Administrative Services Division, National Park Service, P.O. Box 37127, Washington, DC 20013-7127; and the Office of Management and Budget, Paperwork Reductions Projects (1024-0018), Washington, DC 20503.

National Register of Historic Places Continuation Sheet Hardin Co

Hardin County, Iowa Union Cemetery Gardener's Cottage

Section number 7

Page 1

DESCRIPTION:

Union Cemetery is located in the north central part of Iowa Falls, three blocks west of Main Street and south of Siloam Avenue. The Ellsworth Community College campus borders it on the east, the Ira Nichols Bird Refuge on the west, and St. Mark's Catholic Cemetery on the south. The Gardener's Cottage is located near the center of the cemetery, at the southwest corner of the north half of the 1st Addition. It faces south and is on the north side of Locust Avenue. This part of the cemetery is relatively flat.

The Gardener's Cottage (1918) is a very good example of a small Craftsman design of the period. It was designed by architect W.L. Peddicord. No information concerning Peddicord and/or his career has been located. He was not included in Shank's book on historic lowa architects.

The cottage is a single story brick and hollow tile building with low pitched hip roof. The building appears to have been built on a concrete slab with footings. It measures approximately 22' x 28' with a full porch across the front measuring approximately 12' x 28'. The exterior walls are of cobblestone and pebbledash stucco (kellestone). The cobblestone extends up 32" from the ground, and is capped by a row of brick headers. The stucco then extends 5'10" to the eaves. The windows and doors are all wood framed. The windows are double hung with a single light on the bottom, and a star-patterned upper sash. The windows in the doors repeat this star pattern. The corners of the building are defined by tapered cobblestone piers that extend from ground level up and through the roof for another 3'. These piers measure 3' across the bottom and are 2'5" wide" as they pass through the roofline. The clay tile roof has eaves which extend 3' beyond the walls, with decorative braces below. A single stone chimney is located at the peak of the hip roof.

Fenestration across the façade (south elevation) includes a double window, two doors, and another double window. The doors each enter into one of the two rooms in the cottage. Along the east elevation there is a central door which is flanked by a single window on each side. Both the north (rear) and west elevations contain two windows.

The porch can be more properly termed a porte cochere as a concrete drive runs through it. This would allow family members to come to make arrangements or to gather here before the service. The porch features a flat roof which is supported by two massive cobblestone piers. These piers have the same dimensions as those found on the corners of the building. At the top, two 2"x12" beams stretching between the piers appear to support the roof. The stone piers are linked by a 3' tall cobblestone wall that has a cap of textured brownblack brick. Two 12" square brick posts are symmetrically placed on top of this wall to provide additional roof support.

On the interior there are two rooms and a small restroom. The east room is larger and is used as an office. It features a tile floor and modern paneling on the walls. The west room has been used primarily for tool storage over the years and appears relatively unaltered. The

National Register of Historic Places Continuation Sheet Hardin Co

Hardin County, Iowa Union Cemetery Gardener's Cottage

Section number 7

Page 2

restroom received new fixtures in 1959. In 1967 a large (18' x'30') addition was made to the west end of the cottage to house tractors and mowers. This was highly intrusive visually, but it was removed in the spring of 2001, thereby restoring the integrity of this cottage.

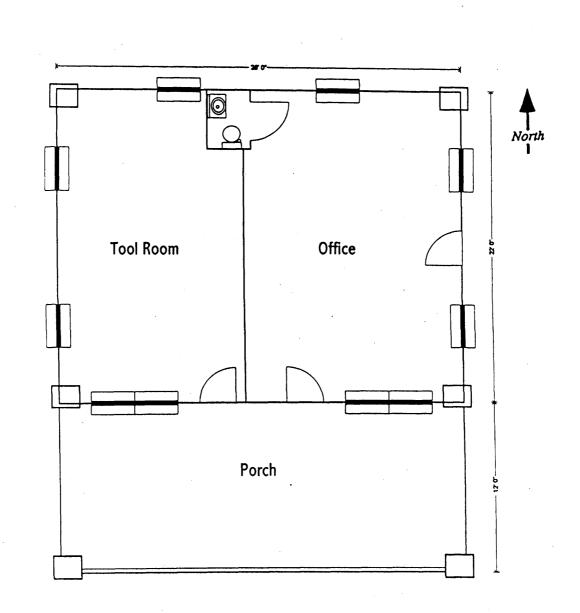
This building is a true jewel of a Craftsman cottage. It features the hip roof found on only about 10% of the Craftsman designs, but it illustrates the interest in textured materials that was common to the style. The use of clay tile for the roof, cobblestones and highly textured stucco for the exterior walls is representative of both the style and period. The star-patterned windows are more commonly found in Neo-Classical designs of the period (see the 1st National Bank, 601 Washington, Iowa Falls, NRHP) but do not detract from the overall design. The level of integrity of this building is outstanding.

National Register of Historic Places Continuation Sheet Hardin Co

Hardin County, Iowa Union Cemetery Gardener's Cottage

Section number 7

Page 3 ·



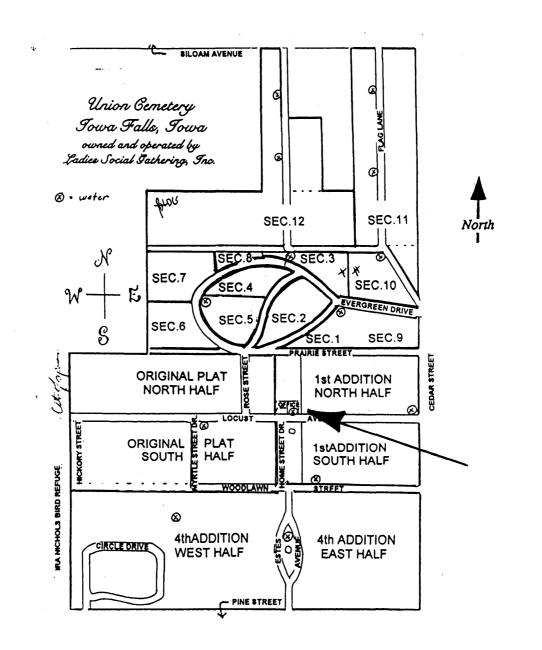
Floor Plan of Gardener's Cottage

National Register of Historic Places Continuation Sheet Hardin Continuation

Hardin County, Iowa Union Cemetery Gardener's Cottage

Section number 7

Page 4



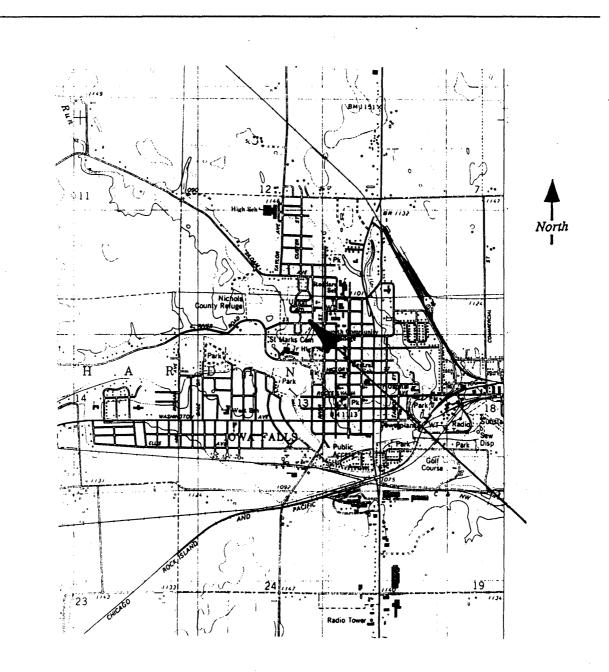
Map of Union Cemetery Arrow indicates location of Gardener's Cottage

National Register of Historic Places Continuation Sheet Hardin Co

Hardin County, Iowa Union Cemetery Gardener's Cottage

Section number 7

Page 5



U.S.G.S. Map of Iowa Falls (West) Location of Union Cemetery indicated by arrow

National Register of Historic Places Continuation Sheet Hardin Co

Hardin County, Iowa Union Cemetery Gardener's Cottage

Section number 8

Page 6

STATEMENT OF SIGNIFICANCE:

The Gardener's Cottage (1918) in Union Cemetery, Iowa Falls, Iowa is locally significant under Criterion A as a strong example of women's history, and is locally significant under Criterion C as a fine example of a Craftsman cottage.

This cottage was built in 1918 under a contract issued by the Ladies Social Gathering. This group of women has owned and operated Union Cemetery since it was established in 1859.

When Iowa Falls was originally laid out in 1855, no provision was made for a burying ground, or cemetery. So the women of the community took it upon themselves to remedy this problem. (Ira Nichols described the founding of the cemetery is his <u>History of Iowa Falls</u>.) The women formed an organization originally called the Social Gathering of Iowa Falls with the objective "to be the aid in purchasing grounds for the cemetery or fencing or adorning the same; shall obtain admission fees, buy and sell various articles and receive donations to accomplish said object." The original officers were Mrs. H.P. Jones, president; Mrs. J.S. Estes, vice president; Mrs. J.S. Smith, secretary; and Mrs. Joshua Sayer, treasurer.

To raise money to buy the land the ladies immediately began making shirts, overalls, and stockings, and piecing quilts. In August 1860 they purchased four and one-half acres at \$40 per acre, from the three men who had laid out the town. These men laid out the terms of the sale including the fact that they would like the ladies to make full payment for the land within twelve months.

This original part of the cemetery was covered with trees, shrubs, and bushes. The ladies had the trees cut and sold for wood. Then the ladies met on a specific day, each bringing a man (with axe, hatchet, scythe and rake) with her to work on clearing the shrubs and bushes. At the end of the day the area was cleared and a picnic was served.

By the summer of 1861 the ladies were out of debt. They reorganized as the Ladies Social Gathering with new officers. Mrs. Sarah Estes was president; Mrs. C.M. Hyer, vice president; Mrs. L.O. Bliss, secretary; and, Mrs. Abbie Foster, treasurer. Mrs. Estes remained president until her death in 1906. She was succeeded by Mrs. E.S. Ellsworth who served until her death in 1935.

One of the ladies' best fundraisers was a Fair that they held on New Years Eve. In 1863 the Hardin Sentinel noted "The attendance was large and the oysters and turkey served up in the best of manners. A good display of curiosities, a post office, a grab bag, etc. contributed to the general variety of the fair. Jones & Sibley's five-piece band discoursed most excellent music. The receipts of the evening far exceeded the expectations of the ladies." Each year the Fair brought in about \$200.

National Register of Historic Places Continuation Sheet Hardin Count

Hardin County, Iowa Union Cemetery Gardener's Cottage

Section number 8

Page 7

In 1865 a \$600 holding vault was built to hold the bodies of those in died in the winter until the ground thawed in the spring. In 1868 the ladies set out 200 evergreens, 200 soft maples, and 60 hard maples. Some of the evergreens are still standing in 2001. The first addition to the cemetery was made in the early 1870s when the ladies purchased additional land immediately east of the original four and one-half acres. A stone wall and iron fence were built at the main entrance. Later additions were made to the south and north of the original portion. Around 1885 a large (14' in diameter) fountain was installed near the center of the cemetery. Two family mausoleums are found on the cemetery grounds. In 1895 the Catholic Cemetery (St. Mark's) was incorporated adjoining Union Cemetery on the south.

As early as 1900 minutes of the Ladies Social Gathering include a motion made and carried to erect "a suitable building for use of the Sexton during stormy weather." In 1901 the motion was to "build a suitable Sexton house of frame," and the same motion was made again in 1902. It appears that nothing was done about it at that time.

In May 1918 the board of directors of the Ladies Social Gathering authorized the construction of

....a chapel and mortuary in Union Cemetery this summer. The structure will be finished in kellestone and is to have a tile roof. It will include a small chapel, a rest room, sexton's room, porch, and cement walks. W.L. Peddicord is the architect. He will also have supervision of the construction. The building will fill a long felt need and will be a great convenience to the town and vicinity, besides adding much to the appearance of the cemetery. The public is indebted to the Social Gathering for the excellent care of the cemetery, which has always been characteristic of the efficient management through the years. (Hardin County Citizen, 31 May 1918)

The lowa Falls Sentinel carried an article the same week about the new building. It noted that it would be "....a structure which will add much to the beauty of the cemetery, and at the same time will afford a convenience that the public has long needed."

The small building has evidently served a variety of purposes over the years, and has had a variety of names. It does not appear that it was ever used as a chapel. The west part was specifically for the Sexton's tools and has apparently always served that function. The building was referred to as "the tool house" when the east half was turned into an office in 1959. At that time new floor and wall coverings were added, a new lavatory and sink were installed, and a concrete drive was poured under the canopy. (Minutes of the Ladies Social Gathering, April 1959) In 1967 an addition was made to the west end of the building to accommodate the tractor and mowers. (This addition was removed in May 2001.)

There have been a total of ten additions to the cemetery, many of the roads are now blacktopped, and beautification projects continue. Today the cemetery receives some funding from United Way and the City of Iowa Falls. Many of the current members are

National Register of Historic Places Continuation Sheet Hardin County, I

Hardin County, Iowa Union Cemetery Gardener's Cottage

ŧ

Section number 8

Page 8

descendents of the founders. The American Cemetery Magazine called the Ladies Social Gathering "the oldest cemetery organization west of the Mississippi which has been in continuous operation. Today it stands as a tribute to the pioneer women of the West and their descendants."

Architecturally the Gardener's Cottage is a fine example of Craftsman design. Although the architect who designed it is not well known, the work speaks for itself. It illustrates the interest in texture that was an important element of the style, with the combination of cobblestone, brick, pebbledash stucco, wood trim, and clay tile roof. The brick and hollow tile construction method was common to both the style and period, making a building virtually fire-proof. Many Craftsman houses, and this is basically a house, were of the small, cottage type. Single story and one and one-half story houses were among the most popular. Going through pattern books and mail order catalogs of the period, these small Craftsman cottages are found in abundance. The Gordon-Van Tine catalog of 1917 offered a "Substantial Hip-roof Cottage with Convenient Porch" that is much like the Gardener's Cottage in size and shape as well as design. The unaltered quality of this cottage is unusual.

The desire of the Ladies Social Gathering not only to preserve this cottage, but to show their pride in it through its nomination to the National Register of Historic Places, is to be commended.

National Register of Historic Places Continuation Sheet Hardin Co

Hardin County, Iowa Union Cemetery Gardener's Cottage

Section number 9 & 10 Page 9

BIBLIOGRAPHY:

American Cemetery Magazine. "Women of Iowa Falls Run the Cemetery." June 1958.

Hardin County Citizen. 31 May 1918. "Chapel for Union Cemetery."

Hardin County Historical Society. <u>History of Hardin County, Iowa</u>. Eldora, IA: Hardin County Historical Society, 1981.

Iowa Falls Sentinel. 28 May 1918. "Fine Improvement."

McAlester, Virginia and Lee. <u>A Field Guide to American Houses</u>. New York: Alfred A. Knopf, Inc., 1984.

Minutes of the Ladies' Social Gathering, Inc. 1884-1967.

Naumann, Molly Myers. <u>Architectural & Historical Resources of Iowa Falls, Iowa: 1851-1941</u>. A Multiple Property Documentation Form for the National Register of Historic Places. Prepared for the Iowa Falls Historic Preservation Commission and the State Historical Society of Iowa, 1993.

Nichols, Ira. History of Iowa Falls: 1900-1950. Iowa Falls, IA: Hecht Printing Co., 1956.

Shank, Wesley I. <u>Iowa's Historic Architects: A Biographical Dictionary</u>. Iowa City, IA: University of Iowa Press, 1999.

Union Cemetery, Iowa Falls, IA. "Rules & Regulations," 1 January 2000.

GEOGRAPHIC DATA:

Verbal Boundary Description

A parcel of land in the SW corner of the North Half of the 1st Addition to Union Cemetery, Iowa Falls, IA, beginning at a point on the north side of Locust Avenue, 10' east of the SE corner of the cottage, thence north 44', thence west 44', thence S 44', thence east 44' to the point of beginning. This includes an area 10' around the cottage on the west, north, and east sides, bounded by Locust Avenue on the S.

Boundary Justification

This is the area historically associated with this resource.

National Register of Historic Places Continuation Sheet Hardin Cou

Hardin County, Iowa Union Cemetery Gardener's Cottage

Section number Photos Page 10

The photographs submitted with this nomination were taken by Frank McCord in July 2001. The negatives are in the files of the Ladies Social Gathering, Inc.

- 1) Façade, looking N
- 2) Façade & east elevation, looking NW
- 3) East and north elevations, looking SW
- 4) North elevation, looking SSW
- 5) West and south elevations, looking NE
- 6) Detail: Corner post and chimney, looking NE
- 7) Detail: Doors and windows on façade, looking NW
- 8) Interior: East room (office), looking SE