National Register of Historic Places Registration Form

1149


This form is for use in nominating or requesting determinations for individual properties and districts. See instructions in *How to Complete the National Register of Historic Places Registration Form* (National Register Bulletin 16A). Complete each item by marking "x" in the appropriate box or by entering the information requested. If an item does not apply to the property being documented, enter "NA" for "not applicable." For functions, architectural classification, materials, and areas of significance, enter only categories and subcategories from the instructions. Place additional entries and narrative items on continuation sheets (NPS Form 10-900a). Use a typewriter, word processor, or computer, to complete all items.

	perty
	Manage Ditah
istoric name	Upper Ditch
ther names/site	number Logan/Esterly Upper Ditch (preferred)
 	
. Location	Historia Channel of Logan/Estable Union Ditch
treet & number	Historic Channel of Logan/Esterly Upper Ditch South of Cave Junction, Oregon (Oregon and Not for publication California
ty or town	Cave Junction (USDI BLM Medford District) vicinity
tate	Oregon code OR county Josephine code 033 zip code 97523
State/Federal	Agency Certification
Historic Places meets nationally Signature of c	r determination of eligibility meets the documentation standards for registering properties in the National Register of s and meets the procedural and professional requirements set forth in 36 CFR Part 60. In my opinion, the property does not meet the National Register criteria. I recommend that this property be considered significant statewide locally. (See continuation sheet for additional comments.) Sertifying official/Title Date
	, the property 🛮 meets 🗆 does not meet the National Register criteria. (🗆 See continuation sheet for additional
Signature of c	certifying official/Title Deputy SHPO Date
Signature of o	certifying official/Title Deputy SHPO Date State HIstoric Preservation Office
Signature of o	certifying official/Title Deputy SHPO Date
Signature of o Oregon State or Fede	certifying official/Title Deputy SHPO Date State HIstoric Preservation Office oral agency and bureau
Signature of coregon State or Fede National Parthereby certify that	certifying official/Title Deputy SHPO Date State HIstoric Preservation Office oral agency and bureau k Service Certification the property is: Date of Action
Signature of oregon State or Fede National Parthereby certify that	certifying official/Title Deputy SHPO Date State HIstoric Preservation Office iral agency and bureau k Service Certification the property is: Bignature of the Keeper Entered III the Keeper Date of Action Entered III the Register Control of the Register Control o
Signature of oregon State or Fede National Parthereby certify that entered in the seed of	certifying official/Title Deputy SHPO Date State HIstoric Preservation Office oral agency and bureau k Service Certification the property is: he National Register. continuation sheet. eligible for the Register
Signature of coregon State or Fede National Parthereby certify that See See See See See See See See See Se	certifying official/Title Deputy SHPO Date State HIstoric Preservation Office oral agency and bureau k Service Certification the property is: he National Register. continuation sheet. eligible for the Register continuation sheet. not eligible for the
Signature of coregon State or Fede 1. National Part hereby certify that whereby certify that See determined National Feder determined National Feder National Feder National Feder	certifying official/Title Deputy SHPO Date State HIstoric Preservation Office oral agency and bureau k Service Certification the property is: he National Register. continuation sheet. eligible for the Register continuation sheet. not eligible for the

NPS Form 10-900 (Oct. 1990)

United States Department of the Interior National Park Service

National Register of Historic Places Registration Form



This form is for use in nominating or requesting determinations for individual properties and districts. See instructions in How to Complete the National Register of Historic Places Registration Form (National Register Bulletin 16A). Complete each item by marking "x" in the appropriate box or by entering the information requested. If an item does not apply to the property being documented, enter "N/A" for "not applicable." For functions, architectural classification, materials, and areas of significance, enter only categories and subcategories from the instructions. Place additional entries and narrative items on continuation sheets (NPS Form 10-900a). Use a typewriter, word processor, or computer, to complete all items.

1. Name of Pro	perty		
historic name	Upper Ditch		
other names/site	numberLogan/	Esterly Upper Ditch (preferred)	
2. Location			
street & number	Historic Chan South of Cave	nel of Logan/Esterly Upper Ditch Junction, Oregon (Oregon and California	I not for publication
city or town	Cave Junction	(USDI BLM Medford District)	_ L vicinity
state		OR county Josephine code 033) zip code _97523
3. State/Federa	Agency Certification		
nationally		legister criteria. I recommend that this property be considered significate continuation sheet for additional comments.) Date	Caπt -
	ral agency and bureau	oes not meet the National Register criteria. (See continuation sh	eet for additional
Signature of c	certifying official/Title	Date	
State or Fede	eral agency and bureau		
4. National Par	k Service Certification		
I hereby certify that	• • •	Signature of the Keeper	Date of Action
	he National Register. continuation sheet.		
determined National I	eligible for the		
	not eligible for the		
	om the National		
other, (expl	ain:)		

Logan/Esterly Upper Ditc

nogum naccity opper	Ditti	Josephine Oregon	
Name of Property		County and State	
5. Classification			
Ownership of Property (Check as many boxes as apply)	of Property Category of Property y boxes as apply) (Check only one box) Number of Resources within Property (Do not include previously listed resources in the col		roperty es in the count.)
□ private□ public-local□ public-State☑ public-Federal	□ building(s)□ district□ site☑ structure□ object	Contributing Noncontribution 1	buildings
		1	
Name of related multiple pr (Enter "N/A" if property is not part of	of a multiple property listing.)	Number of contributing resource in the National Register	
ining Resources of	the Upper Illinois	Valley 0	
6. Function or Use	Orego	n	
Historic Functions (Enter categories from instructions)		Current Functions (Enter categories from instructions)	
INDUSTRY/PROCESSI	ING/EXRACTIVE	NOT IN USE	
7. Description			
Architectural Classification (Enter categories from instructions)		Materials (Enter categories from instructions)	
NO STYLE		foundation	
		walls	

roof _____

other EARTH

Narrative Description (Describe the historic and current condition of the property on one or more continuation sheets.)

Please See Continuation Sheet

Name of Property

Record # _____

	atement of Significance	
Applicable National Register Criteria (Mark "x" in one or more boxes for the criteria qualifying the property for National Register listing.)		Areas of Significance (Enter categories from instructions) INDUSTRY
⊠ A	Property is associated with events that have made a significant contribution to the broad patterns of our history.	
□В	Property is associated with the lives of persons significant in our past.	
□ c	Property embodies the distinctive characteristics of a type, period, or method of construction or represents the work of a master, or possesses high artistic values, or represents a significant and	
	distinguishable entity whose components lack individual distinction.	Period of Significance 1854-1942
□ D	Property has yielded, or is likely to yield, information important in prehistory or history.	
	ria Considerations "x" in all the boxes that apply.)	Significant Dates 1854
Prop	erty is:	
□ A	owned by a religious institution or used for religious purposes.	Cignificant Dance
□В	removed from its original location.	Significant Person (Complete if Criterion B is marked above) N/A
□с	a birthplace or grave.	Cultural Affiliation
	a cemetery.	N/A
	a reconstructed building, object, or structure.	
	a commemorative property.	·
□ G	less than 50 years of age or achieved significance within the past 50 years.	Architect/Builder Unknown
(Expl	rative Statement of Significance ain the significance of the property on one or more continuation sheets.)	
	Major Bibliographical References	
Bibi	lography the books, articles, and other sources used in preparing this form on or	ne or more continuation sheets.)
-	vious documentation on file (NPS):	Primary location of additional data:
_	preliminary determination of individual listing (36	☐ State Historic Preservation Office
	CFR 67) has been requested	☐ Other State agency
	previously listed in the National Register	☑ Federal agency
	previously determined eligible by the National	☐ Local government
۲	Register designated a National Historic Landmark	☐ University ☐ Other
Ċ	recorded by Historic American Buildings Survey	Name of repository: USDI BLM Medford District
	recorded by Historic American Engineering	

Logan/Esterly Upper Ditch	Josephine Oregon
Name of Property	County and State
10. Geographical Data	
Acreage of Property	
UTM References (Place additional UTM references on a continuation sheet.)	
Zone Easting Northing 2	Zone Easting Northing 4
Verbal Boundary Description (Describe the boundaries of the property on a continuation sheet.)	23 See Communion Sheet
Boundary Justification (Explain why the boundaries were selected on a continuation sheet.)	
11. Form Prepared By	
name/titleKatherine C. Atwood (with) Dr	. Ward Tonsfeldt
organization (for) USDI Bureau of Land Mana	agement date August 17, 2000
street & number <u>365 Holly Street</u> Medford D	District (541) 482-8714
city or townAshland	stateOR zip code97520
Additional Documentation	
Submit the following items with the completed form:	
Continuation Sheets	
Maps	
A USGS map (7.5 or 15 minute series) indicating the p	property's location.
A Sketch map for historic districts and properties having	ng large acreage or numerous resources.
Photographs	
Representative black and white photographs of the process of the p	roperty.
Additional items	
(Check with the SHPO or FPO for any additional items)	
Property Owner	
(Complete this item at the request of SHPO or FPO.) Please See Continuation Sheet	
name	
street & number	telephone
city or town	state zip code

Paperwork Reduction Act Statement: This information is being collected for applications to the National Register of Historic Places to nominate properties for listing or determine eligibility for listing, to list properties, and to amend existing listings. Response to this request is required to obtain a benefit in accordance with the National Historic Preservation Act, as amended (16 U.S.C. 470 et seq.).

Estimated Burden Statement: Public reporting burden for this form is estimated to average 18.1 hours per response including time for reviewing instructions, gathering and maintaining data, and completing and reviewing the form. Direct comments regarding this burden estimate or any aspect of this form to the Chief, Administrative Services Division, National Park Service, P.O. Box 37127, Washington, DC 20013-7127; and the Office of Management and Budget, Paperwork Reductions Projects (1024-0018), Washington, DC 20503.

National Register of Historic Places Continuation Sheet

Mining Resources of the Upper Illinois Valley Logan/Esterly Upper Ditch

Section Number: 7 Page:

Summary Description

The Logan/Esterly Upper Ditch is associated with placer mining in the Waldo vicinity from 1854 (the date of ditch construction) to 1942, the end of the historic period. In its individual configuration and relationship to adjacent mining resources, the Logan/Esterly Upper Ditch enables us to clearly understand the technology employed to extract gold from the hillsides. The sections of the Logan/Esterly Upper Ditch situated on federal lands retain integrity of location, design, setting, workmanship and feeling and accurately conveys the waterway's historic associations.

Location and Setting

The Logan/Esterly Upper Ditch is located on lands managed by two federal agencies. Four and one-tenths miles of the 7.6-mile Upper Ditch are included in this nomination. (Although historic mining ditches often had a number of auxiliary ditches, a determination of mileage has been made in this nomination for the main ditch channel only). Portions of the ditch on Bureau of Land Management lands lie in the southwest quarter of Section 27, the northwest and southwest quarters of Section 34, the southeast quarter of Section 33, Township 40 South, Range 8 West (W.M.), and the southwest quarter of Section 3, Township 41 South, Range 8 West, W.M. (Josephine County Assessor's Plats 40-8-27, 40-8-34, 40-8-33 and 41-8-3). Portions of the ditch managed by the Siskiyou National Forest. These portions extend into the northeast and southeast quarters of Section 4, the northeast quarter of Section 9, the northwest and the southwest quarters of Section 10, and the northwest and southwest quarters of Section 15, Township 41 South, Range 8 West, (W.M). (Josephine County Assessor's Plats 41-8-4, 41-8-9, 41-8-10 and 41-8-15). Crossing the California border, the ditch crosses Siskiyou National Forest land in the northeast and southeast quarters of Section 33 and the northeast and southeast quarters of Section 4, Township 19 North, Range 5 East, (H.M.) (Del Norte County Assessor's Plats 19-5-4 and 19-5-33). Access to the Bureau of Land Management ditch portions are from an unpaved road to Allen Gulch that leads from the Waldo Lookout Road. Access to the Siskiyou National Forest Service portions of the ditch is from Forest Service Road 4904-001.

On Bureau of Land Management property, the Logan/Esterly Upper Ditch lies along steep, thickly forested ridge slopes above the placer diggings in Scotch and Allen

National Register of Historic Places Continuation Sheet

Mining Resources of the Upper Illinois Valley Logan/Esterly Upper Ditch

Section Number: 7 Page: 2

Gulches at an elevation that ranges between 1,850 and 1,980 feet above sea level. On Siskiyou National Forest lands, the ditch elevation is slightly higher, ranging between 1,920 and 2,000 feet above sea level. The ditch is contains on-site plant community that is highly variable, but includes mixtures of Douglas fir, ponderosa pine, cedar, black and white oak, madrone, tanoak, manzanita, buckbrush, and poison oak. Water for the ditch was taken from the East Fork Illinois River (Budy 1999:35HS11-396).

Site Description

About two miles of the Logan/Esterly Upper Ditch and a collapsed tunnel are preserved above the diggings in Scotch and Allen gulches. The ditch channel varies between three and four feet in depth and between five to ten feet in width. In several locations, the total width of the ditch including the adjacent berm totals between fifteen to twenty feet in width.

For purposes of this nomination, the portion identified as Section 1 of the Logan/Esterly Ditch, begins in California on Siskiyou National Forest lands where the ditch ranges from three to six feet in width. Depth of the ditch channel in this area ranges from one foot to five feet. Several wooden trestles and flumes that originally crossed streams and gulches were destroyed by wildfires in 1987. The ditch has undergone sedimentation in some locations (Thompson 1988: FS Site # SK-388).

The second portion of the ditch is a well-preserved portion that extends from the south edge of the High Gravel Mine around the slopes of Allen and Scotch gulches. Hydraulic mining washed out several sections of the Logan/Esterly Upper Ditch where it traversed the High Gravel Mine property. The main channel of the Logan/Esterly Upper Ditch, extends from the tunnel mouth (previously recorded by Kelly 1999b) along the slope on the west side of Allen Gulch. Here the ditch channel is very large, measuring ten to twelve feet wide with a four foot wide berm, and four feet in depth. The ditch is well preserved from the mouth of the tunnel to the workings of the High Gravel Mine. The tunnel, now collapsed, once ran under the saddle at an elevation of about 1850 feet and provided water to Waldo and Fry gulch diggings (Budy 1999: 35HS396; Thompson 35HS11-396).

National Register of Historic Places Continuation Sheet

Mining Resources of the Upper Illinois Valley Logan/Esterly Upper Ditch

Section Number: 7 Page: 3

The northernmost portion of the Logan/Esterly Ditch comprises a pipeline ditch that extends from the tunnel mouth southeast along the upper slope above the Plataurica Mine to a point above unidentified hydraulic cuts to the south. Workers for the Plataurica Mining Company that worked Allen Gulch from 1929 to about 1942, probably built the pipeline in the 1930s (DOGAMI 1952: 211; Shenon 1933: 185). In this segment, the ditch is approximately one and one-half feet deep and three feet wide and is oriented along the slope at a bearing of about 50 degrees. The pipeline ditch is overgrown with manzanita and buckbrush (Budy 1999:35HS11-396).

Integrity

On Bureau of Land Management lands, the Logan/Esterly Upper Ditch is well preserved in Sections 27, 33, and 34 (T.40S., R.8W.) except where workings at the High Gravel and Cameron mines have compromised it. On Siskiyou National Forest lands the ditch is intact except at a few locations where the it has experienced erosion and sedimentation. The Logan/Esterly Upper Ditch retains its integrity of location, setting, design, and feeling and conveys the associations with placer mining activities in the Waldo vicinity. The ditch enables the observer to understand the mining and water manipulation technology that significantly affected development in the Upper Illinois Valley.

National Register of Historic Places Continuation Sheet

Mining Resources of the Upper Illinois Valley Logan/Esterly Upper Ditch

Section Number: 8 Page: 1

Significance

The Logan/Esterly Upper Ditch, like other mining ditches, had many names throughout its long history. For purposes of this nomination, the Logan and Esterly names, prominently associated with the ditch during the period of significance have been selected to identify the waterway.

The Logan/Esterly Upper Ditch, one of six properties included in this nomination that related to the Logan/Esterly mining operations, was constructed in 1854 and used continuously until 1942. It is locally significant for its association with mining technology and water manipulation in the Upper Illinois Valley, Waldo vicinity. Submitted as part of a multiple property submission, "Mining Resources of the Upper Illinois Valley, Oregon," the Logan/Esterly Upper Ditch represents its associated historic context, "Gold Placer Mining and Development of the Waldo Vicinity, 1851-1942." The Logan/Esterly Upper Ditch meets the registration requirements outlined in the registration document. It was developed in the historic period and retains its integrity of location, setting, design and feeling to evoke direct historic associations with mining in the Upper Illinois Valley. The Logan/Esterly Upper Ditch is eligible to the National Register of Historic Places under Criterion A.

History

The Logan/Esterly Upper Ditch is consistently referred to as the Upper Ditch on historic documents, but its name changes according to specific ownership at the time. Several names recur frequently: Sailors' Diggings Water Mining and Milling Company Upper Ditch (Josephine County Mining Records; cited in Atwood 1999; Street and Street 1973), Logan's Upper Ditch (Waldo CGMC Map 1911), and Esterly's Upper Ditch (Watermaster's Map n.d.).

The Logan/Esterly Upper Ditch [Upper Ditch] is one of two ditches built by the Sailors' Diggings Water Mining and Milling Company (Street and Street 1973:3). The company, organized in 1852 to bring water from the East Fork Illinois to the mines in the Waldo vicinity, consisted of B.J. Bell, R.H. Deaderrich, Henry Kenady, George Sam Rice, Sherman Stevens, James B. Taylor, and John Walters. These men used the water to

National Register of Historic Places Continuation Sheet

Mining Resources of the Upper Illinois Valley Logan/Esterly Upper Ditch

Section Number: 8 Page: 2

operate their own mines, and to run a sawmill, but they also sold water to other mine owners (Budy 1999: 35HS11-396).

The Mining and Milling Company built the Upper Ditch in 1854 to bring water to the upper portions of the diggings in Scotch, Allen, and Sailors' gulches. By means of a tunnel, the ditch also provided water to Waldo and Fry Gulch mines. The original ditch was constructed at a cost of \$75,000 or \$80,000, and "...when fairly well underway, paid for itself in the first year" (Raymond 1870:213; cited in Shenon 1933c:179). A local resident in 1870 noted that the ditch proved to be a good investment for stock holders, "It paid heavy dividends to its stock holders for ten or twelve years, and many parties who live sumptuously every day "owe their fortune to their connection with the Sailor Diggings Ditch Company" (Shenon 1933c:179 cited in Budy 1999:35HS11-396). Miners who purchased the water, however, had a different view and claimed that "...the company gouged them for every dollar they could get" (Street and Street 1973:3; Budy 1999:35HS11-396).

In 1883, George Simmons acquired extensive mining property located on the former Samuel Scott Donation Land Claim. He soon sold a half-interest in the property to Frank Ennis and Theodoric Cameron. Mining records show that Frank Ennis et. al. established the group first placer location on February 26, 1883 (Josephine County Mining Records 4:368). In 1887 Theodoric Cameron located additional mining ground (Josephine County Mining Records 5:135). Holding 900 acres, the firm was known as Ennis, Simmons and Co. (Josephine County Deeds 3:300; *Rogue River Courier* July 30, 1886; Chapman Publishing Company 1904:229).

Simmons, Cameron and Ennis obtained water rights to the two ditches built by the Sailors' Diggings Water Mining and Milling Company and put in a long placer mining tail race more than three miles long and in some places over seventy feet deep. In 1886 the local newspaper noted, "The company has an immense ditch which they take from the river on the line of the old ditch but which has been enlarged...(*Rogue River Courier* July 30, 1886 in Street:1973: 30).

Ennis eventually sold out his interest in the company and when James T. Logan joined Simmons and Cameron in the endeavor, the mine became known as the Simmons,

National Register of Historic Places Continuation Sheet

Mining Resources of the Upper Illinois Valley Logan/Esterly Upper Ditch

Section Number: 8 Page:

Cameron and Logan Mine. In September 1900, Logan married Ella Simmons, daughter of George and Jane Simmons. Following his father-in-law's death on October 6, 1901, Logan assumed management of operations and gradually the mines and the Upper Ditch acquired the his name (Josephine County Marriage Records; Chapman Publishing Company 1904: 986; *Grants Pass Daily Courier* December 31, 1927, 1:6; Grants Pass *Bulletin* January 29, 1937,1:6; Josephine County Mining Records, 4:457).

In March 1902 James Logan acquired the Cameron share of the mining property known as the 'Simmons and Cameron claims.' The transfer included improvements described as the Upper Ditch, the Upper race, the Lower Main Pipe Ditch and the main sluice ditch (Josephine County Mining Records 4:476). Beginning about 1907, Logan focused much of his mining efforts on four pits in the French Flat area. While ample water was available during the mining season, Logan operated hydraulic giants in the pits, as well as two hydraulic elevators and one giant for stacking tailings (Shenon 1933:187). The Logan/Esterly Upper and Middle Upper Ditches provided water for these operations.

In 1916 geologists noted that the Logan Simmons and Cameron mine, "commonly known as the Logan Placer," was under option to George Esterly of Seattle, Washington. Engineer L.A. Levensaler of Tacoma had taken charge of investigating the mining prospects of the property (Parks and Swartley 1916:143). The authors described the property at that time:

Several long ditches carry water from the higher portions of the east and west forks of the Illinois River to the placer ground. ... A hydraulic elevator was used to remove material from the pit, which had a maximum depth of about 15 feet.. There are three ditches, the water from one being used in the elevator under a head of 325 feet, that from another being employed in 2 giants, and that from the third being used to clear away the tailings from the end of the sluice at the head of the elevator (Parks and Swartley 1916:143).

On June 26, 1917 George and Marilla Esterly, along with James Logan located a placer claim, and on August 16, 1917 James Logan sold his mining operation to the Waldo Corporation. This newly-formed organization had \$100,000 in capital stock and an office

National Register of Historic Places Continuation Sheet

Mining Resources of the Upper Illinois Valley Logan/Esterly Upper Ditch

Section Number: 8 Page: 4

in Seattle. George M. Esterly was the company's general manager (Josephine County Deed Records 28:276; Josephine County Mining Records 23:233-234).

George Esterly was born June 15, 1868 in Wisconsin. Described in the Portland Oregonian as "one of the best-known mining men in the west," Esterly was a mechanical and mining engineer who had developed extensive Alaskan mining interests. He and his wife, Marilla Esterly invested personal funds in a sizeable tract and gave the name Llano de Oro or Plain of Gold to their extensive mine. With their purchase the mines and the ditch increasingly became known under the Esterly name. The Esterlys replaced or extensively modified the Logan home near the Waldo road and installed a significant amount of up-to-date mining equipment on the property. Esterly would live out his life at Waldo where he died on December 2, 1931 (*Portland Oregonian* December 4, 1931, 19:5-6).

In December 1920, the Waldo Corporation sold mining property, buildings, barns and equipment, not owned personally by the Esterly family, to Victor H. Elfsendahl and Thad Sweek of Seattle (Josephine County Deeds 52:360). In June 1923, these buyers sold the property to G.W. Hales of Cook County Illinois (Josephine County Deed Records 62:512). In the 1930s G.W. Hales leased out the mining property to others who worked the property until July 1942 (Hill 1979: 78). The Logan/Esterly Upper Ditch remained in use by these lessees and others until 1942.

NPS Form 10-900-A

United States Department of the Interior National Park Service

National Register of Historic Places Continuation Sheet

Mining Resources of the Upper Illinois Valley Logan/Esterly Upper Ditch

Section Number: 9 Page: 1

Bibliography

Budy, Elizabeth E.

1999 Logan/Esterly Upper Ditch Cultural Site Record 35HS11-396 (for USDI-BLM Medford District)

Chapman Publishing Company

1904 Portrait and Biographical Record of Western Oregon, Chapman Publishing Company Portland, Oregon.

(DOGAMI) Oregon Department of Geology and Mineral Industries 1942 Oregon Metal Mines Handbook, Bulletin 14-C Southwestern Oregon, Volume 2, Section 1 [Josephine County], Portland, Oregon.

Kelly, Chris

1999b Site Record for 35HS11-396, Sailor's Diggings Ditch Company Tunnel. On File, Bureau of Land Management, Medford District.

Parks, H.M. and A.M. Swartley

1916 *Handbook of the Mining Industry of Oregon*. Oregon Bureau of Mines and Geology, Mineral Resources of Oregon, Volume 2, No. 4.

Shenon, Philip J.

1933c Geology and Ore Deposits of the Takilma-Waldo District, Oregon, Including the Blue Creek District. U.S. Geological Survey Bulletin 846-B Government Printing Office, Washington D.C.

Street, Willard and Elsie Street

1973 Sailors' Diggings. Josephine County. Historical Society Grants Pass, Oregon.

Thompson, Chris L.

1988 Cultural Resource Reconnaissance Report for the Longwood Fire Complex. Report on File Illinois Valley Ranger District, Siskiyou National Forest, Grants Pass, Oregon.

National Register of Historic Places Continuation Sheet

Mining Resources of the Upper Illinois Valley Logan/Esterly Upper Ditch

Section Number: 9

Page: 2

Bibliography (cont)

Waldo Consolidated Gold Mining Company

1911 Map of "Waldo Consolidated Gold Mining Co. of Oregon Property in the Waldo Mining District, Josephine County." Josephine County Historical Society, Grants Pass, Oregon.

National Register of Historic Places Continuation Sheet

Mining Resources of the Upper Illinois Valley Logan/Esterly Upper Ditch

Section Number: 10 Page: 1

A map showing locations of the twenty resources included in this Multiple Property Submission is contained with the cover document. Sections of the USGS maps indicating the location of the Logan/Esterly Upper Ditch accompany the nomination document.

Boundary Description

The Logan/Esterly Upper Ditch is located in Josephine County Oregon and Del Norte County, California. The property is identified on USGS maps O'Brien and Broken Rib quadrangles (7.5 minute series). This nomination includes 4.1 miles of the ditch. The site is further described as follows:

The Upper Ditch begins in Del Norte County California at its head on the East Fork, Illinois River, in the NE 1/4 of section 4, T. 19 N., R. 05 E. (H.M.) This segment of the ditch continues northward into Josephine County, Oregon, to its terminus at the point where the ditch crosses the section line between Sections 15 and 10 into the NE 1/4 Section 15, T. 40 S., R. 8 W. (W.M).

The next segment of the Logan/Esterly Upper Ditch proposed for nomination begins at the point where the Upper Ditch crosses the Section 9/10 line in the NE 1/4 of Section 9, T. 41 S., R. 8 W., (W.M). and continues northwest to the point where the ditch re-crosses the Section 9/10 line, also in the NE 1/4 of Section 9, T. 41 S., R. 8 W., (W.M).

The third segment of the Upper Ditch proposed for nomination begins at the point where the ditch crosses the Section 4/3 line in the SE 1/4 of Section 4, T. 41 S., R. 8 W., W.M. This segment continues northward into Section 33, T. 40 S., R. 8 W., W.M. and eastward into Section 34. The segment continues north to the point where the ditch crosses the eastern boundary of the High Gravel Mine site in the NW 1/4 of Section 34, T. 40 S., R. 8 W. (W.M).

The fourth segment of the Upper Ditch begins at the point where the ditch crosses the northern boundary of the High Gravel Mine site in the SW 1/4 of Section 27, T. 40 S., R. 8 W. This segment of the Upper Ditch continues east and south around the Plataurica Mine site, ending at the point where the ditch crosses the Section 27/34 line in the SW 1/4 of Section 27, T. 40 S., R. 8 W., (W.M).

National Register of Historic Places Continuation Sheet

Mining Resources of the Upper Illinois Valley Logan/Esterly Upper Ditch

Section Number: 10 Page: 2

Boundary Description (cont')

The portions of the Logan/Esterly Upper Ditch thus described constitute the centerline of the linear site. The side boundaries of this linear site are lines of convenience parallel to the ditch extending fifty feet on each side of the channel. The resulting site is 100 feet wide, following the contours of the Logan/Esterly Upper Ditch. The nominated area contains 104.305 acres.

Boundary Justification

The boundaries of the nominated area of the Logan/Esterly Upper Ditch encompasses approximately nine miles of the historic ditch channel on lands administered by the Bureau of Land Management and the U.S. Forest Service.

National Register of Historic Places Continuation Sheet

Mining Resources of the Upper Illinois Valley Logan/Esterly Upper Ditch

Section Number: 10 Page: 3

UTM References

Zone	Location	Easting	Northing
10	1 (n. end)	447058.50135	4656003.70782
	2 (middle High Gravel)	446973.65188	4655321.22294
	3 (n. section s.end)	446955.96485	4652874.59263
	4 (mid. section n. end)	447008.51502	4652211.14683
	5 (s. section n. end)	447451.77106	4650733.49230
	6 (s. section s. end)	448099.96894	4647769.40297

National Register of Historic Places Continuation Sheet

Mining Resources of the Upper Illinois Valley Logan/Esterly Upper Ditch

Section Number:

Page:

Photographs

1

Photographs

Photograph No.1

1) Logan/Esterly Upper Ditch

- 2) T. 40 S. R 8W., (W.M); T.41 S. R. 8W. (W.M.) in Josephine County, Oregon; T 19N., R. 5 E., (H.M.) in Del Norte County, California.
- 3) Photographer: Elizabeth Budy
- 4) Date of Photograph: September 1999
- 5) Negative holder: Bureau of Land Management, Medford District

3040 Biddle Road

Medford, Oregon 97504

- 6) View: Ditch west of tunnel, looking east
- 7) Photograph number 1 of 2

Photograph No.2

- 1) Logan/Esterly Upper Ditch
- 2) T. 40 S. R 8W., (W.M); T.41 S. R. 8W. (W.M.) in Josephine County, Oregon; T 19N., R. 5 E., (H.M.) in Del Norte County, California.
- 3) Photographer: Elizabeth Budy
- 4) Date of Photograph: September 1999
- 5) Negative holder: Bureau of Land Management, Medford District

3040 Biddle Road

Medford, Oregon 97504

- 6) View: along pipeline section of ditch on slope above Plataurica Mine, looking south.
- 7) Photograph number 2 of 2

National Register of Historic Places Continuation Sheet

Mining Resources of the Upper Illinois Valley Logan/Esterly Upper Ditch

Section Number: 11 Page: 1

Property Owner Notification

Bureau of Land Management Ron Wenker, District Manager Grants Pass Resource Area Manager Ann Ramage, Archaeologist Medford Field Office 3040 Biddle Road Medford OR 97504

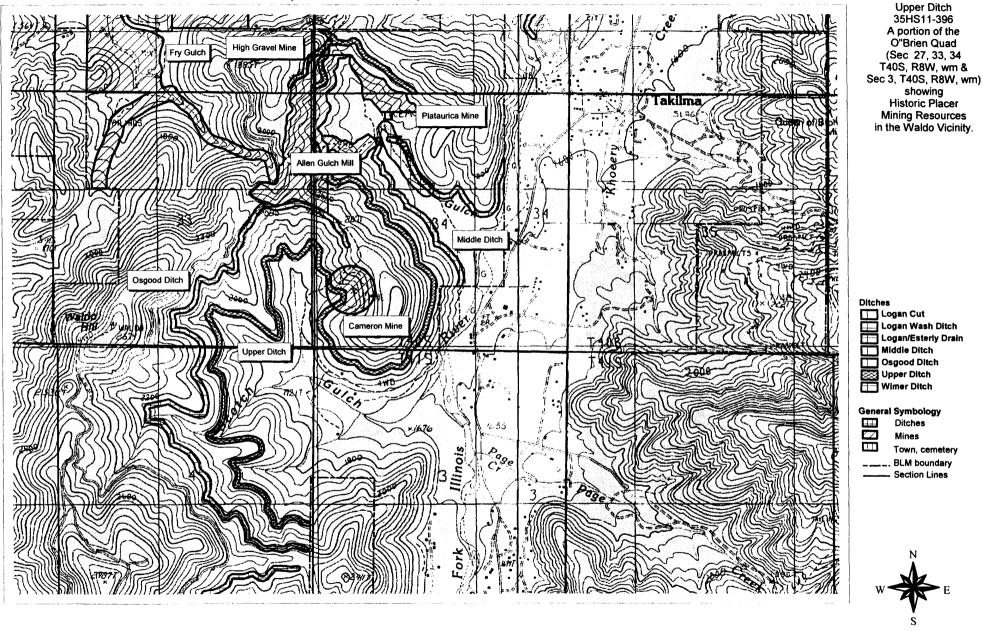
Oregon-Washington State Office Bureau of Land Management Elaine Zielinski, Director Richard Hanes, Cultural Resource Lead PO Box 2965 Portland OR 97208-2965

U.S. Forest Service Jack Williams, Forest Supervisor Siskiyou National Forest Federal Building P.O. Box 520 Medford, Oregon, 97501

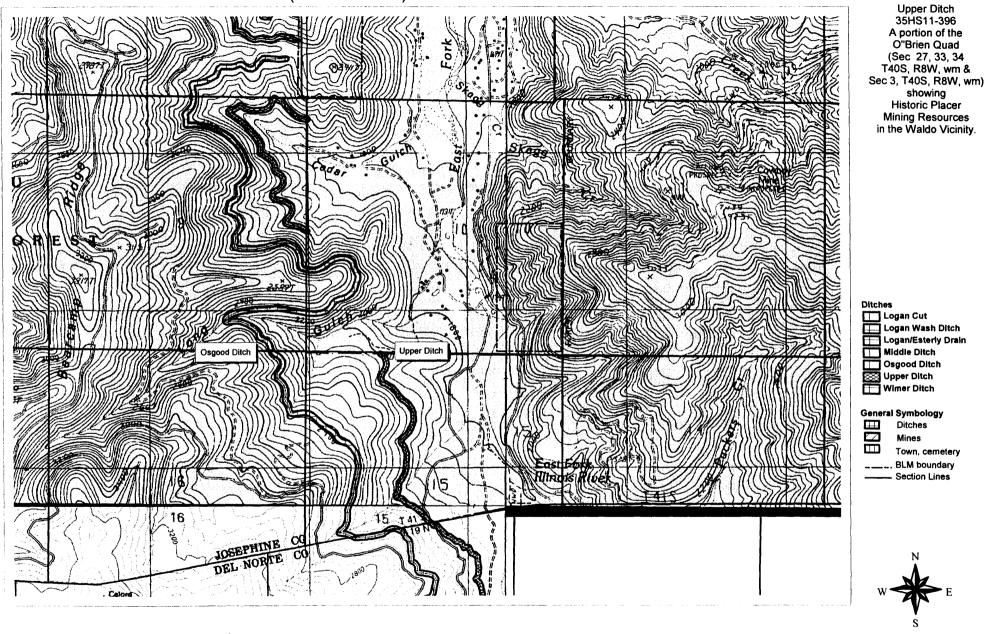
Federal Preservation Officer Certification

Mr. John G. Douglas, Preservation Officer Bureau of Land Management (240) 204-LS 18th and C Streets, NW Washington, DC 20240

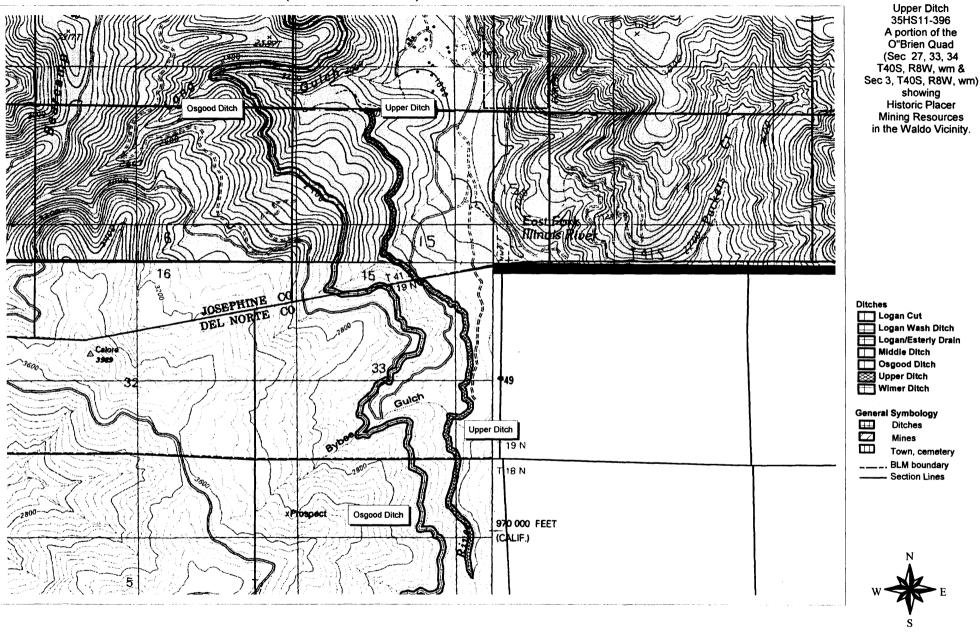
Upper Ditch (Northern Portion)

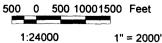


Upper Ditch (Middle Portion)



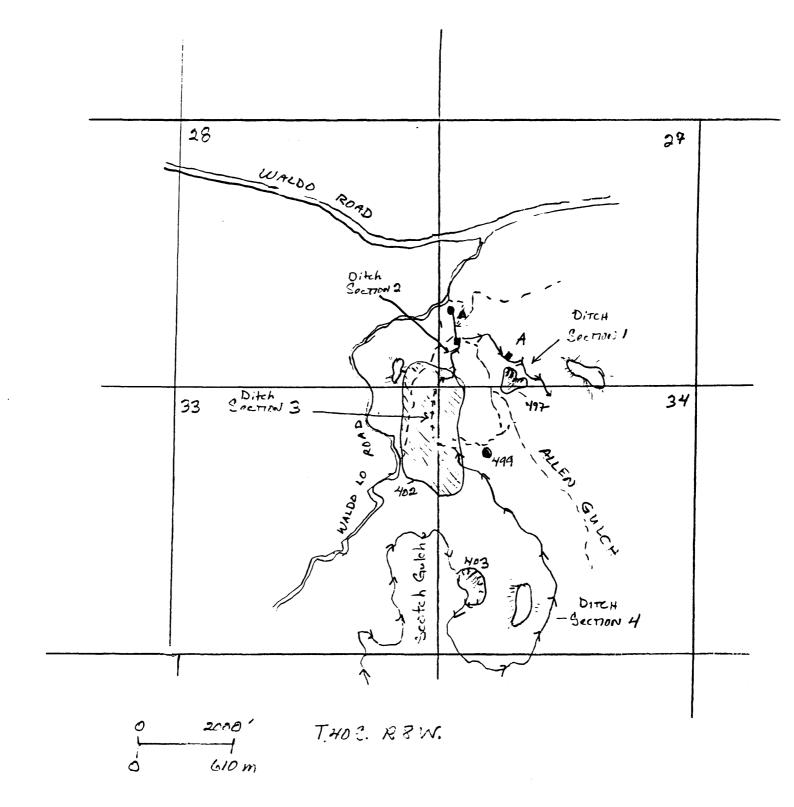
Upper Ditch (Southern Portion)

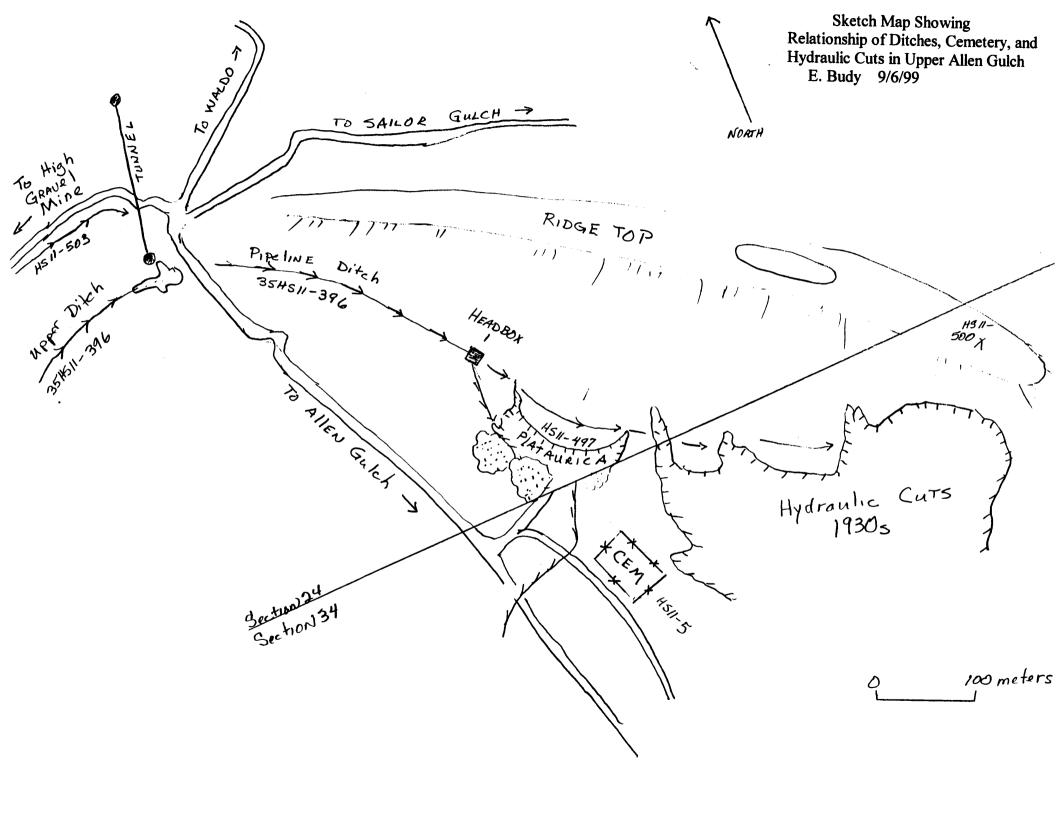


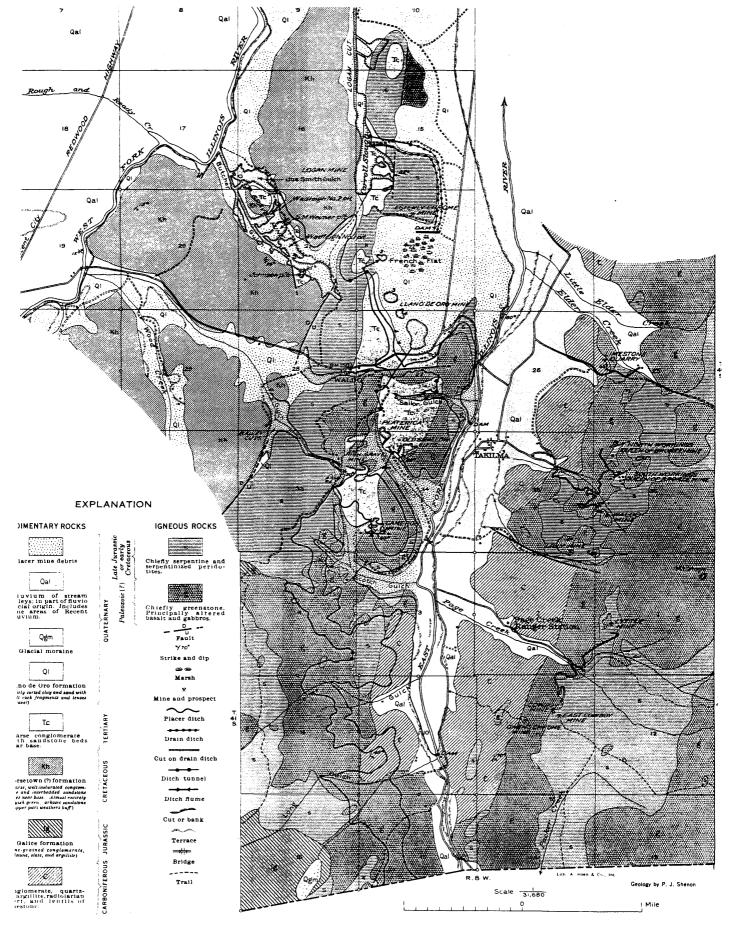


Map created August 2000 by Ralph Delamarter Features based on site investigations by W Tonsfeldt, E Budy and others Base images: digital raster graphs (DRG) and digital orthoquads (DOQ)(1995) of O'Brien, Takilma and Broken Rib quads (scale 1:24000).

Sketch MAA LOGAN Esterly Upper Ditch 35HS11-396 9/6/99 E. Budy







GEOLOGIC MAP OF THE TAKILMA-WALDO DISTRICT, JOSEPHINE COUNTY, OREGON