

Photo credit: AASLH

Photo No. 1 Courtesy: The Graniteville Company

View: Aerial view of Graniteville circa 1970 with Graniteville Historic District delineated in red.



Photo No. 2 By: George R. Adams, AASLH Negative at: Historic Sites Survey Date: April, 1977

View: From west, showing gate of Graniteville Canal near Bridge Creek Pond.



Photo No. 3 By: George R. Adams, AASLH Negative at: Historic Sites Survey Date: April, 1977

View: From north, showing Graniteville Canal



Photo No. 4 By: Ralph J. Christian, AASLH Negative at: Historic Sites Survey Date: November, 1976

View: From east, showing front (east) facade of original Graniteville Mill.



Photo No. 5 By: Ralph J. Christian, AASLH Negative at: Historic Sites Survey Date: November 1976

View: From northeast, showing front facade of original Graniteville Mill.



Photo No. 6 By: Ralph J. Christian, AASLH Negative at: Historic Sites Survey Date: November 1976

View: From west, showing portion of rear (west) facade of original Graniteville Mill.






Photo No. 8 By: Ralph J. Christian, AASLH Negative at: Historic Sites Survey Date: November 1976

View: From northwest, showing typical Early Gothic Revival Worker's House on Gregg Street and St. John's Methodist Church and its manse.





Photo No. 9 By: George R. Adams, AASLH Negative at: Historic Sites Survey Date: April, 1977

View: From southwest, showing typical Early Gothic Revival Workers' Houses on Gregg Street.



Photo credit: AASLH

- Photo No. 10 By: George R. Adams, AASLH Negative at: Historic Sites Survey Date: April, 1977
- View: From southwest, showing front (west) facade of Graniteville Academy.



Change Institution Alather



