

> UNITED STATES DEPARTMENT OF THE INTERIOR NATIONAL PARK SERVICE

NATIONAL REGISTER OF HISTORIC PLACES PROPERTY PHOTOGRAPH FORM

FOR NPS USE ON	LY			
RECEIVED AI	PR 22	1976	· .	
		Internetie		
DATE ENTERED	MAY	117	1976	1

SEE INSTRUCTIONS IN HOW TO COMPLETE NATIONAL REGISTER FORMS TYPE ALL ENTRIES ENCLOSE WITH PHOTOGRAPH

	1	N	A	M	E
--	---	---	---	---	---

HISTORIC Port Townsend Historic District

AND/OR COMMON


2 LOCATION		1000	
CITY. TOWN Port Townsend	VICINITY OF	COUNTY Jefferso	on STATEWashington
3 PHOTO REFERENCE			
PHOTO CREDIT Jake Thomas		DATE OF PHOTO	1975
NEGATIVE FILED AT Washington S	itate Parks & Recreat	ion Commission	

4 IDENTIFICATION	
DESCRIBE VIEW, DIRECTION, ETC. IF DISTRICT, GIVE BUILDING NAME & STREET	PHOTO NO.
Adams Street - view to the west from intersection of Adams and Lawrence Streets	11 of 19



> UNITED STATES DEPARTMENT OF THE INTERIOR NATIONAL PARK SERVICE

NATIONAL REGISTER OF HISTORIC PLACES PROPERTY PHOTOGRAPH FORM

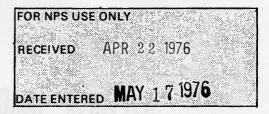


1 NAME		
HISTORIC Port Townsend Historic District		
AND/OR COMMON		
2 LOCATION		
CITY. TOWN Port TownsendVICINITY OF	COUNTY Jefferson	^{STATE} Washington
3 PHOTO REFERENCE		
PHOTO CREDIT Jake Thomas	DATE OF PHOTO 19	975
NEGATIVE FILED AT Washington State Parks & Recreat	ion Commission	
4 IDENTIFICATION		
DESCRIBE VIEW, DIRECTION, ETC. IF DISTRICT, GIVE BUILDING NAME & STREET		PHOTO NO.
Lawrence Street business district - view to the w Lawrence Street near its intersection with Tyler		19 of 19



> UNITED STATES DEPARTMENT OF THE INTERIOR NATIONAL PARK SERVICE

NATIONAL REGISTER OF HISTORIC PLACES PROPERTY PHOTOGRAPH FORM

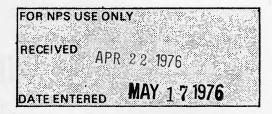


1	NAME HISTORIC Port Townsend Historic District		
	AND/OR COMMON		
2	CITY. TOWN Port Townsend VICINITY OF	COUNTY Jefferson	^{STATE} Washington
3	PHOTO REFERENCE PHOTO CREDIT Jake Thomas NEGATIVE FILED AT Washington State Parks & Recreat	DATE OF PHOTO 197 ion Commission	5
4 519	IDENTIFICATION DESCRIBE VIEW, DIRECTION, ETC. IF DISTRICT. GIVE BUILDING NAME & STREET - 1541 Washington Street - view to the east	(JA)	рното NO. 10 of 19



> UNITED STATES DEPARTMENT OF THE INTERIOR NATIONAL PARK SERVICE

NATIONAL REGISTER OF HISTORIC PLACES PROPERTY PHOTOGRAPH FORM



SEE INSTRUCTIONS IN HOW TO COMPLETE NATIONAL REGISTER FORMS TYPE ALL ENTRIES ENCLOSE WITH PHOTOGRAPH

1 NAME

HISTORIC Port Townsend Historic District

AND/OR COMMON

2 LOCAT	ION			
CITY, TOWN	Port Townsend	VICINITY OF	COUNTY Jefferson	STATE Washington
3 РНОТО	REFERENCE			
PHOTO CREDIT	Jake Thomas		DATE OF PHOTO 1975	
NEGATIVE FILE	DAT Washington St	ato Parks & Recreati	on Commission	

1	IDENTIFI	CATION
	IDENTILI	GATION

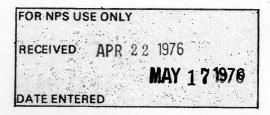
DESCRIBE VIEW, DIRECTION, ETC. IF DISTRICT, GIVE BUILDING NAME & STREET Federal Building (left), James House (right) - view to the west from Washington near its intersection with Polk Street. PHOTO NO. 12 of 19





> UNITED STATES DEPARTMENT OF THE INTERIOR NATIONAL PARK SERVICE

NATIONAL REGISTER OF HISTORIC PLACES PROPERTY PHOTOGRAPH FORM



SEE INSTRUCTIONS IN HOW TO COMPLETE NATIONAL REGISTER FORMS TYPE ALL ENTRIES ENCLOSE WITH PHOTOGRAPH

1	NAME
	HISTORIC

Port Townsend Historic District

AND/OR COMMON

2 LOCA	TION				
CITY, TOWN	Port Townsend	VICINITY OF	COUNTY Jeffer	rson	STATE Washington
3 PHOT	OREFERENCE				
PHOTO CRED	Jake Thomas		DATE OF PHOTO	197	5
NEGATIVE FIL	LED AT Washington St	ate Parks & Recreatior	Commission		

IDENTIFICATION

Describe view. Direction. etc. if District. Give Building NAME & STREETPHOTO NO.641 - 725 Water Street - view to the east2 of 19



> UNITED STATES DEPARTMENT OF THE INTERIOR NATIONAL PARK SERVICE

NATIONAL REGISTER OF HISTORIC PLACES PROPERTY PHOTOGRAPH FORM

FOR NI	PS USE ON	VLY		
RECEIN	VED AP	R 2 2 19	76	• • •
		M AY 1	7 1976	
DATE E	NTERED	MAY 1	7 1	976

SEE INSTRUCTIONS IN HOW TO COMPLETE NATIONAL REGISTER FORMS TYPE ALL ENTRIES ENCLOSE WITH PHOTOGRAPH

1 NAME

HISTORIC Port Townsend Historic District


AND/OR COMMON

1. ba	DCATIO		VICINITY OF	COUNTY Jeffers	on ^{STATE} Washington
3 PH	IOTO R	EFERENCE			
РНО	TO CREDIT	Jake Thomas		DATE OF PHOTO	1975
NEG	ATIVE FILED AT	Washington State Pa	rks & Recreation C	ommission	
4 ID	ENTIFI	CATION			
DESC	CRIBE VIEW, DIF	ECTION, ETC. IF DISTRICT, GIVE BUI	DING NAME & STREET		ΡΗΟΤΟ ΝΟ.
		eet - view to the nor Polk Streets	theast from the in	tersection of	1 of 19



> UNITED STATES DEPARTMENT OF THE INTERIOR NATIONAL PARK SERVICE

NATIONAL REGISTER OF HISTORIC PLACES PROPERTY PHOTOGRAPH FORM




TANK TANKT					•••••••••••••••••••••••••••••••••••••••
1 NAME					
HISTORIC	Port Townsend H	istoric District			
AND/OR COMMO	N	01			
2 LOCATI	ON				
CITY, TOWN	Port Townsend	VICINITY OF	COUNTY	Jefferson	_{STATE} Washington
3 PHOTO	REFERENCE				
PHOTO CREDIT	Jake Thomas		DATE OF		975
NEGATIVE FILED		ate Parks & Recreatior	n Commissio	m	
4 IDENTIF	ICATION				
DESCRIBE VIEW.	DIRECTION, ETC. IF DISTRIC	T. GIVE BUILDING NAME & STREET			ΡΗΟΤΟ ΝΟ.
Water Stree and Taylor		west from the interse	ection of W	later 3	3 of 19





> UNITED STATES DEPARTMENT OF THE INTERIOR NATIONAL PARK SERVICE

NATIONAL REGISTER OF HISTORIC PLACES PROPERTY PHOTOGRAPH FORM



SEE INSTRUCTIONS IN HOW TO COMPLETE NATIONAL REGISTER FORMS TYPE ALL ENTRIES ENCLOSE WITH PHOTOGRAPH

1 I	NAME
------------	------

HISTORIC

Port Townsend Historic District

AND/OR COMMON

2 LOCATION				· · · ·
CITY. TOWN Port Townsend	COUNTY	Jeffers	on	state Washington
3 PHOTO REFERENCE				
PHOTO CREDIT Jake Thomas	DATE OF	рното	1975	
NEGATIVE FILED AT Washington State Parks & Recreation	Commission		•	
4 IDENTIFICATION				
DESCRIBE VIEW, DIRECTION, ETC. IF DISTRICT, GIVE BUILDING NAME & STREET			Pł	IOTO NO.
Bartlett Building, 825-831 Water Street			6	of 19



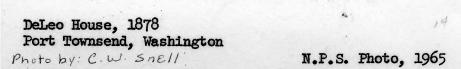


NPS Photo, 1965

Port Townsend, Washington

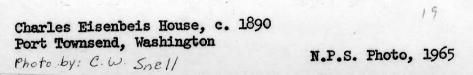
Customs House and Post Office 1889-1893















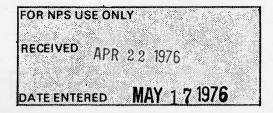






> UNITED STATES DEPARTMENT OF THE INTERIOR NATIONAL PARK SERVICE

NATIONAL REGISTER OF HISTORIC PLACES PROPERTY PHOTOGRAPH FORM




1 NAME		
HISTORIC Port Townsend Historic District		
AND/OR COMMON		
2 LOCATION		
CITY. TOWN Port TownsendVICINITY OF	COUNTY Jefferso	n _{state} Washington
3 PHOTO REFERENCE	1. S	
PHOTO CREDIT Jake Thomas	DATE OF PHOTO	1975
NEGATIVE FILED AT Washington State Parks & Recreation	Commission	
4 IDENTIFICATION		
DESCRIBE VIEW, DIRECTION, ETC. IF DISTRICT, GIVE BUILDING NAME & STREET		ΡΗΟΤΟ ΝΟ.
Fowler House (1858), corner of Jefferson and Polk St	reets	13 of 19





> UNITED STATES DEPARTMENT OF THE INTERIOR NATIONAL PARK SERVICE

NATIONAL REGISTER OF HISTORIC PLACES PROPERTY PHOTOGRAPH FORM



SEE INSTRUCTIONS IN HOW TO COMPLETE NATIONAL REGISTER FORMS TYPE ALL ENTRIES ENCLOSE WITH PHOTOGRAPH

1	NAME
. ⊥°	T AL TIATE

HISTORIC Port Townsend Historic District

AND/OR COMMON

2 LOCAT	ION			
CITY, TOWN	Port Townsend	VICINITY OF	COUNTY Jefferson	^{STATE} Washington
3 РНОТС	REFERENCE			
PHOTO CREDIT	Jake Thomas		DATE OF PHOTO 197	75

NEGATIVE FILED AT Washington State Parks & Recreation Commission

1 Mar 1	
2. 19	IDT
	IDF
Sec. 21	TTTT T
14. 1.	

IDENTIFICATION

DESCRIBE VIEW, DIRECTION, ETC. IF DISTRICT, GIVE BUILDING NAME & STREET Hastings Building, 855 Water Street. рното NO. 5 of 19



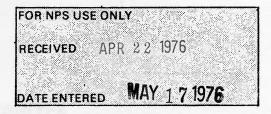




Form No. 10-301a (P.ev. 10-7.)

> UNITED STATES DEPARTMENT OF THE INTERIOR NATIONAL PARK SERVICE

NATIONAL REGISTER OF HISTORIC PLACES PROPERTY PHOTOGRAPH FORM



SEE INSTRUCTIONS IN HOW TO COMPLETE NATIONAL REGISTER FORMS TYPE ALL ENTRIES ENCLOSE WITH PHOTOGRAPH

1	NAME	
	HISTORIC Port Townsend Historic District	
	AND/OR COMMON	
2	LOCATION	
	CITY, TOWN Port Townsend	COUNTY Jefferson STATE Washington
3	PHOTO REFERENCE	
	PHOTO CREDIT Jake Thomas	рате ог рното 1975
	NEGATIVE FILED AT Washington State Parks & Recreat	ion Commission
1	IDENTIFICATION	
	DESCRIBE VIEW. DIRECTION, ETC. IF DISTRICT, GIVE BUILDING NAME & STREE	т РНОТО NO.
	N. D. Hill Building, 641 Water Street	8 of 19





Form No. 10-301a (Pev. 10-7 +)

> UNITED STATES DEPARTMENT OF THE INTERIOR NATIONAL PARK SERVICE

NATIONAL REGISTER OF HISTORIC PLACES PROPERTY PHOTOGRAPH FORM

FOR NPS USE O	NLY		
RECEIVED	APR	2 2 1976	5
RECEIVED			
DATE ENTERED	MAY	1 7 197	6

SEE INSTRUCTIONS IN HOW TO COMPLETE NATIONAL REGISTER FORMS TYPE ALL ENTRIES ENCLOSE WITH PHOTOGRAPH

1	N	AN	ΛE

HISTORIC Port Townsend Historic District

AND/OR COMMON

2	LOCAT		Townsend	VICINITY OF	^{COUNTY} Jefferso	n	STATE	Washington
3	РНОТО СПЕ	-	FERENCE		DATE OF PHOTO	1975		
	NEGATIVE FIL	CD AT		State Parks & Recreation	Commission	1370		
4	IDENT	IFIC	ATION					

DESCRIBE VIEW, DIRECTION, ETC. IF DISTRICT, GIVE BUILDING NAME & STREETPHOTO NO.Jefferson County Courthouse - view to the west from the corner of18 of 19Jefferson and Cass Streets.18 of 19








Form No. 10-301a (Pev. 10-7 +)

> UNITED STATES DEPARTMENT OF THE INTERIOR NATIONAL PARK SERVICE

NATIONAL REGISTER OF HISTORIC PLACES PROPERTY PHOTOGRAPH FORM



SEE INSTRUCTIONS IN HOW TO COMPLETE NATIONAL REGISTER FORMS TYPE ALL ENTRIES ENCLOSE WITH PHOTOGRAPH

1	NAME				
	HISTORIC	Port Townsend	Historic District		
	AND/OR COM	MON		The second	
2	LOCAT	TION			
	CITY, TOWN	Port Townsend	VICINITY OF	COUNTY Jefferso	on STATE Washington
3	РНОТС	DREFERENCE			
	PHOTO CREDIT	Jake Thomas		DATE OF PHOTO	1975
	NEGATIVE FILE	EDAT Washington Sta	te Parks & Recreatior	Commission	
4	IDENTI	FICATION		· · ·	
	DESCRIBE VIEW	W. DIRECTION, ETC. IF DISTRICT.	GIVE BUILDING NAME & STREET		PHOTO NO.
	Mount Ba	aker Block, 910-914	Water Street		4 of 19







Form No. 10-301a (Pev. 10-7+)

> UNITED STATES DEPARTMENT OF THE INTERIOR NATIONAL PARK SERVICE

NATIONAL REGISTER OF HISTORIC PLACES PROPERTY PHOTOGRAPH FORM

FOR NPS USE	NLY
RECEIVED A	R 2 2 1976
DATE ENTERED	MAY 1 7 1976

SEE INSTRUCTIONS IN HOW TO COMPLETE NATIONAL REGISTER FORMS TYPE ALL ENTRIES ENCLOSE WITH PHOTOGRAPH

1	NAME							
	HISTORIC	Port Townsend H	istoric District					
	AND/OR COMM	NON						
2	LOCAT	ION	******					
	CITY, TOWN	Port Townsend	VICINITY OF	COUNTY	Jeffer	rson	STATE	hington
3	РНОТО	REFERENCE						
	PHOTO CREDIT	Jake Thomas		DATE O	F PHOTO	1975		
	NEGATIVE FILE	Washington	State Parks & Recreation	Commis	sion			
	IDENTI	FICATION						
	DESCRIBE VIEW	V, DIRECTION, ETC. IF DISTR	ICT, GIVE BUILDING NAME & STREET			F	PHOTO NO.	
	A. I. Smit	h Residence, 538	Lincoln			1	5 of 19	



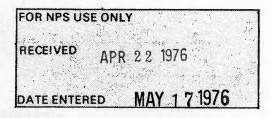




Form No. 10-301a (Pev. 10-7'+)

> UNITED STATES DEPARTMENT OF THE INTERIOR NATIONAL PARK SERVICE

NATIONAL REGISTER OF HISTORIC PLACES PROPERTY PHOTOGRAPH FORM



SEE INSTRUCTIONS IN HOW TO COMPLETE NATIONAL REGISTER FORMS TYPE ALL ENTRIES ENCLOSE WITH PHOTOGRAPH

1 NAME

HISTORIC Port Townsend Historic District

AND/OR COMMON

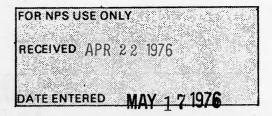
2 LOCATION		
CITY TOWN Port TownsendVICH	NITY OF COUNTY Jefferson STATE Was	hington
3 PHOTO REFERENCE		
PHOTO CREDIT Jake Thomas	DATE OF PHOTO 1975	
NEGATIVE FILED AT Washington State Parks	s & Recreation Commission	
4 IDENTIFICATION	1	
DESCRIBE VIEW, DIRECTION, ETC. IF DISTRICT, GIVE BUILDIN	IG NAME & STREET PHOTO NO.	
712 Clay Street	16 of 19	



Form No. 10-301a (Pev. 10-7.)

UNITED STATES DEPARTMENT OF THE INTERIOR NATIONAL PARK SERVICE

NATIONAL REGISTER OF HISTORIC PLACES PROPERTY PHOTOGRAPH FORM



9 of 19

SEE INSTRUCTIONS IN HOW TO COMPLETE NATIONAL REGISTER FORMS TYPE ALL ENTRIES ENCLOSE WITH PHOTOGRAPH

1	NAME								
	HISTORIC	Port	Townsend His	toric District					
•	AND/OR COM	MON							
2	LOCAT	FION	I						
	CITY, TOWN	Port	Townsend	VICINITY OF		COUNTY J	efferson	STATE	Washington
3	PHOTO	ORE	FERENCE						
	PHOTO CRED	т	Jake Thomas			DATE OF P	чото 1	975	
	NEGATIVE FIL	LED AT	Washington	State Parks & Re	creation (Commissi	on	-	
4	IDENT	IFIC	ATION						
	DESCRIBE VIE	EW, DIRE	CTION, ETC. IF DISTRI	CT, GIVE BUILDING NAME &	STREET			PHOTO NO).


James Hastings Block, intersection of Water and Tyler Streets



Form No. 10-301a (Pev. 10-7 +)

> UNITED STATES DEPARTMENT OF THE INTERIOR NATIONAL PARK SERVICE

NATIONAL REGISTER OF HISTORIC PLACES PROPERTY PHOTOGRAPH FORM



SEE INSTRUCTIONS IN HOW TO COMPLETE NATIONAL REGISTER FORMS TYPE ALL ENTRIES ENCLOSE WITH PHOTOGRAPH _____

1	NAME	•	T UI MIL ANALLEN	M. M. Salar	
	HISTORIC	Port Townsend H	listoric District		
	AND/OR COMM	ON	and the second		
2	LOCAT	ON			
	CITY, TOWN	ort Townsend	VICINITY OF	COUNTY Jefferson	state Washington
3	рното	REFERENCE			
	PHOTO CREDIT	Jake Thomas		DATE OF PHOTO	1975
	NEGATIVE FILED	Washington	State Parks & Recreation	Commission	
4	IDENTI	FICATION			
	DESCRIBE VIEW	DIRECTION, ETC. IF DISTR	ICT. GIVE BUILDING NAME & STREET		PHOTO NO.

237 Taylor Street, 919-923 Washington Street right of center 7 of 19 view to the south.