


> UNITED STATES DEPARTMENT OF THE INTERIOR NATIONAL PARK SERVICE

## NATIONAL REGISTER OF HISTORIC PLACES PROPERTY PHOTOGRAPH FORM



#### SEE INSTRUCTIONS IN HOW TO COMPLETE NATIONAL REGISTER FORMS TYPE ALL ENTRIES -- IENCLOSE WITH PHOTOGRAPH

1	NAME			1.15				
	HISTORIC	Henry	Gates D	awes House				
	AND/OR COMMON	Dawes	Mansion					
2	LOCATIO	N				,		
	city, town Evanston			VICINITY OF		COUNTY COOK	STATE Illinois	
3	PHOTO RI	FERE	NCE	WISSERED E	MARKS.			
	PHOTO CREDIT	George	R. Ada	ms, AASLH		DATE OF PHOTO	September 1975	
	NEGATIVE FILED AT	Histor	ic Site	s Survey, N	IPS			
4	IDENTIFIC	CATIO	N					
	DESCRIBE VIEW, DIR	ECTION, ETC.	IF DISTRICT, GI	VE BUILDING NAME &	STREET		ΡΗΟΤΟ ΝΟ.	


Front (south) facade and east side.

1



> UNITED STATES DEPARTMENT OF THE INTERIOR NATIONAL PARK SERVICE

### NATIONAL REGISTER OF HISTORIC PLACES PROPERTY PHOTOGRAPH FORM




#### SEE INSTRUCTIONS IN HOW TO COMPLETE NATIONAL REGISTER FORMS TYPE ALL ENTRIES -- IENCLOSE WITH PHOTOGRAPH

1	NAME							
	HISTORIC	Henry	Gates	Dawes House				
	AND/OR COMMON	Dawes	Mansid	on	these	Su.		
2	LOCATIO	N			20	SV.		
	city. town Evanston	4	c e l i	VICINITY OF		COUNTY COOK		STATE Illinois
3	PHOTO CREDIT PHOTO CREDIT NEGATIVE FILED AT	George	R. Ad	lams, AASLH ces Survey, N	PS	DATE C	огрното Se	ptember 1975
4	IDENTIFIC	CATIO	N					
	DESCRIBE VIEW, DIR	ECTION, ETC.	IF DISTRICT	, GIVE BUILDING NAME &	STREET			ΡΗΟΤΟ ΝΟ.
	West	side c of car	of mair riage	house and s house at lef	howing t.	front	facade	2
							IN	NT: 2983-75



> UNITED STATES DEPARTMENT OF THE INTERIOR NATIONAL PARK SERVICE

### NATIONAL REGISTER OF HISTORIC PLACES PROPERTY PHOTOGRAPH FORM




#### SEE INSTRUCTIONS IN HOW TO COMPLETE NATIONAL REGISTER FORMS TYPE ALL ENTRIES -- IENCLOSE WITH PHOTOGRAPH

1	NAME						
	HISTORIC	Henry Gates	Dawes House	9			
	AND/OR COMMON	Dawes Mansi	on				
2	LOCATIO	N					
	city, town Evanston		VICINITY OF		COUNTY COOK	STATE Illinoi	ls
3	PHOTO R	EFERENCE	STORAS.				
	PHOTO CREDIT	Unknown			DATE OF PHOTO	Early 20th	century
	NEGATIVE FILED AT	Evanston Hi	storical Soc	ciety			
4	IDENTIFI	CATION					
	DESCRIBE VIEW, DIF	ECTION, ETC. IF DISTRIC	I, GIVE BUILDING NAME	& STREET		ΡΗΟΤΟ ΝΟ.	
	West	side and fr	ont (south)	facade.		4	



UNITED STATES DEPARTMENT OF THE INTERIOR NATIONAL PARK SERVICE

# NATIONAL REGISTER OF HISTORIC PLACES PROPERTY PHOTOGRAPH FORM



### SEE INSTRUCTIONS IN HOW TO COMPLETE NATIONAL REGISTER FORMS TYPE ALL ENTRIES -- ENCLOSE WITH PHOTOGRAPH

AND/OR COMMON	Dawes 1	Mansion	and the			
LOCATIO	N					
CITY. TOWN Evanston		ion (	VICINITY OF		COUNTY COOK	STATE Illinois
PHOTO RI	EFEREN	ICE				
PHOTO CREDIT	George	R. Adam	s, AASLH		DATE OF PHOTO	September 1975
NEGATIVE FILED AT	Histor	ic Sites	Survey, NI	?S		

Detail of rear (north) facade.