


Form No. 10-301a (Rev. 10-74)

> UNITED STATES DEPARTMENT OF THE INTERIOR NATIONAL PARK SERVICE

NATIONAL REGISTER OF HISTORIC PLACES PROPERTY PHOTOGRAPH FORM



SEE INSTRUCTIONS IN HOW TO COMPLETE NATIONAL REGISTER FORMS TYPE ALL ENTRIES -- IENCLOSE WITH PHOTOGRAPH

1	NAME					
	HISTORIC	Palmer-Marsh	House			
	AND/OR COMMON	Palmer-Marsh	House			
2	LOCATIO	N				
	CITY, TOWN	Bath	VICINITY OF	Beaufort	COUNTY North Car	rolina
3	BUATA ABERIT	EFERENCE				
	PHOTO CREDIT Polly M. Rettig, Landmark Review Project DATE OF PHOTO February, 1975					
	NEGATIVE FILED AT	Historic Sites	Survey, NPS,	1100 L Stre	eet NW, Washington	, D.C.
4	IDENTIFI	CATION				
	DESCRIBE VIEW, DI	RECTION, ETC. IF DISTRI	CT, GIVE BUILDING NAME	& STREET		ΡΗΟΤΟ ΝΟ.

west end and south (front) elevation


1



Form No. 10-301a (Rev. 10-74)

> UNITED STATES DEPARTMENT OF THE INTERIOR NATIONAL PARK SERVICE

NATIONAL REGISTER OF HISTORIC PLACES PROPERTY PHOTOGRAPH FORM



SEE INSTRUCTIONS IN HOW TO COMPLETE NATIONAL REGISTER FORMS TYPE ALL ENTRIES --IENCLOSE WITH PHOTOGRAPH

1 NAME

HISTORIC

Palmer-Marsh House

AND/OR COMMON Palmer-Marsh House

2	LOCATION

	CITY, TOWN	Bath		VICINITY O	^F Beaufort	COUNTY	North	Carol finate	
3	рното	REFERI	ENCE						
	PHOTO CREDIT	Polly M.	Rettig,	Landmark Rev	iew Project	DATE OF P	ното	February, 1	1975

Historic Sites Survey, NPS, 1100 L Street NW, Washington, D.C.

IDENTIFICATION

DESCRIBE VIEW, DIRECTION, ETC. IF DISTRICT, GIVE BUILDING NAME & STREET

east end and north (rear) elevation

PHOTO NO.


2



Form No. 10-301a (Rev. 10-74)

UNITED STATES DEPARTMENT OF THE INTERIOR NATIONAL PARK SERVICE

NATIONAL REGISTER OF HISTORIC PLACES PROPERTY PHOTOGRAPH FORM



		SEE INSTRUC	TIONS IN HOW TO O TYPE ALL ENTRIES	COMPLETE NA	TIONAL REGIS	TER FORMS	
1	NAME						
	HISTORIC	Palmer-Mars	h House				
	AND/OR COMM	NON Palmer-Mars	h House				
2	LOCAT	ION					
	CITY, TOWN	Bath	VICINITY	of Beaufort	COUNTY North	STATE Carolina	
3		REFEREN					
	PHOTO CREDIT	Polly M. Ret	tig, Landmark Rev	view Project	DATE OF PHOTO	February, 1975	
	NEGATIVE FILE	DAT Historic	Sites Survey, NPS	5, 1100 L St	reet NW, Wash:	ington, D.C.	

IDENTIFICATION

DESCRIBE VIEW, DIRECTION, ETC. IF DISTRICT, GIVE BUILDING NAME & STREET

PHOTO NO. 3

rear yard from east showing reconstructed well house and smokehouse with former blacksmith shop beyond



	UNITED STATES DEPARTMENT OF THE INTERIOR NATIONAL PARK SERVICE	STATE North Carolina		
	NATIONAL REGISTER OF HISTORIC PLACES	COUNTY		
	PROPERTY PHOTOGRAPH FORM	Beaufort FOR NPS USE ON		
		ENTRY NUMBER	DATE	
S	(Type all entries - attach to or enclose with photograph)	70,2.32,0006	R/36/70	
z	1. NAME	1/01/11/0000	1/24	
0	COMMON: Palmer-Marsh House			
-	AND/OR HISTORIC:			
F	2. 2004 101			
U	STREET AND NUMBER:			
	Main Street			
R	CITY OR TOWN:			
_	Bath			
F	STATE: CODE COUNTY:		CODE	
S	North Carolina 37 Beauf 3. PHOTO REFERENCE	ort	013	
Z				
-	PHOTO CREDIT: Madlin Futrell			
ш	DATE OF PHOTO:March, 1964 NEGATIVE FILED AT:	(12)		
ш	State Department of Archives an			
S	4. IDENTIFICATION	S ISIDE	103/	
	The north side of the Palmer-Marsh Ho	ANOIT -		



Bath, North	n Carol	lina	1		
Palmer-Mars	sh Hous	se			
Condensing	units	in	relation	to	house





d	11	0	+
u	u	c	L

n	atti	ľ
**	ucca	-

Palmer-Marsh House	Pal	mer-	Marsh	House
--------------------	-----	------	-------	-------

τ	0	+
D	a	L

	1	
-	1	۱.
-	4	L

North Carolina



Bath, N	North (Carol	ina			
Palmer-						
interie	iss show	ving :	supply	grille	in	base-
hoard						/