


> UNITED STATES DEPARTMENT OF THE INTERIOR NATIONAL PARK SERVICE

NATIONAL REGISTER OF HISTORIC PLACES PROPERTY PHOTOGRAPH FORM



SEE INSTRUCTIONS IN HOW TO COMPLETE NATIONAL REGISTER FORMS TYPE ALL ENTRIES -- IENCLOSE WITH PHOTOGRAPH

1	NAME
	HISTORIC

Connecticut Agricultural Experiment Station


AND/OR COMMON Connecticut Agricultural Experiment Station

LOCATION			
CITY, TOWN	VICINITY OF	COUNTY	STATE
New Haven		New Haven	Connecticut
PHOTO REFERENCE			
PHOTO CREDIT Blanche Higgins So	chroer, NPS	DATE OF PHOTO	August 1974
NEGATIVE FILED AT Historic Sites S 1100 L Street, N	Survey, NPS I.W. Washington, D.(C.	
IDENTIFICATION			
DESCRIBE VIEW, DIRECTION, ETC. IF DISTRICT, GI	VE BUILDING NAME & STREET		PHOTO NO.
Johnson Laboratory			
South (entrance) facade and	east end		



> UNITED STATES DEPARTMENT OF THE INTERIOR NATIONAL PARK SERVICE

NATIONAL REGISTER OF HISTORIC PLACES PROPERTY PHOTOGRAPH FORM



SEE INSTRUCTIONS IN HOW TO COMPLETE NATIONAL REGISTER FORMS TYPE ALL ENTRIES -- ENCLOSE WITH PHOTOGRAPH

1 NAME

HISTORIC Connecticut Agricultural Experiment Station


AND/OR COMMONConnecticut Agricultural Experiment Station

2 LOCATION			
CITY, TOWN	VICINITY OF	COUNTY	STATE
New Haven		New Haven	Connecticut
3 PHOTO REFERENCE			
PHOTO CREDIT Blanche Higgins	Schroer, NPS	DATE OF PHOTO	August 1974
NEGATIVE FILED AT Historic Site 1100 L Street	s Survey, NPS , N.W., Washington, D	.C.	
4 IDENTIFICATION			· · · ·
DESCRIBE VIEW, DIRECTION, ETC. IF DISTRIC Osborne Library	CT, GIVE BUILDING NAME & STREET		ΡΗΟΤΟ ΝΟ.
South end and west side	(left)		



> UNITED STATES DEPARTMENT OF THE INTERIOR NATIONAL PARK SERVICE

NATIONAL REGISTER OF HISTORIC PLACES PROPERTY PHOTOGRAPH FORM



SEE INSTRUCTIONS IN HOW TO COMPLETE NATIONAL REGISTER FORMS TYPE ALL ENTRIES ENCLOSE WITH PHOTOGRAPH

1	NAME

HISTORIC

Connecticut Agricultural Experiment Station

AND/OR COMMON

Connecticut Agricultural Experiment Station

2 LOCATION			
CITY. TOWN New Haven	VICINITY OF	COUNTY New Haven	STATE Connecticut
3 PHOTO REFE	CRENCE		
PHOTO CREDIT Bland	che Higgins Schroer, NPS	DATE OF PHOTO Aug	ust 1974

NEGATIVE FILED AT Historic Sites Survey, NPS 1100 L Street NW., Washington, D.C.

IDENTIFICATION

DESCRIBE VIEW, DIRECTION, ETC. IF DISTRICT, GIVE BUILDING NAME & STREET


PHOTO NO.

Osborne Library North (entrance) facade and west side



> UNITED STATES DEPARTMENT OF THE INTERIOR NATIONAL PARK SERVICE

NATIONAL REGISTER OF HISTORIC PLACES PROPERTY PHOTOGRAPH FORM



SEE INSTRUCTIONS IN HOW TO COMPLETE NATIONAL REGISTER FORMS TYPE ALL ENTRIES -- IENCLOSE WITH PHOTOGRAPH

NAME

HISTORIC Connecticut Agricultural Experiment Station

AND/OR COMMON Connecticut Agricultural Experiment Station

CITY, TOWN	VICINITY OF	COUNTY	STATE
New Haven		New Haven	Connecticut
PHOTO REFERENCE			
PHOTO CREDIT National Park Ser:	ive	DATE OF PHOTO	1963
			(verified 1973)
NEGATIVE FILED AT Historic Sites	Survey, NPS		
1100 L Street,	N.W. Washington, 1	D.C.	
IDENTIFICATION			
DESCRIBE VIEW, DIRECTION, ETC. IF DISTRICT.	SIVE BUILDING NAME & STREET		PHOTO NO.