


> UNITED STATES DEPARTMENT OF THE INTERIOR NATIONAL PARK SERVICE

NATIONAL REGISTER OF HISTORIC PLACES PROPERTY PHOTOGRAPH FORM



SEE INSTRUCTIONS IN HOW TO COMPLETE NATIONAL REGISTER FORMS TYPE ALL ENTRIES ENCLOSE WITH PHOTOGRAPH


1 NAME			
HISTORIC Henry Barnard House AND/OR COMMON Henry Barnard House			
CITY, TOWNVICINITY OF Hart ford	COUNTY Hartford	state Connecticut	
3 PHOTO REFERENCE			
PHOTO CREDIT National Park Service	DATE OF PHOTO	1965	
NEGATIVE FILED AT Historic Sites Survey, NPS 1100 L Street NW., Washington, D.C.		and set	
4 IDENTIFICATION			
DESCRIBE VIEW, DIRECTION, ETC. IF DISTRICT, GIVE BUILDING NAME & STREET		PHOTO NO.	

Front (west) facade and south end



> UNITED STATES DEPARTMENT OF THE INTERIOR NATIONAL PARK SERVICE

NATIONAL REGISTER OF HISTORIC PLACES PROPERTY PHOTOGRAPH FORM



SEE INSTRUCTIONS IN HOW TO COMPLETE NATIONAL REGISTER FORMS TYPE ALL ENTRIES -- ENCLOSE WITH PHOTOGRAPH


AND/OR COMMON Henr	y Barnard House		
LOCATION			
CITY, TOWN Hartford	VICINITY OF	COUNTY Hartford	STATE Connecticut
PHOTO REFER	RENCE		August
PHOTO CREDIT Blanch	e Higgins Schroer, NPS	DATE OF PHOTO	1974
	oric Sites Survey, NPS		
1100	L Street, N.W. Washington,	D.C.	

Front (west) facade



> UNITED STATES DEPARTMENT OF THE INTERIOR NATIONAL PARK SERVICE

NATIONAL REGISTER OF HISTORIC PLACES PROPERTY PHOTOGRAPH FORM



SEE INSTRUCTIONS IN HOW TO COMPLETE NATIONAL REGISTER FORMS TYPE ALL ENTRIES ENCLOSE WITH PHOTOGRAPH

1 NAME			
HISTORIC	Henry Barnard House		
AND/OR COMMON	Henry Barnard House		
2 LOCATION	J		
CITY. TOWN Hartford	VICINITY OF	COUNTY Hartford	state Connecticut
3 PHOTORE	FERENCE		
PHOTO CREDIT B1	anche Higgins Schroer	DATE OF PHOTO	August 1974
NEGATIVE FILED AT	Historic Sites Survey, NPS 1100 L Street NW., Washington, D.C.		
ID DO TOTOLO			

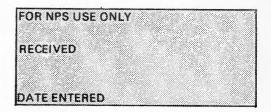
IDENTIFICATION

DESCRIBE VIEW, DIRECTION, ETC. IF DISTRICT, GIVE BUILDING NAME & STREET PHOTO NO. Taken from the east, from the rear of the property near Charter Oak Place, the roof of the original house can be seen in the background, then the two large additions, and an early carriage house and garden in the foreground.



> UNITED STATES DEPARTMENT OF THE INTERIOR NATIONAL PARK SERVICE

NATIONAL REGISTER OF HISTORIC PLACES PROPERTY PHOTOGRAPH FORM



SEE INSTRUCTIONS IN HOW TO COMPLETE NATIONAL REGISTER FORMS TYPE ALL ENTRIES -- ENCLOSE WITH PHOTOGRAPH



HISTORIC

Henry Barnard House

AND/OR COMMON

Henry Barnard House

2 LOCATION		
CITY, TOWNVICINITY OF Hartford	COUNTY Hartford	STATE Connecticut
3 PHOTO REFERENCE		
PHOTO CREDIT Blanche Higgins Schroer, NPS	DATE OF PHOTO A	ugust 1974
NEGATIVE ELLED AT Historic Sites Survey NDS		

FILED AT HISTORIC SITES Survey, NPS 1100 L Street, N.W. Washington, D.C.

IDENTIFICATION

DESCRIBE VIEW, DIRECTION, ETC. IF DISTRICT, GIVE BUILDING NAME & STREET

PHOTO NO.

Front (west) facade and south end