

Looking northeast from enclosure. Part of the rocks that Fetterman's men laid behind for protection and where Fetterman and Brown with 47 enlisted men were killed. Also shows the concrete base of the Fetterman Monument that is showing signs of deterioation. E.S.Luce, May 17, 1953



Rocks behind which Betterman's men laid and where they were killed. Looking north. Botted lines show where cracks are in the stone wall.



Looking southwest from Fetterman Monument No. 1. Irrigation ditch running from west to east and thence into syphon under U.S. Highway No. 87 and spur approach road. No. 2. Approximate Sheridan and Johnson County line.

E.S.Luce, May 17. 1953



Looking north from end of blacktop spur road.

No. 1. North fence post

No. 2. End of blacktop

No. 3. Bozeman trail to skyline. E.S.Luce, May 17, 1953



East embankment of U.S. Highway No. 87, showing erosion and slide area.

- 1. West corner of wire fence.
- 2. North end of west side wall, now about 12' from erosion line
- .3. South end of west side wall, now about 6' from erbsion line.

 Heighth of embankment about 45' from highway to base of monument.
 - E.S.Luce, May 17, 1953.



Looking south along spur approach road to U.S. Highway 1. East boundary fence (State owned) 2. Approximate end of blacktop.
3. " " location of irrigation syphon line h. Irrigation ditch from west to east, thence under highway and spur road

E.S.Luce, May 17, 1953



Spur road from monument wall to U.S.Highway No. 87, to thee south. The highway as shown and the spur road is on the original Bozeman Trail.

No. 1. End of blacktop. Foreground to No. 1 is a gumbo road.

No. 2. Slightly sunken place in road caused by irrigation syphon line.

No. 3. Irrigation line shown coming from the west, thence under U.S. Highway No. 87 and spur road.

and spur road.
No record of when this irrigation
line was built, but it was an active
irrigation line at the time the Fetterman Monument was erected in 1908.

E.S.Luce, May 17, 1953.



Looking north from U.S. Highway No. 87, about 100 feet from entrance of spur road E.S.Luce, May 17, 1953



- Looking northwest along U.S. Highway No. 87, showing erosion of east embankment.
- No. 1. Erosion line about 6 feet from south corner of wall
- No. 2. Erosion line about 12 feet from north or northwest corner of wall.
- No. 3. Water runoff from spur road.

E.S.Luce, May 17, 1953



Inscription placque on the Fetterman Battlefield Monument. Sheridan County, Wyo.



North corner of enclosure wall of the Fetterman Battlefield Monument, Sheridan County. Wyoming. E.S. Luce, May 17, 1953

#102. Cracks in wall



No. 1. North stone wall around the Fetterman Battlefield Monument No. 2. East stone wall.

No. 2. East stone wall.

No. 3. U.S. Highway going north.

No. 4 & 5 cracks in north wall.

E. S. Luce, May 17, 1953



View traveling southward on U.S. Highway No. 87. to the Feeterman Battlefield Monument. To the left and out of range of this view is a highway sign reading: "Caution Slide Area." E.S.Luce, May 17, 1953.




View looking northward. Showing the reverse side of spur road metal barrier, 1118 2" (111 feet 2 inches long. Aluminum painted steel with cedar deadmen. Fetterman Battlefield Monument, Wyoming, E. S. Luce. May 17. 1953.



View traveling south on U.S. Highway No. 87 about 12 miles north of the Fetterman Battlefield Monument.

1. Fetterman Battlefield Monument 2. Approximately where a north spur road could be started.

E. S. Luce, May 17, 1953



Form No. 10-301a (Rev. 10-74)

UNITED STATES DEPARTMENT OF THE INTERIOR NATIONAL PARK SERVICE

NATIONAL REGISTER OF HISTORIC PLACES PROPERTY PHOTOGRAPH FORM

FOR NPS USE ONLY

RECEIVED

DATE ENTERED

SEE INSTRUCTIONS IN HOW TO COMPLETE NATIONAL REGISTER FORMS

TYPE ALL ENTRIES -- ENCLOSE WITH PHOTOGRAPH

1 NAME

HISTORIC

Fort Phil Kearny and Related Sites

AND/OR COMMON

Fort Phil Kearny and Related Sites

2 LOCATION

CITY, TOWN

Story

X VICINITY OF

COUNTY

Johnson

STATE

Wyoming

3 PHOTO REFERENCE

PHOTO CREDIT

Stephen Lissandrello

DATE OF PHOTO August 1975

NEGATIVE FILED AT

Historic Sites Survey, NPS 1100 L Street NW., Washington, D.C.

4 IDENTIFICATION

DESCRIBE VIEW, DIRECTION, ETC. IF DISTRICT, GIVE BUILDING NAME & STREET

PHOTO NO.

Facing north to short rise from which Sioux and Cheyenne made their final charge, Wagon Box Fight.



Form No. 10-301a (Rev. 10-74)

> UNITED STATES DEPARTMENT OF THE INTERIOR NATIONAL PARK SERVICE

NATIONAL REGISTER OF HISTORIC PLACES PROPERTY PHOTOGRAPH FORM

FOR NPS USE ONLY RECEIVED DATE ENTERED

SEE INSTRUCTIONS IN HOW TO COMPLETE NATIONAL REGISTER FORMS TYPE ALL ENTRIES -- ENCLOSE WITH PHOTOGRAPH

NAME

HISTORIC

Fort Phil Kearny and Related Sites

AND/OR COMMON

Fort Phil Kearny and Related Sites

LOCATION

CITY, TOWN

X VICINITY OF

COUNTY

STATE Johnson Wyoming

Story

PHOTO REFERENCE

PHOTO CREDIT Stephen Lissandrello DATE OF PHOTO August 1975

NEGATIVE FILED AT Historic Sites Survey, NPS

1100 L Street, NW., Washington, D.C. 20240

IDENTIFICATION

DESCRIBE VIEW, DIRECTION, ETC. IF DISTRICT, GIVE BUILDING NAME & STREET PHOTO NO. Facing east to site of Ft. Phil Kearny. Chain link fence in center of picture enclosed old flagpole foundation. U.S. Route 87 to right rear.



Form No. 10-301a (Rev. 10-74)

UNITED STATES DEPARTMENT OF THE INTERIOR NATIONAL PARK SERVICE

NATIONAL REGISTER OF HISTORIC PLACES PROPERTY PHOTOGRAPH FORM

FOR NPS USE ONLY
RECEIVED

DATE ENTERED

SEE INSTRUCTIONS IN HOW TO COMPLETE NATIONAL REGISTER FORMS

TYPE ALL ENTRIES -- ENCLOSE WITH PHOTOGRAPH

1 NAME

HISTORIC

Ft. Phil Kearny and Related Sites

AND/OR COMMON

Ft. Phil Kearny and Related Sites

2 LOCATION

CITY, TOWN

Story

X_VICINITY OF

COUNTY

STATE Wyoming

3 PHOTO REFERENCE

PHOTO CREDIT Stephen Lissandrello

DATE OF PHOTO August 1975

NEGATIVE FILED AT Historic Sites Survey, NPS
1100 L Street, NW., Washington, D.C.

4 IDENTIFICATION

DESCRIBE VIEW. DIRECTION, ETC. IF DISTRICT. GIVE BUILDING NAME & STREET

PHOTO NO.

Facing southeast to 1930's cabin, Fort Phil Kearny site. Pilot Knob in distance.



> UNITED STATES DEPARTMENT OF THE INTERIOR NATIONAL PARK SERVICE

NATIONAL REGISTER OF HISTORIC PLACES PROPERTY PHOTOGRAPH FORM

FOR NPS USE ONLY RECEIVED DATE ENTERED

SEE INSTRUCTIONS IN HOW TO COMPLETE NATIONAL REGISTER FORMS TYPE ALL ENTRIES -- ENCLOSE WITH PHOTOGRAPH

NAME

HISTORIC Fort Phil Kearny and Related Sites

AND/OR COMMON

Fort Phil Kearny and Related Sites

LOCATION

CITY, TOWN

X___VICINITY OF

COUNTY Johnson

STATE Wyoming

PHOTO REFERENCE

Story

PHOTO CREDIT

Stephen Lissandrello

August 1975 DATE OF PHOTO

NEGATIVE FILED AT Historic Sites Survey, NPS

Washington, D.C. 20240

IDENTIFICATION

DESCRIBE VIEW, DIRECTION, ETC. IF DISTRICT, GIVE BUILDING NAME & STREET PHOTO NO. Facing north to Wagon Box Fight Monument, Moncreiffe Ridge to left rear.



UNITED STATES DEPARTMENT OF THE INTERIOR NATIONAL PARK SERVICE

NATIONAL REGISTER OF HISTORIC PLACES PROPERTY PHOTOGRAPH FORM

FOR NPS USE ONLY

RECEIVED

DATE ENTERED

SEE INSTRUCTIONS IN HOW TO COMPLETE NATIONAL REGISTER FORMS

TYPE ALL ENTRIES -- ENCLOSE WITH PHOTOGRAPH

1 NAME

HISTORIC

Fort Phil Kearny and Related Sites

AND/OR COMMON

Fort Phil Kearny and Related Sites

2 LOCATION

CITY, TOWN

X___VICINITY OF

COUNTY

STATE

Johnson

Wyoming

3 PHOTO REFERENCE

Story

PHOTO CREDIT

Stephen Lissandrello

DATE OF PHOTO

August 1975

NEGATIVE FILED AT

Historic Sites Survey, NPS

1100 L Street, NW., Washington, D.C. 20240

4 IDENTIFICATION

DESCRIBE VIEW, DIRECTION, ETC. IF DISTRICT, GIVE BUILDING NAME & STREET Facing north to Fetterman Monument on Massacre Hill

PHOTO NO.



UNITED STATES DEPARTMENT OF THE INTERIOR NATIONAL PARK SERVICE

NATIONAL REGISTER OF HISTORIC PLACES PROPERTY PHOTOGRAPH FORM

FOR NPS USE ONLY

RECEIVED

DATE ENTERED

SEE INSTRUCTIONS IN HOW TO COMPLETE NATIONAL REGISTER FORMS TYPE ALL ENTRIES -- ENCLOSE WITH PHOTOGRAPH

1 NAME

HISTORIC

Fort Phil Kearny and Related Sites

AND/OR COMMON

Fort Phil Kearny and Related Sites

2 LOCATION

CITY, TOWN

X_VICINITY OF

Johnson Johnson

STATE Wyoming

3 PHOTO REFERENCE

Story

PHOTO CREDIT Stephen Lissandrello

DATE OF PHOTO August 1975

NEGATIVE FILED AT Historic Sites Survey, NPS

1100 L Street, NW., Washington, D.C. 20240

IDENTIFICATION

DESCRIBE VIEW, DIRECTION, ETC. IF DISTRICT, GIVE BUILDING NAME & STREET

PHOTO NO.

Facing north along Massacre Hill along which Fetterman retreated. U.S. Route 87 below and to left.

INT: 2983-75



UNITED STATES DEPARTMENT OF THE INTERIOR NATIONAL PARK SERVICE

NATIONAL REGISTER OF HISTORIC PLACES PROPERTY PHOTOGRAPH FORM

FOR NPS USE ONLY
RECEIVED

DATE ENTERED

SEE INSTRUCTIONS IN HOW TO COMPLETE NATIONAL REGISTER FORMS

TYPE ALL ENTRIES -- ENCLOSE WITH PHOTOGRAPH

1 NAME

HISTORIC

Fort Phil Kearny and Related Sites

AND/OR COMMON

Fort Phil Kearny and Related Sites

2 LOCATION

CITY, TOWN

X VICINITY OF

COUNTY

Johnson

STATE Wyoming

3 PHOTO REFERENCE

Story

PHOTO CREDIT

National Park Service

DATE OF PHOTO C.

c. 1960

NEGATIVE FILED AT

unavailable


4 IDENTIFICATION

DESCRIBE VIEW, DIRECTION, ETC. IF DISTRICT, GIVE BUILDING NAME & STREET


PHOTO NO.

Facing north from Pilot Knob. Wagon Box Fight at left arrow, Ft. Phil Kearny at center arrow, Fetterman fight at right.

INT: 2983-75



A Boy Scout clubhouse and miniature stockade stand on the site of Fort Phil Kearny, Wyoming. National Park Service photograph.



Wagon Box Fight, August 2, 1867. From a sketch by Sergeant S. Gibson. Signal Corps reproduction, National Archives.



52. Scene of the Fetterman Massacre, near Fort Phil Kearny, Wyo. Fighting occurred along ridge to right of the monument (left center, next to highway), where last of Fetterman's men were killed. /Inset closeup of marker text. / National Park Service photograph.

No.53