


> UNITED STATES DEPARTMENT OF THE INTERIOR NATIONAL PARK SERVICE

# NATIONAL REGISTER OF HISTORIC PLACES PROPERTY PHOTOGRAPH FORM



## SEE INSTRUCTIONS IN HOW TO COMPLETE NATIONAL REGISTER FORMS TYPE ALL ENTRIES -- IENCLOSE WITH PHOTOGRAPH


1	NAME				<u> </u>	
-	HISTORIC	Tom Sun Ranch				
	AND/OR COMMON	Sun Ranch				
2	LOCATION					
	CITY, TOWN	Alcova	<u>X</u> VICINITY OF	сои <b>л</b> тү Natrona	STATE Wyoming	
3	PHOTO REP	FERENCE				
	PHOTO CREDIT	Stephen Lissa	ndrello	DATE OF PHOTO	Aug. 1975	
	NEGATIVE FILED AT		s Survey, Nationa on, D.C. 20240	1 Park Service, 110	0 L Street	
	IDENTIFIC	TION				

IDENTIFICATION

DESCRIBE VIEW, DIRECTION, ETC. IF DISTRICT, GIVE BUILDING NAME & STREET


PHOTO NO.

Facing northwest to ranch buildings, Tom Sun Ranch.



> UNITED STATES DEPARTMENT OF THE INTERIOR NATIONAL PARK SERVICE

# NATIONAL REGISTER OF HISTORIC PLACES PROPERTY PHOTOGRAPH FORM



## SEE INSTRUCTIONS IN HOW TO COMPLETE NATIONAL REGISTER FORMS TYPE ALL ENTRIES -- ENCLOSE WITH PHOTOGRAPH

1	NAME					
	HISTORIC	Tom Sun Ranch				
	AND/OR COMMON	Sun Ranch				
2	LOCATION					
	CITY, TOWN	Alcova	CINITY OF	county Natrona	STATE Wyoming	
3	PHOTO REF	ERENCE				
	PHOTO CREDIT	Stephen Lissandrello		DATE OF PHOTO Aug. 1975		
	NEGATIVE FILED AT	Historic Sites Surv NW., Washington, D.(		Service, 1100 L S	Street	

# **4** IDENTIFICATION

DESCRIBE VIEW, DIRECTION, ETC. IF DISTRICT, GIVE BUILDING NAME & STREET


PHOTO NO.

Facing north to Martin's Cove, Tom Sun Ranch.



### UNITED STATES DEPARTMENT OF THE INTERIOR NATIONAL PARK SERVICE

# NATIONAL REGISTER OF HISTORIC PLACES PROPERTY PHOTOGRAPH FORM



## SEE INSTRUCTIONS IN HOW TO COMPLETE NATIONAL REGISTER FORMS TYPE ALL ENTRIES -- ENCLOSE WITH PHOTOGRAPH

NAME			
HISTORIC	Tom Sun Ranch		
AND/OR COMMON	Sun Ranch		
LOCATION			
CITY, TOWN	_X_vicinity of Alcova	соимту Natrona	state Wyoming
PHOTO RE	FERENCE		
PHOTO CREDIT	Stephen Lissandrello	DATE OF PHOTO	Aug. 1975
NEGATIVE FILED AT	Historic Sites Survey, Nat: NW., Washington, D.C. 2024(		) L Street

DESCRIBE VIEW, DIRECTION, ETC. IF DISTRICT, GIVE BUILDING NAME & STREET

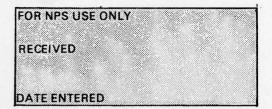
PHOTO NO.

Facing northwest to Sweetwater Range, Tom Sun Ranch.



> UNITED STATES DEPARTMENT OF THE INTERIOR NATIONAL PARK SERVICE

# NATIONAL REGISTER OF HISTORIC PLACES PROPERTY PHOTOGRAPH FORM



## SEE INSTRUCTIONS IN HOW TO COMPLETE NATIONAL REGISTER FORMS TYPE ALL ENTRIES -- ENCLOSE WITH PHOTOGRAPH

1	NAME				
	HISTORIC	Tom Sun Ranch			
	AND/OR COMMON	Sun Ranch			6.1.2
2	LOCATION				
	CITY, TOWN	Alcova		county Natrona	state Wyoming
3	PHOTO REF	ERENCE			
	PHOTO CREDIT	Stephen Lissan	drello	DATE OF PHOTO A	ug. 1975
	NEGATIVE FILED AT	Historic Sites NW., Washingto	Survey, National P n, D.C. 20240	ark Sērvice, 110	00 L Street
4	IDENTIFICA	TION			

DESCRIBE VIEW, DIRECTION, ETC. IF DISTRICT, GIVE BUILDING NAME & STREET

PHOTO NO.

Facing west to 1872 ranch house, Tom Sun Ranch.



> UNITED STATES DEPARTMENT OF THE INTERIOR NATIONAL PARK SERVICE

# NATIONAL REGISTER OF HISTORIC PLACES PROPERTY PHOTOGRAPH FORM



## SEE INSTRUCTIONS IN HOW TO COMPLETE NATIONAL REGISTER FORMS TYPE ALL ENTRIES -- ENCLOSE WITH PHOTOGRAPH

1 NAME					
HISTORIC	Tom Sun Ranch				
AND/OR COMMON	Sun Ranch				
2 LOCATION	N				
CITY, TOWN	Alcova	X_VICINITY OF	COUNTY Natrona	STATE Wyoming	
<b>3 PHOTO RE</b>	FERENCE				
PHOTO CREDIT	Stephen Lissandrello		DATE OF PHOTO	DATE OF PHOTO Aug. 1975	
NEGATIVE FILED AT	Historic Sites Survey, National Park Service, 1100 L Street NW., Washington, D.C. 20240				

Interior, 1872 ranch house, Tom Sun Ranch.


INT: 2983-75



#### View 1

### Panoramic view of the Tom Sun Ranch on the Oregon Trail near Devils Gate, Wyoming.


### NPS photo



Panoramic view of the Tom Sun Ranch on the Oregon Trail near Devils Gate, Wyoming. This ranch was established by Tom Sun in the 1870's and has been continually operated by the Sun Family. Camera pointing to the northwest-northeast.

#### NPS photo

#### View 2



#### View 3

### Panoramic view of the Tom Sun Ranch on the Oregon Trail near Devils Gate, Wyoming.

#### NPS photo



Ranch house at the Tom Sun Ranch at Devils Gate, Wyoming. The original portion of this structure, on the left, was built in 1872. Other additions have\_been\_made\_since\_that\_time\_ Camera pointing to the west.

### NPS photo