


Form No. 10-301a (Rev. 10-74)

> UNITED STATES DEPARTMENT OF THE INTERIOR NATIONAL PARK SERVICE

NATIONAL REGISTER OF HISTORIC PLACES PROPERTY PHOTOGRAPH FORM



INT: 2983-75

SEE INSTRUCTIONS IN HOW TO COMPLETE NATIONAL REGISTER FORMS TYPE ALL ENTRIES -- ENCLOSE WITH PHOTOGRAPH


| 1 | NAME | | | | | | | | |
|---|--|--|---------------------------|-------------------|-------|--|--|--|--|
| | HISTORIC | Stony Point Battlefield | | | | | | | |
| | AND/OR COMMON Stony Point Battlefield Reservation | | | | | | | | |
| 2 | LOCATION | | | | | | | | |
| | CITY, TOWN | VICINITY OF Stony Point | соилту Rockland | state New York | | | | | |
| 3 | PHOTO REFERENCE | | | | | | | | |
| | PHOTO CREDIT | R. E. Greenwood | ДАТЕ ОГ РНОТО 1975 | | | | | | |
| | NEGATIVE FILED AT | FILED AT Historic Sites Survey, National Park Service, 1100 NW., Washington, D.C. 20240 | | | | | | | |
| 4 | IDENTIFICA | TION | A. potes may | | 1.000 | | | | |
| | DESCRIBE VIEW, DIRECTIC | ON, ETC. IF DISTRICT, GIVE BUILDING NAME & STREE | т | ΡΗΟΤΟ ΝΟ | | | | | |
| | | all of the British e lighthouse indica | | | | | | | |



Form No. 10-301a (Rev. 10-74)

> UNITED STATES DEPARTMENT OF THE INTERIOR NATIONAL PARK SERVICE

NATIONAL REGISTER OF HISTORIC PLACES PROPERTY PHOTOGRAPH FORM



SEE INSTRUCTIONS IN HOW TO COMPLETE NATIONAL REGISTER FORMS TYPE ALL ENTRIES -- ENCLOSE WITH PHOTOGRAPH

1 NAME

HISTORIC

Stony Point Battlefield

AND/OR COMMON

Stony Point Battlefield Reservation

2 LOCATION

| CITY, TOWN | VICINITY OF Stony Point | соимту Rockland | state New York | |
|-------------------|--|--------------------|-------------------|--|
| 3 PHOTO R | | ROCKTANG | New TOPK | |
| 5 INOIORI | EFERENCE | | | |
| PHOTO CREDIT | R. E. Greenwood | DATE OF PHOTO | 1975 | |
| NEGATIVE FILED AT | Historic Sites Survey, National NW., Washington, D.C. 20240 | Park Service, 11 | 100 L Street | |
| | | | | |

IDENTIFICATION

DESCRIBE VIEW, DIRECTION, ETC. IF DISTRICT, GIVE BUILDING NAME & STREET

PHOTO NO.

View west over the interior of the British fort. The northwest corner of the fort is at right center.


INT: 2983-75



Form No. 10-301a (Rev. 10-74)

> UNITED STATES DEPARTMENT OF THE INTERIOR NATIONAL PARK SERVICE

NATIONAL REGISTER OF HISTORIC PLACES PROPERTY PHOTOGRAPH FORM



| SEE INSTRUCTIONS IN HOW TO COMPLETE NATIONAL REGISTER FORMS TYPE ALL ENTRIESIENCLOSE WITH PHOTOGRAPH | | | | | | | | |
|---|-------------------|--------------|---------------------------------------|--|-------------------|---------------|--|--|
| 1 | NAME | | | | | | | |
| | HISTORIC | Stony Point | Battlefield | | | | | |
| | AND/OR COMMON | Stony Point | Battlefield Reserva | tion | | | | |
| 2 | LOCATION | | | | | | | |
| | CITY, TOWN | Stony Point | VICINITY OF | социту Rockland | state New York | | | |
| 3 | 3 PHOTO REFERENCE | | | | | | | |
| | PHOTO CREDIT | Charles Shee | ld | DATE OF PHOTO 1960, verified 1975 R. E. Greenwood | | | | |
| | NEGATIVE FILED AT | | tes Survey, National gton, D.C. 20240 | Park Service, 1 | 100 L Street | Sector Sector | | |
| | IDENITIELCA | TION | | | | | | |

IDENTIFICATION

DESCRIBE VIEW, DIRECTION, ETC. IF DISTRICT, GIVE BUILDING NAME & STREET

PHOTO NO.

A western slope of Stony Point; the hilltop marker indicates the site of a British redoubt.

INT: 2983-75