


Form No. 10-301a (Rev. 10-74)

> UNITED STATES DEPARTMENT OF THE INTERIOR NATIONAL PARK SERVICE

NATIONAL REGISTER OF HISTORIC PLACES PROPERTY PHOTOGRAPH FORM



SEE INSTRUCTIONS IN HOW TO COMPLETE NATIONAL REGISTER FORMS TYPE ALL ENTRIES -- IENCLOSE WITH PHOTOGRAPH

1 NAME

HISTORIC Morris-Jumel Mansion

AND/OR COMMON

Morris-Jumel Mansion

2 LOCATION

	CITY, TOWN	New York	VICINITY OF	county New York	state New York	
3	РНОТО	REFERENCE				-
	PHOTO CREDIT	Charles W. Snell		DATE OF PHOTO	1967, verified 1975	

NEGATIVE FILED AT Historic Sites Survey, 1100 L. Street, Washington, D.C. 20240

IDENTIFICATION

DESCRIBE VIEW, DIRECTION, ETC. IF DISTRICT, GIVE BUILDING NAME & STREET South (Front) Elevation.


РНОТО NO. 3930



Form No. 10-301a (Rev. 10-74)

> UNITED STATES DEPARTMENT OF THE INTERIOR NATIONAL PARK SERVICE

NATIONAL REGISTER OF HISTORIC PLACES PROPERTY PHOTOGRAPH FORM



SEE INSTRUCTIONS IN HOW TO COMPLETE NATIONAL REGISTER FORMS TYPE ALL ENTRIES -- ENCLOSE WITH PHOTOGRAPH

1 NAME

HISTORIC Morris-Jumel Mansion

AND/OR COMMON

Morris-Jumel Mansion

2 LOCATION

city, town New York	VICINITY OF	county New York	state New York	
3 PHOTO REFERENCE				
PHOTO CREDIT Charles W. Snel	11	DATE OF PHOTO	1967, verified 1975	

NEGATIVE FILED AT Historic Sites Survey, 1100 L. Street, Washington, D.C.

IDENTIFICATION


DESCRIBE VIEW. DIRECTION, ETC. IF DISTRICT, GIVE BUILDING NAME & STREET South (Front) Elevation and East Side (note Shingles on East Side.)



Form No. 10-301a (Rev 10-74)

> UNITED STATES DEPARTMENT OF THE INTERIOR NATIONAL PARK SERVICE

NATIONAL REGISTER OF HISTORIC PLACES **PROPERTY PHOTOGRAPH FORM**



SEE INSTRUCTIONS IN HOW TO COMPLETE NATIONAL REGISTER FORMS TYPE ALL ENTRIES -- IENCLOSE WITH PHOTOGRAPH

1	NAME

Morris-Jumel Mansion HISTORIC

AND/OR COMMON

Morris-Jumel Mansion

2	LOCATION

CITY, TOWN

lew	York
10.00	TOTI

PHOTO REFERENCE

Charles W. Snell PHOTO CREDIT

1967, verified 1975 DATE OF PHOTO

STATE

New York

COUNTY

New York

NEGATIVE FILED AT Historic Sites Survey, 1100 L. Street, Washington, D.C. 20240

VICINITY OF

IDENTIFICATION

РНОТО NO. 3930 DESCRIBE VIEW. DIRECTION, ETC. IF DISTRICT, GIVE BUILDING NAME & STREET West elevation of rear wing (left) and northwest corner of main house (right).


INT: 2983-75



Form No. 10-301a (Rev. 10-74)

> UNITED STATES DEPARTMENT OF THE INTERIOR NATIONAL PARK SERVICE

NATIONAL REGISTER OF HISTORIC PLACES PROPERTY PHOTOGRAPH FORM



SEE INSTRUCTIONS IN HOW TO COMPLETE NATIONAL REGISTER FORMS TYPE ALL ENTRIES -- ENCLOSE WITH PHOTOGRAPH

1 NAME

HISTORIC Morris-Jumel Mansion

AND/OR COMMON

Morris-Jumel Mansion

-	TOCATION	
2	LOCATION	

city, town New York	VICINITY OF	COUNTY New York	state New York	
3 PHOTO REFERENCE				
PHOTO CREDIT R.E. Greenwood		DATE OF PHOTO 1	.975	

NEGATIVE FILED AT Historic Sites Survey, 1100 L. Street, Washington, D.C. 20240

IDENTIFICATION

DESCRIBE VIEW, DIRECTION, ETC. IF DISTRICT, GIVE BUILDING NAME & STREET East elevation of main house (left) and octagonal wing (right).

INT: 2983-75