

Aerial view SE of Fort Ticonderoga; Mount Independence visible in background. From <u>Guide Book to Fort Ticonderoga</u>. Photo 1 of 24



View NE from Mount Defiance. Fort Ticonderoga is on promontory to left, beyond Lake George outlet. N tip of Mount Independence is at extreme right. Photo 2 of 24.



View E from Mount Defiance showing northern half of Mount Independence. Photo 3 of 24



View of Ticonderoga promontory from northern tip of Mount Independence, approximately on alignment of 1776-77 bridge; roofs of fort are to right of flagpole. Photo 4 of 24



View NNW from marina on Mount Independence showing Mount Defiance (at left, with flag on summit) and outlet of Lake George (at right). Gable-roof building on shore is railroad station. See also Photo 6. Photo 5 of 24.



View NW from marina on Mount Independence showing Mount Defiance, railroad station, and E slope of South Mountain. See also Photo 5. Photo 6 of 24.

of DECONDERDIA and instructing MOLINT HOPE, a wide over abox Bits Magnery's of Saley regy, appendix of the Instrum, who do astroners one Bey for the transport of the With proposed Bastarian. Inst Bastary of Saw InFormations of as News.

R	El	FE.	RI	¢,	V.C	°£	8

TICONDEROGA	MOUNT
Che de Francé Francé Trime-dorné Endel Francé Transformé de la Robels Rodel France Sance Januard de la Robels Robel Barden and France Robel Barden Robel Barden	Part Part

SCOAR HULL

No Road mode for the Archiveren the S July and the offensions and the following english Photos down up for the Bertal Days and Bertay approximation of the Days and Bertay approximations and the Days and the Days and the Days Back Honsen Appart for the Definer the important Part

Sich uns.

rinpy Mannseript Map.

PLAN MULT ENDERNDENCE I. and alwang the Not Notes Distance of Trans take Difference of Trans take of the Distance of the the Consumments of the Distance of the theory Artifices from the Markows including theory in NICAR MULL where we would benchess ready to open on the				
FERÉNCES MOUNT INDEPENDENCE State der der Honder Magerins Honder Labertager Honder Angerins Honder Labertager Honder Angerins Honder Magerins Honder Honder Honder Magerins Honder Honder Honder Magerins Honder Honder Honder Magerins Honder Honder Honder Magerins Honder		ER firm Chanks.		14
ad around 1 Law Jonemand of rough Longs fulled more the two the 1 Lang Honorano the Streeps 4 Forenth West an around Streeps 4 a set at 5 construction of the set of the		0		*
MOENT HOPE even and do table T Russels bushings for backer transfer and T Russels bushings for backer transfer transfer T Russels bushings for backer transfer			Jon	
tenne ge lages, Taba Caster Brown Library, 1999		Gennar		
	Unior Hore		HATTING THE SOUTH BAY & WOOD CRO	EE N ²
e Barro de Terros Brither	Fickburgs			

Wintersmith map, 1777. Fort is at center, Mount Independence to right (connected by bridge). Mount Hope is at lower left, Mount Defiance at bottom center. Photo 7 of 24.



View SE of gatehouse at entrance to Fort Ticonderoga. Building is modern but built in the style of the fort. Photo 8 of 24.



View SE of log restaurant/gift shop near entrance to Fort Ticonderoga. Photo 9 of 24.



View SW of maintenance garage, in vicinity of log restaurant/gift shop. Photo 10 of 24.




Small log building and picnic area near visitors' entrance to fort. Photo 11 of 24.




View NW from below Mount Independence; point of land at center is S end of Independence. Mount Defiance is across lake (with flagpole on summit). Photo 12 of 24.



View S on Mount Independence showing typical grazing area. Photo 13 of 24.



View of marina and group of seasonal homes on Mount Independence, taken from summit of Mount Defiance. Farm buildings at center rear are outside landmark boundary. Photo 14 of 24.



View S from marina on Mount Independence into area of seasonal homes. Building at right is marina store. Photo 15 of 24.



View W from brink of cliff on W side of Mount Independence showing cabin on lakeshore. Photo 16 of 24.



View SW from Mount Independence access road showing first of two isolated houses. Point of woods at right is landward edge of Mount. Photo 17 of 24.



View NW taken from approximately same location as Photo 17, near Mount Independence access road. Building is second isolated house on landward side of Mount; road is farm drive; woods at rear are on Mount. Photo 18 of 24.



Main house in farm complex on E side of Mount Independence. Possibly of some age but altered, especially windows. Photo 19 of 24.



One of two subsidiary houses in farm complex, E side of Mount Independence. Photo 20 of 24.



Second subsidiary house in farm complex, E side of Mount Independence. Photo 21 of 24.



View E of observation building at summit of Mount Defiance. Photo 22 of 24.



View NE of reconstructed block house and palisade on Mount Hope. Earthwork beneath palisade is believed to have been built by Americans, 1776-77. Photo 23 of 24.



View S of village of Ticonderoga from Mount Hope. Mount Defiance is out of view to left. Earthworks shown in Photo 23 are visible in foreground. Photo 24 of 24.



186 4129 Fort Ticonderoga, 1755-57 North (front) elevation of South Bar

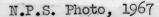
North (front) elevation of South Barracks (left) and East (front) elevation of West Barracks (center and right) Ticonderoga, N. Y.



184 4126 Fort Ticonderoga, 1755-57 North (end) elevation (left) and West (rear) side of West Barracks Ticonderoga. N. Y. N.P.S. Photo, 1967



Fort Ticonderoga, 1755-57 188 4131 Main (South) entrance to fort; South (rear) elevation of South Barracks above the walls Ticonderoga, N. Y.



10.0



190 4133 Fort Ticonderoga, 1755-57 Main (south) entrance to fort; Walls of two bastions to right and left; and roof of South Barracks visible above the walls Ticonderoga, New York



Fort Ticonderoga, 1755-57 192 4127 North (front) elevation of South Barracks; part of West Barracks visible at right. Ticonderoga, N. Y. N.P.S. Photo. 1967



181 4119 Fort Ticonderoga, 1755-57 North East (front) elevation of 5007h West Barracks Ticonderoga, N. Y.



Fort Ticonderoga, 1755-57 Southern approach to south (main) entrance of fort; walls of 2 bastions visible at left and center; roof of West Barracks rising above walls at left Ticonderoga. N. Y.

191 4134





4128

Fort Ticonderoga, 1755-57 View of South Barracks (Center) and West Barracks (right) from the north demilune Ticonderoga, N. Y.



182 4124 Fort Ticonderoga, 1755-57 West Demiline (left) north tower on East Barracks (center), and moofs of South and West Barracks (right) Ticonderoga, N. Y. N.P.S. Photo. 1967

** * * **



183 4125 Fort Ticonderoga, 1755-57 on East Barracks (Center). Bastion with roofs of South and West Barracks above (right) verified 1975 Ticonderoga, N. Y. N.P.S. Photo. 1967





Fort Ticonderoga, 1755-57 4134 191 Southern approach to south (main) entrance of fort; walls of 2 bastions visible at left and center; roof of West Barracks rising above walls at left Ticonderoga, N. Y. ESSEX COUNTY N.P.S. Photo, 1967

1.



187 4130 Fort Ticonderoga, 1755-57 West (front) elevation of East Barracks and North Tower (left) Ticonderoga, N. Y.

N.P.S. Photo, 1967

Verified 1975




Boundary Amendment: Fort Ticonderoga National Historic Landmark
Ticonderoga Vicinity, Essex County, N.Y.
1978 Richard K. Dean - photo
neg. @ Ft. Ticonderoga Association
Ticonderoga, N.Y.

Aerial View of Mount Defiance (center) and surroundings looking southwest.

Photo #1 ,


FEB 2 9 1980



Boundary Amendment: Fort Ticonderoga National Historic Landmark
Ticonderoga Vicinity, Essex County, N.Y.
1978 Richard K. Dean - ρhoTo
neg. @ Ft. Ticonderoga Association Ticonderoga, N.Y.

North Slope of Mt. Defiance, Lake Champlain at left-view looking south

Photo #2 FEB 2 9 1980



Boundary Amendment: Fort Ticonderoga National Historic Landmark
Ticonderoga vicinity, Essex County, N.Y.
1978 Richard K. Dean - Photo neg @ Ft. Ticonderoga Association Ticonderoga, N.Y.

View of Summit, Mt. Defiance, looking north

Photo #3

FEB 2 9 1980