


No. 10-301a

UNITED STATES DEPARTMENT OF THE INTERIOR NATIONAL PARK SERVICE

NATIONAL REGISTER OF HISTORIC PLACES PROPERTY PHOTOGRAPH FORM



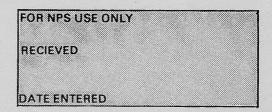
SEE INSTRUCTIONS IN HOW TO COMPLETE NATIONAL REGISTER FORMS TYPE ALL ENTRIES -- ENCLOSE WITH PHOTOGRAPH

1	NAME			
	HISTORIC			
	SANTA FE TRAIL RU	TS		
	AND/OR COMMON			
	Santa Fe Trail Ru	ts		
2	LOCATION			
	CITY, TOWN	VICINITY OF	STATE	COUNTY
_	Dodge City		Kansas	Fôrd
3	PHOTO REFERENC	E		
	PHOTO CREDIT		DATE OF PHOTO	
	Kansas Department of E NEGATIVE FILED AT	conomic Development	Unknown (veri	fied May 1975)
	Kansas Department of E	conomic Development. To	opeka. Kansas	
4	IDENTIFICATION			
	DESCRIBE VIEW, DIRECTION, ETC. IF DI	STRICT, GIVE BUILDING NAME & STREE	ET	PHOTO NO.
	Aerial photograph of Sa of the trail, irrigation	anta Fe Trail Remains, on ditch and highway	view looks west, wh	lows arches



UNITED STATES DEPARTMENT OF THE INTERIOR NATIONAL PARK SERVICE

NATIONAL REGISTER OF HISTORIC PLACES PROPERTY PHOTOGRAPH FORM



SEE INSTRUCTIONS IN HOW TO COMPLETE NATIONAL REGISTER FORMS TYPE ALL ENTRIES -- ENCLOSE WITH PHOTOGRAPH

1 NAME	1	•	· · ·
HISTORIC SANTA FE TRAIL RUTS	1		,
AND/OR COMMON Santa Fe Trail Ruts			
2 LOCATION			
CITY.TOWN Dodge City	VICINITY OF	state Kansas	COUNTY Ford
3 PHOTO REFERENCE			
РНОТО CREDIT Joseph Scott Mendinghall	,	DATE OF PHOTO June 1975	
NEGATIVE FILED AT Historic Sites Survey			
4 IDENTIFICATION			

DESCRIBE VIEW, DIRECTION, ETC. IF DISTRICT, GIVE BUILDING NAME & STREET View west out in the direction of the ruts.

PHOTO NO.



UNITED STATES DEPARTMENT OF THE INTERIOR NATIONAL PARK SERVICE

NATIONAL REGISTER OF HISTORIC PLACES PROPERTY PHOTOGRAPH FORM

FOR NPS USE	ONLY		
RECIEVED			
DATE ENTERED)		

SEE INSTRUCTIONS IN HOW TO COMPLETE NATIONAL REGISTER FORMS TYPE ALL ENTRIES -- ENCLOSE WITH PHOTOGRAPH

1 NAME				
HISTORIC SANTA FE TRAIL RUTS				
AND/OR COMMON Santa Fe Trail Ruts				
2 LOCATION				
CITY.TOWN Dodge City		state Kansas	county Ford	
3 PHOTO REFERENCE				
рното сперіт Joseph Scott Mendinghall		date of photo June 1975		
NEGATIVE FILED AT Historic Sites Survey				
4 IDENTIFICATION	П. стран			

DESCRIBE VIEW, DIRECTION, ETC. IF DISTRICT, GIVE BUILDING NAME & STREET

PHOTO NO.

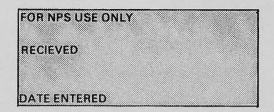
View of hill elevation and landmark marker, looking southeast.



> UNITED STATES DEPARTMENT OF THE INTERIOR NATIONAL PARK SERVICE

NATIONAL REGISTER OF HISTORIC PLACES PROPERTY PHOTOGRAPH FORM

View looks south, trail ruts run east-west.



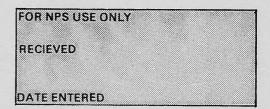
SEE INSTRUCTIONS IN HOW TO COMPLETE NATIONAL REGISTER FORMS TYPE ALL ENTRIES -- ENCLOSE WITH PHOTOGRAPH

1 NAME			
HISTORIC SANTA FE TRAIL RUTS			
AND/OR COMMON Santa Fe Trail Ruts			
2 LOCATION			
CITY.TOWN Dodge City	VICINITY OF	state Kansas	COUNTY Ford
3 PHOTO REFERENCE			
PHOTO CREDIT Joseph Scott Mendinghal NEGATIVE FILED AT Historic Sites Survey	.1 .	date of photo June 1975	
4 IDENTIFICATION			
DESCRIBE VIEW, DIRECTION, ETC. IF DISTRICT, GI			PHOTO NO.



> UNITED STATES DEPARTMENT OF THE INTERIOR NATIONAL PARK SERVICE

NATIONAL REGISTER OF HISTORIC PLACES PROPERTY PHOTOGRAPH FORM



SEE INSTRUCTIONS IN HOW TO COMPLETE NATIONAL REGISTER FORMS TYPE ALL ENTRIES -- ENCLOSE WITH PHOTOGRAPH

1	NAME				
	HISTORIC SANTA FE TRAIL RUTS				
	AND/OR COMMON Santa Fe Trail Ruts				
2	LOCATION				
	CITY.TOWN Dodge City	VICINITY OF	state Kansas	COUNTY Ford	
3	PHOTO REFERENCE				
	PHOTO CREDIT Joseph Scott Mendingha NEGATIVE FILED AT Historic Sites Survey	11	date of photo June 19	975	
4	IDENTIFICATION				

DESCRIBE VIEW. DIRECTION, ETC. IF DISTRICT, GIVE BUILDING NAME & STREET Close-up of landmarks plaque, looking northeast. PHOTO NO.