

Leadville Historic District, Colorado Street scene along Harrison avenue from 10m street just in front of the Healy House, Joseph Scott Mending hall May 1975



Leadure Historic District, Colorado leadurle, north side of town above The railroad tracks, looking west

Joseph Scott Mendinghall


may 1975



Leadurlle Historic District, Colorado

Steet scene, north side of Hauson avenue looking east.

Joseph Scott Mendinghall May 1975



Leader le Historie District, Colorado Englebach House north elevation', looking south

Joseph Scott Mendinghall May 1975

0



Leadurle Historic District Colorado Takor House, South and east elevations looking northwest

Joseph Scott Mendinghall May 1975



Leadurille Historic District - Colorado #1 Tabor Brand Hotel, front facade, looking nothwest

Joseph Scott Mendinghall May 1975



Leader le Historic District. Colorado

#2 St. George's church, north and east facades, looking southwest.

Joseph Scott Mendinghall May 1975



Leader le Historie Dastrict, Colorado # 3 annunciation Church front and west elevations. locking southeast.

Joseph Scott Mendinghall May 1975



Leadwille Historic District, Colorado #14 Tabor Opera House

Joseph Scott Mendinghall May 1975



headrille Historic District, Colorado # 5 City Hall, south elevation, looknig north

Joseph Scott Mendinghall May 1975



Leadville Historic District, Colorado

# 6 The Healy House, west wing and west elevation looking northeast.

Joseph Scott Mendinghall May 1975




Leadurlle Historic District, Colorado #17 Healy House, south elevation and last wing, looking north


Joseph Scott Mendinghall May 1975




Headville Historic District, Colorado # 8 Dexter cabin, south facade, looking north Dexter cabin May 1925



## LEADVILLE HISTORIC DISTRICT Leadville, Colorado Photographer: Edward Blair, 1979 View: California Gulch, looking westerly



LEADVILLE HISTORIC DISTRICT Leadville, Colorado Photographer: Edward Blair, 1979 View: Top of Rock Hill looking toward Leadville, westerly direction



LEADVILLE HISTORIC DISTRICT Leadville, Colorado Photographer: Edward Blair, 1979 View: From north end of Carbonate Hill looking west



LEADVILLE HISTORIC DISTRICT Leadville, Colorado Photographer: Edward Blair, 1979 View: Upper end of South Evans Gulch, looking northeast



LEADVILLE HISTORIC DISTRICT Spruce Street, Leadville, CO Photographer: Sally Pearce, 8/12/83 Negatives on file, NPS-RMRO



LEADVILLE HISTORIC DISTRICT East 9th Avenue, Leadville, CO Photographer: Sally Pearce. 8/12/83 Negatives on file NPS-RMRO



LEADVILLE HISTORIC DISTRICT East 8th Avenue, Leadville Photographer: Sally Pearce, 8/12/83 Negatives on file, RMRO-NPS

Typical one story house



LEADVILLE HISTORIC DISTRICT Leadville, Colorado Photographer: Sally Pearce, 8/12/83 Negatives on file, NPS-RMRO Hazel Street



LEADVILLE HISTORIC DISTRICT Leadville, Colorado Jacktown Photographer: Sally Pearce, 8/12/83 negatives on file, NPS-RMRO



LEADVILLE HISTORIC DISTRICT Leadville, Colorado Photographer: Sally Pearce, 8/12/83 Negatives on file, NPS-RMRO Jacktown



## LEADVILLE HISTORIC DISTRICT Leadville, Colorado Photograher: Sally Pearce, 8/12/83 Negatives on file, NPS-RMRO Jacktown



LEADVILLE HISTORIC DISTRICT East 5th Street, Leadville, CO Photographer: Sally Pearce, 8/12/83 Negatives on file, NPS-RMRO



LEADVILLE HISTORIC DISTRICT West 9th Street, Leadville, CO Photographer: Sally Pearce, 8/12/83 Negatives on file, NPS-RMRO