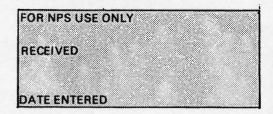


CREATIVE SECLUSION -- Each year the MacDowell Colony in Peterborough, New Hampshire, provides needed seclusion for about 120 writers, composers, and artists in studio cottages such as this one tucked in among the trees. More than 1,500 colonists have stayed there since the late composer Edward MacDowell and his wife shared their farm with a sculptor and a writer in 1907. Photo from IPS. (67-3693. Accompanies Feature F-67-524.)



> UNITED STATES DEPARTMENT OF THE INTERIOR NATIONAL PARK SERVICE

## NATIONAL REGISTER OF HISTORIC PLACES PROPERTY PHOTOGRAPH FORM



### SEE INSTRUCTIONS IN HOW TO COMPLETE NATIONAL REGISTER FORMS TYPE ALL ENTRIES -- ENCLOSE WITH PHOTOGRAPH

### 1 NAME

HISTORIC THE MacDOWELL COLONY

AND/OR COMMON

The MacDowell Colony

2 LOCATION			
city. town Peterborough		COUNTY Hillsborough	state N.H.
PHOTO REFERENCE			
PHOTO CREDIT Polly M. Rettig, Landr	nark Review Project	DATE OF PHOTO July,	1975

NEGATIVE FILED AT

Historic Sites Survey, Washington, D.C.

# **IDENTIFICATION**

DESCRIBE VIEW, DIRECTION, ETC. IF DISTRICT, GIVE BUILDING NAME & STREET

PHOTO NO 1


"Hillcrest" (MacDowell house, #1 on building location map), viewed from east (front)

INT: 2983-75



UNITED STATES DEPARTMENT OF THE INTERIOR NATIONAL PARK SERVICE

### NATIONAL REGISTER OF HISTORIC PLACES PROPERTY PHOTOGRAPH FORM




#### SEE INSTRUCTIONS IN HOW TO COMPLETE NATIONAL REGISTER FORMS TYPE ALL ENTRIES -- ENCLOSE WITH PHOTOGRAPH

1	NAME HISTORIC	THE MacDOWELL COLONY	Co-al -	
	AND/OR COMMON	The MacDowell Colony		
2	LOCATION			
	CITY, TOWN	Peterborough	COUNTY Hillsborough	STATE N.H.
3				
	PHOTO CREDIT	Polly M. Rettig, Landmark Revie	DATE OF PHOTO w Project	July, 1975
	Historic Sites Survey, Washington, D.C.			
4	IDENTIFICA	TION		
	bescribe view. Direct South (side) location	ION.ETC.IF DISTRICT.GIVE BUILDING NAME & STREET and east (end) elevations of Vein map).	ltin Studio (#20 on	рното NO <sup>3</sup> building



> UNITED STATES DEPARTMENT OF THE INTERIOR NATIONAL PARK SERVICE

### NATIONAL REGISTER OF HISTORIC PLACES PROPERTY PHOTOGRAPH FORM



#### SEE INSTRUCTIONS IN HOW TO COMPLETE NATIONAL REGISTER FORMS TYPE ALL ENTRIES -- ENCLOSE WITH PHOTOGRAPH


NAME			
HISTORIC THE Mac	DOWELL COLONY		
AND/OR COMMON The Mac	Dowell Colony		
LOCATION			
CITY. TOWN Peterbo	proughVICINITY OF	COUNTY Hillsborough	STATE N.H.
PHOTO RE	FERENCE		
PHOTO CREDIT	Polly M. Rettig, Landmark Rev	DATE OF PHOTO iew Project	July, 1975
NEGATIVE FILED AT Historic Sites Survey, Washington, D.C			
IDENTIFIC	ATION		
DESCRIBE VIEW. DIREC	TION, ETC. IF DISTRICT, GIVE BUILDING NAME & STREI	ET	<b>РНОТО NO</b> 2

"The Lodge" (#29 on building location map) viewed from east (front).



> UNITED STATES DEPARTMENT OF THE INTERIOR NATIONAL PARK SERVICE

### NATIONAL REGISTER OF HISTORIC PLACES PROPERTY PHOTOGRAPH FORM



### SEE INSTRUCTIONS IN HOW TO COMPLETE NATIONAL REGISTER FORMS TYPE ALL ENTRIES -- ENCLOSE WITH PHOTOGRAPH

1	NAME					
	HISTORIC THE MacD	OWELL COLON	(			
	AND/OR COMMON The MacDowell Colony					
2	LOCATION CITY, TOWN <sup>Peterbor</sup>	ough	VICINITY OF	coultil1sborough	STATE N.H.	
<b>3 PHOTO REFERENCE</b>						
	PHOTO CREDIT	Polly M. R	ettig	DATE OF PHOTO July 1975		
	NEGATIVE FILED AT Historic Sites Survey, Washington, D.C.					
4	IDENTIFICA	TION				
	DESCRIBE VIEW, DIRECTION, ETC. IF DISTRICT, GIVE BUILDING NAME & STREET PHOTO NO 4					
	West (front) elevation of Adams Studio (#21 on building location map)					

INT: 2983-75