


> UNITED STATES DEPARTMENT OF THE INTERIOR NATIONAL PARK SERVICE

NATIONAL REGISTER OF HISTORIC PLACES PROPERTY PHOTOGRAPH FORM



SEE INSTRUCTIONS IN HOW TO COMPLETE NATIONAL REGISTER FORMS TYPE ALL ENTRIES -- ENCLOSE WITH PHOTOGRAPH

HISTORIC

NAME

Tippecanoe Battlefield State Memorial

AND/OR COMMON

Tippecanoe Battlefield

2 LOCATION

	CITY, TOWN	VICINITY OF	COUNTY	STATE
		Battle Ground	Tippecanoe	Indiana
3	PHOTO REFI	ERENCE		
	PHOTO CREDIT	Joseph Scott Mendinghall	DATE OF PHOTO January	, 1975
	NEGATIVE FILED AT	Historic Sites Survey, National Par Washington, D.C. 20240	k Service, 1100 L S	treet NW.,
	IDDINITION	TION		

IDENTIFICATION

DESCRIBE VIEW, DIRECTION, ETC. IF DISTRICT. GIVE BUILDING NAME & STREET


PHOTO NO.

The Harrison Monument, southwest view, looking northeast.



> UNITED STATES DEPARTMENT OF THE INTERIOR NATIONAL PARK SERVICE

NATIONAL REGISTER OF HISTORIC PLACES PROPERTY PHOTOGRAPH FORM



SEE INSTRUCTIONS IN HOW TO COMPLETE NATIONAL REGISTER FORMS TYPE ALL ENTRIES -- ENCLOSE WITH PHOTOGRAPH

1.11	CT		•	10
H	ST	U	ĸ	10

NAME

Tippecanoe Battlefield State Memorial

AND/OR COMMON

Tippecanoe Battlefield State Memorial

2 LOCATION

	CITY, TOWN	VICINITY OF Battle Ground	county Tippecanoe	STATE Indiana
3	PHOTO REFE	RENCE		
	PHOTO CREDIT	Joseph Scott Mendinghall	DATE OF PHOTO	January, 1975
	NEGATIVE FILED AT	Historic Sites Survey, National Pa Washington, D.C. 20240	rk Service,	1100 L Street NW.,

IDENTIFICATION

DESCRIBE VIEW, DIRECTION, ETC. IF DISTRICT, GIVE BUILDING NAME & STREET


PHOTO NO.

The Harrison Monument, viewed from the Tippecanoe Museum, looking south.



> UNITED STATES DEPARTMENT OF THE INTERIOR NATIONAL PARK SERVICE

NATIONAL REGISTER OF HISTORIC PLACES PROPERTY PHOTOGRAPH FORM



SEE INSTRUCTIONS IN HOW TO COMPLETE NATIONAL REGISTER FORMS TYPE ALL ENTRIES -- IENCLOSE WITH PHOTOGRAPH

1	NAME				
	HISTORIC	Tippecanoe Battlefield State Me	morial		
	AND/OR COMMON	Tippecanoe Battlefield			
2	LOCATION				
	CITY. TOWN	VICINITY OF	COUNTY	STATE	
		Battle Ground	Tippecanoe	Indiana	
3	PHOTO REFE	ERENCE			
	PHOTO CREDIT	Joseph Scott Mendinghall	DATE OF PHOTO Ja	anuary, 1975	
	NEGATIVE FILED AT	Historic Sites Survey, National Washington, D.C. 20240	Park Service, 1100) L Street NW.,	
4	IDENTIFICA	TION			

DESCRIBE VIEW, DIRECTION, ETC. IF DISTRICT, GIVE BUILDING NAME & STREET


PHOTO NO.

Panoramic view of the battlefield, looking west.



> UNITED STATES DEPARTMENT OF THE INTERIOR NATIONAL PARK SERVICE

NATIONAL REGISTER OF HISTORIC PLACES PROPERTY PHOTOGRAPH FORM



HI	NAME ISTORIC ND/OR COMMON	Tippecanoe Battlefield State	Memorial	
		Tippecanoe Battlefield State	Memorial	
AN	ND/OR COMMON		·····	
		Tippecanoe Battlefield		
2 L	OCATION			
CIT	TY, TOWN	VICINITY OF Battle Ground	социту Tippecanoe	STATE Indiana
3 P	HOTO REFE	ERENCE		
РН	IOTO CREDIT	Joseph Scott Mendinghall	DATE OF PHOTO Jan	uary, 1975
NE	EGATIVE FILED AT	Historic Sites Survey, Nation Washington, D.C. 20240	al Park Service, 1100	L Street NW.,

IDENTIFICATION

DESCRIBE VIEW, DIRECTION, ETC. IF DISTRICT, GIVE BUILDING NAME & STREET


PHOTO NO.

View of the marshlands, looking northeast.



> UNITED STATES DEPARTMENT OF THE INTERIOR NATIONAL PARK SERVICE

NATIONAL REGISTER OF HISTORIC PLACES PROPERTY PHOTOGRAPH FORM



SEE INSTRUCTIONS IN HOW TO COMPLETE NATIONAL REGISTER FORMS TYPE ALL ENTRIES -- ENCLOSE WITH PHOTOGRAPH

HISTORIC

NAME

Tippecanoe Battlefield State Memorial

AND/OR COMMON

Tippecanoe Battlefield

2 LOCATION

CITY.	TOWN)F	COUNTY	STATE
		Battle Ground		Tippecanoe	Indiana
3 PH	IOTO REFE	ERENCE			
РНОТ	O CREDIT	Joseph Scott Mendinghal	11	DATE OF PHOTO	January, 1975
NEGA	TIVE FILED AT	Historic Sites Survey, Washington, D.C. 20240	National Park	k Service, I	1100 L Street NW.,

IDENTIFICATION

DESCRIBE VIEW, DIRECTION, ETC. IF DISTRICT, GIVE BUILDING NAME & STREET


PHOTO NO.

Prophet's Rock, looking northwest.



> UNITED STATES DEPARTMENT OF THE INTERIOR NATIONAL PARK SERVICE

NATIONAL REGISTER OF HISTORIC PLACES PROPERTY PHOTOGRAPH FORM



SEE INSTRUCTIONS IN HOW TO COMPLETE NATIONAL REGISTER FORMS TYPE ALL ENTRIES -- ENCLOSE WITH PHOTOGRAPH

1	NAME				
	HISTORIC	Tippecanoe Battlefield State M	emorial		
	AND/OR COMMON				
		Tippecanoe Battlefield			
2	LOCATION				
	CITY, TOWN	VICINITY OF	COUNTY	STATE	
		Battle Ground	Tippecanoe	Indiana	
3	PHOTO REF	ERENCE			
	PHOTO CREDIT	Joseph Scott Mendinghall	DATE OF PHOTO Ja	nuary, 1975	
	NEGATIVE FILED AT	Historic Sites Survey, Nationa Washington, D.C. 20240	l Park Service, 1100) L Street NW.,	

DESCRIBE VIEW, DIRECTION, ETC. IF DISTRICT, GIVE BUILDING NAME & STREET

PHOTO NO.


Guest Center, looking east.



NIAME

UNITED STATES DEPARTMENT OF THE INTERIOR NATIONAL PARK SERVICE

NATIONAL REGISTER OF HISTORIC PLACES PROPERTY PHOTOGRAPH FORM



SEE INSTRUCTIONS IN HOW TO COMPLETE NATIONAL REGISTER FORMS TYPE ALL ENTRIES -- ENCLOSE WITH PHOTOGRAPH

HISTORIC	Tippecanoe Battlefield State Memorial		
AND/OR COMMON	Tippecanoe Battlefield		
2 LOCATION			
CITY, TOWN	VICINITY OF Battle Ground	county Tippecanoe	STATE Indiana
3 PHOTO REF	ERENCE		
PHOTO CREDIT	Joseph Scott Mendinghall	DATE OF PHOTO Ja	nuary, 1975
NEGATIVE FILED AT	Historic Sites Survey, Nation Washington, D.C. 20240	al Park Service, 1100) L Street NW.,

4 IDENTIFICATION

DESCRIBE VIEW, DIRECTION, ETC. IF DISTRICT, GIVE BUILDING NAME & STREET


PHOTO NO.

The museum building, looking south.



> UNITED STATES DEPARTMENT OF THE INTERIOR NATIONAL PARK SERVICE

NATIONAL REGISTER OF HISTORIC PLACES PROPERTY PHOTOGRAPH FORM



SEE INSTRUCTIONS IN HOW TO COMPLETE NATIONAL REGISTER FORMS
TYPE ALL ENTRIES ENCLOSE WITH PHOTOGRAPH

1	NAME			
	HISTORIC	Tippecanoe Battlefield State Mem	norial	
	AND/OR COMMON			
		Tippecanoe Battlefield		
2	LOCATION			
	CITY. TOWN	VICINITY OF	COUNTY	STATE
		Battle Ground	Tippecanoe	Indiana
3	PHOTO REF	ERENCE		
	PHOTO CREDIT	Joseph Scott Mendinghall	DATE OF PHOTO Jan	uary, 1975
	NEGATIVE FILED AT	Historic Sites Survey, National Washington, D.C. 20240	Park Service, 1100) L Street NW.,
4	IDENTIFICA	TION		

DESCRIBE VIEW, DIRECTION, ETC. IF DISTRICT, GIVE BUILDING NAME & STREET


PHOTO NO.

Former boys residence, visitors accommodations, building looking east.



> UNITED STATES DEPARTMENT OF THE INTERIOR NATIONAL PARK SERVICE

NATIONAL REGISTER OF HISTORIC PLACES PROPERTY PHOTOGRAPH FORM



SEE INSTRUCTIONS IN HOW TO COMPLETE NATIONAL REGISTER FORMS TYPE ALL ENTRIES -- IENCLOSE WITH PHOTOGRAPH

1 NAME

HISTORIC

Tippecanoe Battlefield State Memorial

AND/OR COMMON

Tippecanoe Battlefield

2 LOCATION

	CITY, TOWN	VICINITY OF	COUNTY	STATE
		Battle Ground	Tippecanoe	Indiana
3	PHOTO REI	FERENCE		
	PHOTO CREDIT	Joseph Scott Mendinghall	DATE OF PHOTO J	anuary, 1975
	NEGATIVE FILED AT	Historic Sites Survey, National Washington, D.C. 20240	Park Service, 1100	L Street NW.,
	IDENTIFIC	ATION		

IDENTIFICATION

DESCRIBE VIEW, DIRECTION, ETC. IF DISTRICT, GIVE BUILDING NAME & STREET


PHOTO NO.

Former residence of the summer camp director, looking northwest.



> UNITED STATES DEPARTMENT OF THE INTERIOR NATIONAL PARK SERVICE

NATIONAL REGISTER OF HISTORIC PLACES PROPERTY PHOTOGRAPH FORM



SEE INSTRUCTIONS IN HOW TO COMPLETE NATIONAL REGISTER FORMS TYPE ALL ENTRIES -- ENCLOSE WITH PHOTOGRAPH

1	NAME			
	HISTORIC	Tippecanoe Battlefield State Me	emorial	
	AND/OR COMMON	Tippecanoe Battlefield		
2	LOCATION			
	CITY. TOWN	VICINITY OF Battle Ground	county Tippecanoe	STATE Indiana
3	PHOTO REF	ERENCE		
	PHOTO CREDIT	Joseph Scott Mendinghall	DATE OF PHOTO Ja	anuary, 1975
	NEGATIVE FILED AT	Historic Sites Survey, Nationa Washington, D.C. 20240	l Park Service, 1100) L Street NW.,
4	IDENTIFICA	TION		

DESCRIBE VIEW, DIRECTION, ETC. IF DISTRICT, GIVE BUILDING NAME & STREET

PHOTO NO.

View of unclutivated farmlands, looking southeast.