


> UNITED STATES DEPARTMENT OF THE INTERIOR NATIONAL PARK SERVICE

NATIONAL REGISTER OF HISTORIC PLACES PROPERTY PHOTOGRAPH FORM



	SEE IN			<i>TE NATIONAL REGISTER FO</i> OSE WITH PHOTOGRAPH	RMS
1	NAME				
_	HISTORIC	01d Slater	Mill		
	AND/OR COMMON	Old Slater	Mill; Slater Mill	Historic Site	
2	LOCATION				
	CITY, TOWN	Pawtucket	VICINITY OF	COUNTY Providence	STATE Rhode Island
3	PHOTO REFI	ERENCE	•		
	PHOTO CREDIT	Blanche H.	Schroer	DATE OF PHOTO 197	74
	NEGATIVE FILED AT				

4 IDENTIFICATION

DESCRIBE VIEW, DIRECTION, ETC. IF DISTRICT, GIVE BUILDING NAME & STREET


PHOTO NO.

Wilkinson Mill taken from the north



> UNITED STATES DEPARTMENT OF THE INTERIOR NATIONAL PARK SERVICE

NATIONAL REGISTER OF HISTORIC PLACES PROPERTY PHOTOGRAPH FORM



INT: 2983-75


SEE INSTRUCTIONS IN HOW TO COMPLETE NATIONAL REGISTER FORMS TYPE ALL ENTRIES -- IENCLOSE WITH PHOTOGRAPH

1	NAME						
	HISTORIC	Old Slate	r Mill				
	AND/OR COMMON	Old Slate	r Mill;	Slater Mil	ll Historic Sit	ce	
2	LOCATIO	N		1	NATION	AL MORY	
	CITY, TOWN Pa	wtucket	v	ICINITY OF	COUNTY P1	covidence	STATE Rhode Island
3		EFERENCE National Park S	ervice	-	DATE OF F	рното 1964	
	NEGATIVE FILED AT	Historic Site	s Surve	y, National	Park Service,	Washington	, D.C. 20240
4	IDENTIFI	CATION					
	DESCRIBE VIEW, DIF	RECTION, ETC. IF DISTRICT	GIVE BUILD	DING NAME & STRE	ET		PHOTO NO.
		Slater Mill, t	aken fr	om the north	nwest.		



> UNITED STATES DEPARTMENT OF THE INTERIOR NATIONAL PARK SERVICE

NATIONAL REGISTER OF HISTORIC PLACES PROPERTY PHOTOGRAPH FORM




SEE INSTRUCTIONS IN HOW TO COMPLETE NATIONAL REGISTER FORMS
TYPE ALL ENTRIES ENCLOSE WITH PHOTOGRAPH

1	NAME						
	HISTORIC	Old Slater M	1i11				
-	AND/OR COMMON	Old Slater N	Mill; Slater Mill	Historic Site			
2	LOCATIO	V					
	CITY, TOWN	Pawtucket	VICINITY OF	COUNTY Provid	ence	STATE Rhode	Island
3	PHOTO RH	FERENCE					
	PHOTO CREDIT	Slater Mill	Historic Site	DATE OF PHOTO	1973		
	NEGATIVE FILED AT	Slater Mill	Historic Site				
4	IDENTIFIC	CATION					
	DESCRIBE VIEW, DIR	ECTION. ETC. IF DISTR	ICT. GIVE BUILDING NAME & ST	REET	Р	HOTO NO	

Taken from the northwest, (left to right) Slater Mill, Sylvanus Brown House, Wilkinson Mill.






Rawluckes Bridge and salls.

> UNITED STATES DEPARTMENT OF THE INTERIOR NATIONAL PARK SERVICE

NATIONAL REGISTER OF HISTORIC PLACES PROPERTY PHOTOGRAPH FORM



	SE				NATIONAL REGISTER	
1	NAME HISTORIC	Old Slate	er Mill			
	AND/OR COMMON	01d Slate	er MI11;	Slater Mill	Historic Site	
2	LOCATIO	N				
	CITY, TOWN	Pawtucket	VIC	INITY OF	COUNTY Providenc	e Rhode Island
3	PHOTO CREDIT PHOTO CREDIT NEGATIVE FILED AT	EFERENCE ca. 1812-1817 Rhode Island B		al Society	DATE OF PHOTO	unknown

IDENTIFICATION

DESCRIBE VIEW, DIRECTION, ETC. IF DISTRICT, GIVE BUILDING NAME & STREET

PHOTO NO.


Print of watercolor view of Slater Mill with east addition.



(From an Old Print)

> UNITED STATES DEPARTMENT OF THE INTERIOR NATIONAL PARK SERVICE

NATIONAL REGISTER OF HISTORIC PLACES PROPERTY PHOTOGRAPH FORM



	SEE INSTRUCTIONS IN HOW TO COMPLETE NATIONAL REGISTER FORMS	
	TYPE ALL ENTRIES ENCLOSE WITH PHOTOGRAPH	
IAME		
STORIC	Old Slater Mill	

AND/OR COMMON Old Slater Mill; Slater Mill Historic Site

2	LOCATION
_	

H

	CITY, TOWN	Pawtucket	VICINITY OF	COUNTY Providence	STATE Rhode I	sland
3	PHOTO RI	EFERENCE				

PHOTO CREDIT Drawn by H. S. Spencer 1907 DATE OF PHOTO Unknown from an old print. NEGATIVE FILED AT

Slater Mill Historic Site

IDENTIFICATION

DESCRIBE VIEW, DIRECTION, ETC. IF DISTRICT, GIVE BUILDING NAME & STREET

PHOTO NO.

"Slater's Mill as erected in 1793"