UNITED STATES DEPARTMENT OF THE INTERIOR NATIONAL PARK SERVICE

NATIONAL REGISTER OF HISTORIC PLACES EVALUATION/RETURN SHEET

REQUESTED ACTION: REMOVAL PROPERTY Yount, George W., Barn NAME: MULTIPLE NAME: STATE & COUNTY: KANSAS, Cowley 11/13/15 DATE OF PENDING LIST: DATE RECEIVED: DATE OF 16TH DAY: DATE OF 45TH DAY: 12/29/15 DATE OF WEEKLY LIST: REFERENCE NUMBER: 97000436 NOMINATOR: STATE REASONS FOR REVIEW: APPEAL: N DATA PROBLEM: N LANDSCAPE: N LESS THAN 50 YEARS: PDIL: N PERIOD: N PROGRAM UNAPPROVED: N OTHER: N REQUEST: N SAMPLE: N SLR DRAFT: N NATIONAL: COMMENT WAIVER: N ACCEPT RETURN REJECT

ABSTRACT/SUMMARY COMMENTS:

REMOVED from National Register

RECOM. / CRITERIA COMOVE	01:1
REVIEWER (assur 1) earl	DISCIPLINE TO THE
TELEPHONE_	DATE 12-29-15

DOCUMENTATION see attached comments Y/N see attached SLR Y/N

If a nomination is returned to the nominating authority, the nomination is no longer under consideration by the NPS.

OMB No. 1024-0018

United States Department of the Interior National Park Service RECEIVED 2280

NOV 1 3 2015

National Register of Historic Places
National Register of Historic Places
Continuation Sheet
National Park Service Secretary

National Park Suntceeorge W., Barn

Winfield vicinity, Cowley Co., KS

Removal Request (Add'l Documentation)

Page 1

NARRATIVE DESCRIPTION

Compiled October 2015

The George W. Yount Barn was listed in the National Register of Historic Places in 1997 for its local significance in the area of architecture. The 1881 stone barn was constructed about one mile due north of Winfield by Kentucky-native George Yount. Yount used the barn to house livestock and store hay and crops.

In 2005, the Yount Barn was heavily damaged in a fire that left only the four exterior walls standing, some in very poor condition. The owners retained as much material as possible and incorporated the ruins into a new structure sometime between 2005 and 2015. While the retention of materials is commendable, the overall loss caused by the fire and the subsequent incorporation of the ruins into a new structure negatively affects its historic integrity and impairs this resource's ability to convey its historic significance. The Kansas State Historic Preservation Office requests the property be removed from the National Register of Historic Places.

GPS Coordinates (WGS84): 37.280134,-96.986289

Patrick Zollner, Deputy State Historic Preservation Officer

Date

PHOTOGRAPHIC INFORMATION

Property: Yount, George W., Barn

Location: 14704 91st Rd (NE4, NW4, NW4, SW4, S10-T32S-R4E), Winfield vicinity, Cowley

County, Kansas

Photographer: Robert Hoard (KSHS)

Date: September 2015

Photo 1: South elevation.

Photo 2: Looking NW at south and east elevations.

Photo 3: North elevation.







National Register of Historic Places Registration Form



This form is for use in nominating or requesting determinations for individual properties and districts. See instructions in How to Complete the National Register of Historic Places Registration Form (National Register Bulletin 16A). Complete each item by marking "x" in the appropriate box or by entering the information requested. If an item does not apply to the property being documented, enter "N/A" for "not applicable." For functions, architectural classification, materials, and areas of significance, enter only categories and subcategories from the instructions. Place additional entries and narrative items on continuation sheets (NPS Form 10-900a). Use a typewriter, word processor, or computer, to complete all items.

. Name of Property			
istoric nameGeorge	W. Yount Bar	n	
her names/site number _			
Location			
ty or townWinfie	1d		X vicinity
ate Kansas	code KS	county Cowley	code <u>035</u> zip code <u>67156</u>
State/Federal Agency (Certification		
	et the National Registe	er criteria. I recommend that this pro- continuation sheet for additional com-	
X meets ☐ does not me ☐ pationally ☐ statewide Signature of certifying offic Kansas State His State of Federal agency ar	the National Register	continuation sheet for additional composition of the second secon	ments.)
In my opinion, the property	the National Registe	continuation sheet for additional composition of the second secon	ments.)
In my opinion, the property comments.)	al/Title	SHPO 3/28/97 Date Sty	ments.)
In my opinion, the property comments.) Signature of certifying office. In my opinion, the property comments.	the National Registe	SHPO 3/28/97 Date ty Date Date Date	ments.)
In my opinion, the property comments.) Signature of certifying office Kansas State His State of Federal agency are signature of certifying office. Signature of certifying office. State or Federal agency are signature.	the National Registe	SHPO 3/28/97 Date Sty Date Date	a. (See continuation sheet for additional
In my opinion, the property comments.) Signature of certifying office Kansas State His State of Federal agency are in my opinion, the property comments. Signature of certifying office State or Federal agency are in the National Federal in the National	the National Register	SHPO 3/28/97 Date ty Date Date Date	a. (See continuation sheet for additional
In my opinion, the property comments.) Signature of certifying office Kansas State His State of Federal agency are state of Federal agency are state or Federal agency ag	the National Register	SHPO 3/28/97 Date Sty Date Date	a. (See continuation sheet for additional er Date of Agtion
In my opinion, the property comments.) Signature of certifying office Kansas State His State of Federal agency are ln my opinion, the property comments.) Signature of certifying office State or Federal agency are larged in the National Register See continuation determined not eligible for the larged in the ligible for the larged in the larg	the National Register	SHPO 3/28/97 Date Sty Date Date	a. (See continuation sheet for additional er Date of Agtion
In my opinion, the property comments.) Signature of certifying office Kansas State His State of Federal agency are In my opinion, the property comments.) Signature of certifying office State or Federal agency are National Park Service in the National Park Service in the National Park Secontinuation determined eligible for the National Register See continuation	the National Register	SHPO 3/28/97 Date Sty Date Date	a. (See continuation sheet for additional er Date of Agtion

George	W.	Yount	Barn	
Name of F				

Cowley County, Kansas County and State

5. Classification			
Ownership of Property (Check as many boxes as apply)	Category of Property (Check only one box)	Number of Resources within Pro (Do not include previously listed resources	perty in the count.)
X private	∆ building(s)	Contributing Noncontributing	
☐ public-local ☐ public-State	☐ district ☐ site	1	buildings
☐ public-Federal	☐ structure	-	sites
	□ object		structures
		-	objects
		1	Total
Name of related multiple p (Enter "N/A" if property is not part	roperty listing of a multiple property listing.)	Number of contributing resources in the National Register	s previously listed
N/A		0	
6. Function or Use			
Historic Functions (Enter categories from instructions)	Tier -	Current Functions (Enter categories from instructions)	
Agriculture/Subsistence:		Work in Progress	
		\(\frac{1}{2}\)	
7. Description			
Architectural Classification (Enter categories from instructions)		Materials (Enter categories from instructions)	
Other: Limestone		foundation Stone: Limestone	
Rectangular		walls Stone: Limestone	
Late Victorian: It	talianate		
		roof Metal; Wood: Shingle	
		other	

Narrative Description (Describe the historic and current condition of the property on one or more continuation sheets.)

National Register of Historic Places Continuation Sheet

Section	number	7	Page	1
CCCLIOII	Hallinger		· ugc	

Yount Stone Barn/1881/Architectural

The Yount stone barn is located on the SW corner of the SW Quarter of Section 10, Township 32 South, Cowley County, Kansas about two and one-half miles north of Winfield, one mile east of Highway 77. The barn is not visible from the highway. The limestone barn measures forty feet from east to west and fifty feet from north to south. The stone walls are two feet thick. The interior beamery is native walnut. The roof's layers are wood shingles topped with metal sheeting.

The barn's main elevations run north and south and are almost identical. They are defined by a large arched center doorway of fine cut stone. The vertical plank doors have been replaced by sliding tin doors. A single arched window is centered above each doorway providing light to the upper hay lofts. On the west side of each doorway is a two foot square window into the milking floor. The north end also has a five foot arched grainery door above the two foot square window.

The barn's western elevation is defined by a center arched door providing access to the mid hay mount. This doorway retains a partial wooden vertical plank door. Four small ventilation windows are spaced across the bottom half.

The barn's eastern elevation is dominated by a large lean-to structure which spans the entire length of the barn and covers two six and one-half foot arched doorways giving access to a lower milking floor. The milking floor is four feet lower than the main threshing floor. Just below the roof line are two windows which are arched on the outside and squared on the inside.

The barn is enhanced by intricate carvings of masonry symbols, and horse and cattle heads. Both the north and south ends bear a plaque "1881 G.W. Yount." The interior bottom floors were originally of 2 x 12 walnut planks of which only a few end pieces remain. Orginally, there was a third level high loft. Supporting beams collapsed and then the third level loft was removed. This loft was never replaced. By the almost complete deterioration of this collapsed beam (found buried in the cow shed,) we surmise the third loft was removed a long time ago. All other interior features remain. The east loft, ladder, and grainery remain in good condition. The west loft has pulled away from the wall and is structurally unstable.

The barn was joined by a three bedroom stone house and a 10' x 10' spring house, 100 yards to the ESE. Of the three buildings, the barn is the only remaining structure. Today, the barn is joined by a two bedroom single story farmhouse that is located in the same area as the original home. There is also an additional grainery barn directly to the east of the stone barn.

The barn faces three serious problems: mineral leeching from the stone which is causing the foundational stones to crumble, the west wall is bowing out and needs to be arrested with some bracing, and the southwest brace is settling and has already pulled the west hay loft away from the wall and is threatening the roof. Attention to these concerns will put the barn in excellent condition.

8. Statement of Significance	
Applicable National Register Criteria (Mark "x" in one or more boxes for the criteria qualifying the property for National Register listing.)	Areas of Significance (Enter categories from instructions)
A Property is associated with events that have made a significant contribution to the broad patterns of our history.	Architecture
☐ B Property is associated with the lives of persons significant in our past.	
IXI C Property embodies the distinctive characteristics of a type, period, or method of construction or represents the work of a master, or possesses high artistic values, or represents a significant and distinguishable entity whose components lack individual distinction.	Period of Significance
D Property has yielded, or is likely to yield, information important in prehistory or history.	1881
Criteria Considerations (Mark "x" in all the boxes that apply.)	Significant Dates
Property is:	1881-1905
☐ A owned by a religious institution or used for religious purposes.	
☐ B removed from its original location.	Significant Person (Complete if Criterion B is marked above) N/A
C a birthplace or grave.	
□ D a cemetery.	Cultural Affiliation N/A
\square E a reconstructed building, object, or structure.	
☐ F a commemorative property.	
☐ G less than 50 years of age or achieved significance within the past 50 years.	Architect/Builder Yount, George W.
Narrative Statement of Significance (Explain the significance of the property on one or more continuation sheet	ts.)
Major Bibliographical References	
Bibilography (Cite the books, articles, and other sources used in preparing this form on	one or more continuation cheefs \
Previous documentation on file (NPS):	Primary location of additional data:
□ preliminary determination of individual listing (36 CFR 67) has been requested □ previously listed in the National Register □ previously determined eligible by the National Register □ designated a National Historic Landmark □ recorded by Historic American Buildings Survey #	☐ State Historic Preservation Office ☐ Other State agency ☐ Federal agency ☐ Local government ☐ University ☐ Other Name of repository: Kansas State Historical Society
☐ recorded by Historic American Engineering Record #	

George	W.	Yount	Barn
Name of Pr	onart	V	

city or town

(incline of the party)	Joseph and June
10. Geographical Data	
Acreage of Property less than 1 acre	
UTM References (Place additional UTM references on a continuation sheet	
1 1 4 6 7 8 5 0 0 4 1 2 7 6 7 Zone Easting Northing	Zone Easting Northing 4
Verbal Boundary Description (Describe the boundaries of the property on a continuation	See continuation sheet
Boundary Justification (Explain why the boundaries were selected on a continual	tion sheet.)
11. Form Prepared By	
name/title Martin & Cheryl Rude	
	date December, 1996
	telephone
city or townWinfield	state KS zip code 67156
Additional Documentation	
Submit the following items with the completed form:	
Continuation Sheets	
Maps	
A USGS map (7.5 or 15 minute series)	indicating the property's location.
A Sketch map for historic districts and	properties having large acreage or numerous resources.
Photographs	
Representative black and white photo	graphs of the property.
Additional items (Check with the SHPO or FPO for any additional items)	
Property Owner	
(Complete this item at the request of SHPO or FPO.)	
name Martin & Cheryl Rude	
street & number Route 1, Box 195	telephone
city or town Winfield	state KS zin code 67156

Paperwork Reduction Act Statement: This information is being collected for applications to the National Register of Historic Places to nominate properties for listing or determine eligibility for listing, to list properties, and to amend existing listings. Response to this request is required to obtain a benefit in accordance with the National Historic Preservation Act, as amended (16 U.S.C. 470 et seq.).

Estimated Burden Statement: Public reporting burden for this form is estimated to average 18.1 hours per response including time for reviewing instructions, gathering and maintaining data, and completing and reviewing the form. Direct comments regarding this burden estimate or any aspect of this form to the Chief, Administrative Services Division, National Park Service, P.O. Box 37127, Washington, DC 20013-7127; and the Office of Management and Budget, Paperwork Reductions Projects (1024-0018), Washington, DC 20503.

National Register of Historic Places Continuation Sheet

Section	number	8	Page	1

Yount Stone Barn/1881/Historical

The Yount Stone Barn (1881) is being nominated to the National Register under criterion C for its architectural significance as a limestone barn. Within a 30 mile radius of Winfield, we have not found another stone barn built of cut stone. Within that same area, there are four stone barns that are standing, all constructed with rough stone. The Yount barn remains as an unique and beautiful example of the use of native cut limestone. George Yount brought his young family to Kansas in the true sense of the pioneer spirit: a covered wagon, chest with family valuables, hand-stitched quilts, and the family Bible (oral history.) In the building of the barn, Mr. Yount gave his family the necessary protection for their livelihood and left a legacy of fine quality craftmanship not often found.

"George W. Yount was born in Kentucky in 1828. He was the son of Jacob Yount, Swiss-German, and Elizabeth Blackburn, English. The family migrated to Martinsville, Indiana by covered wagon. George met and married Mary A. Hine in Martinsville. Looking for land to purchase, George came to Kansas, found what he wanted and returned to bring his family. With two covered wagons they traveled for 30 days and arrived in Cowley County Oct. 19, 1872. The first night they camped where the Grace Episcopal Church now stands. George, Mary and their eight children, Catherine, Jonathan, Alice, Sarah, Lewis, Elva, Scott, and James soon established a home and began farming. The 160 acres were planted to wheat, corn and an orchard." (Cowley County Heritage, 1990, Taylor Publishing, pg. 332) According to family history the 160 acres were purchased for \$1,500.00. 1880 census information shows that Lewis and Scott were helping with the farming and the rest of the children were attending school. Two more children were born to the Younts while residing in Kansas, Ira Minter and Charles. All of the Yount children grew to adulthood and married.

According to the 1882 Cowley County Atlas, G.W. Yount owned the NE and SW quarters of section 10 with a quarry and a stone barn on the SW quarter. "<Mr. Yount> also has an extensive quarry of magnesium limestone, of which the Topeka Post Office is built. His barn is an excellent edifice, it being built of the same stone." (Andreas' History of Kansas, Index L-Z, pg. 1597) The barn's north and south face plaques indicate building completion as 1881. "The quarry was worked and many fine buildings were built in Winfield, Topeka, and other places in Kansas. The Frisco Railroad ran a spur to the quarry so the stone could be shipped by rail." (Cowley County Heritage) The Yount place not only provided work for the large family but was a source of employment for others in a quarry crew (family photo.) Records about the cash value and amount of stone quarried and shipped out were not found. Certainly the natural resource of limestone on Mr. Yount's property was a great asset to his farm operation. It is truly a unique setting to see the magnificent stone barn and then be able to walk to the east over a few acres and see the expansive stone face in the side of the hill where the stone barn's individual pieces were cut. Mr. Yount was a member of the Masonic

National Register of Historic Places Continuation Sheet

Section number rage	Section	number	8	Page	2
---------------------	---------	--------	---	------	---

fraternal order which used building symbols. The master mason symbol, cow heads, and horse heads, are carved in the barn's archways. By 1882, the original 160 acres had been added to bringing the farm's total acreage to 400 (Cowley County Atlas, 1882.)

The pre-1900 Yount farm was operating during the infancy of the town of Winfield which was located two and one-half miles south. The crops and animals on the Yount farm were typical of those in Cowley County at the time. (Cowley County Historical Society "Pre-1900 Winfield, Kansas in Cowley County") According to 1885 census information, the cash value of the farm was \$15,000.00. The machinery was valued at \$600.00. The wages paid during the year were \$2,000.00. 200 acres of the 400 acre farm were fenced: 310 rods of stone fence, 800 hedge. The crops (200 acres) were predominantly wheat and corn and included small acreages of oats, millet, and irish potatoes. An extensive orchard of over 600 fruit trees was growing on the land: apple, pear, peach, plum, and cherry. A modest cattle, swine, and poultry population was a part of the farm's operation. The stone barn was essential to the farm's well-being in the care and feeding of the 43 head of cattle and milch cows, 32 swine, and 8 horses. The barn's storage lofts for cut hay were imperative. In 1884, Yount reports 40 tons of cut hay. On the east side of the barn there is a lowered milking floor. This was apparently an active place as the 1885 Census, which reports figures during the peak of the barn's usage, shows 1,000 lbs. of butter were produced. Cash products of the farm at this time were recorded as: poultry/egg-\$50.00, animals fattened, slaughtered, or sold-\$800.00, wood-\$20.00, and horticulture products- \$10.00.

According to the <u>1887 Official Atlas of Kansas</u>, the farm was valued at \$28,000.00 and 200 acres continued to be cultivated. In the twenty years Mr. Yount developed the Kansas land, he cultivated quite an agricultural impact as well as an architectural one in the building of such an excellent barn. Testimony of which is the prime shape the barn remains in over one hundred years later. The Dec. 12, 1891 issue of the <u>Winfield Daily Courier</u> records George W. Yount's death from grippe and fever the previous day.

The 1895 census information lists Mary Yount and four children living on the farm of now 160 acres, 130 of which are under cultivation, with a cash value of \$4,000.00. Corn was the dominant crop with wheat, oats, millet, and irish potatoes also planted. The orchard was still large with approximately 500 trees. The stone barn's use was changing with the cattle and milch cows numbering only 6 head while the swine and horses remained at the 1885 numbers. The amount of hay being cut and stored had dropped significantly.

The 1900 Census shows Mary Yount and her two youngest sons living on the farm. The 1905 Cowley County Atlas shows Yount ownership of the SW corner of section 10 and the NE corner of section 10 owned by Emily Graham. Apparently the NE corner was primarily the cattle and hay section of the Yount farm and was sold after George Yount's death.

National Register of Historic Places Continuation Sheet

Page	3
	Page _

The path of ownership becomes difficult to follow between 1905 and 1920. After Mary Yount's death it appears the farm was divided amongst the ten children with one of the married daughters buying most of them out (Register of deeds and oral history from Betty Graham.) In 1918 Arthur Graham purchased the Yount farm plus another 65 acres as shown in the 1925 Census. One hundred acres were being cultivated, the dominant crops again being wheat and corn with irish potatoes and sorghum planted. Seven milk cows and 24 head of cattle, 85 hens, 4 horses, and 4 mules brought animals back to a central place on the farm. The stone barn once again became an integral part of the working farm. In the 1940's a lean-to was added to the east side of the barn.

The Grahams continued to farm the land and use the barn until the 1970's when they moved into Winfield. Since that time the farmhouse has been rented and neighbors used the stone barn for hay storage and the surrounding land for horses and cattle. In December 1995, Betty Graham sold 35 acres of the original 160, which includes the stone barn, to Martin and Cheryl Rude.

National Register of Historic Places Continuation Sheet

Section number ____9 Page ___1

Bibliography

Andreas, A.T., History of the State of Kansas, Index L-X, Chicago, 1883

Cowley County Heritage, 1990, Taylor Publishing

Cowley County Atlas, 1882

Graham, Betty, oral history

Kansas Census, 1885, 1905, 1925

Official Atlas of Kansas, 1887

"Pre-1900 Winfield, Kansas in Cowley County," Cowley County Historical Society

US Census, 1880, 1900

Winfield Daily Courier, Dec. 12, 1891

National Register of Historic Places Continuation Sheet

Section number 10 Page 1

Verbal Boundary Description

The nominated property is located on the NE4, NW4, NW4, SW4, S10- T32S, R4E in Walnut Township, Cowley County, Kansas on a tract of land measuring 76' x 70' whose northeast corner is 14.1' directly northeast of the northeast corner of the barn's foundation. Beginning at the northeast corner of the parcel the boundary proceeds 70' to the south, 76' to the west, 70' to the north, and 76' to the point of beginning.


Boundary Justification

The nominated property stands on a 34-acre tract that was originally part of a 160-acre section that was primarily agricultural until 1975. After that the land was used by various tenants as pasture for horses. The stone barn was once part of a farm with other buildings. The 76' \times 70' parcel that contains the barn stands within the 34-acre tract. The barn's overall dimensions are 56' \times 50', the stone barn is measures 40' east/west \times 50' north/south, with a 16' \times 50' wooden shed addition running along east elevation.

UNITED STATES DEPARTMENT OF THE INTERIOR NATIONAL PARK SERVICE

NATIONAL REGISTER OF HISTORIC PLACES EVALUATION/RETURN SHEET

REQUESTED ACTION: NOMINATION
PROPERTY Yount, George W., Barn NAME:
MULTIPLE NAME:
STATE & COUNTY: KANSAS, Cowley
DATE RECEIVED: 4/18/97 DATE OF PENDING LIST: 4/30/97 DATE OF 16TH DAY: 5/16/97 DATE OF 45TH DAY: 6/02/97 DATE OF WEEKLY LIST:
REFERENCE NUMBER: 97000436
NOMINATOR: STATE
REASONS FOR REVIEW:
APPEAL: N DATA PROBLEM: N LANDSCAPE: N LESS THAN 50 YEARS: N OTHER: N PDIL: N PERIOD: N PROGRAM UNAPPROVED: N REQUEST: N SAMPLE: N SLR DRAFT: N NATIONAL:
COMMENT WAIVER: N VACCEPT RETURN REJECT 5/6/97 DATE
ABSTRACT/SUMMARY COMMENTS: Int_red in the National Register
RECOM./CRITERIA
TELEPHONE DATE
DOCUMENTATION see attached comments Y/N see attached SLR Y/N














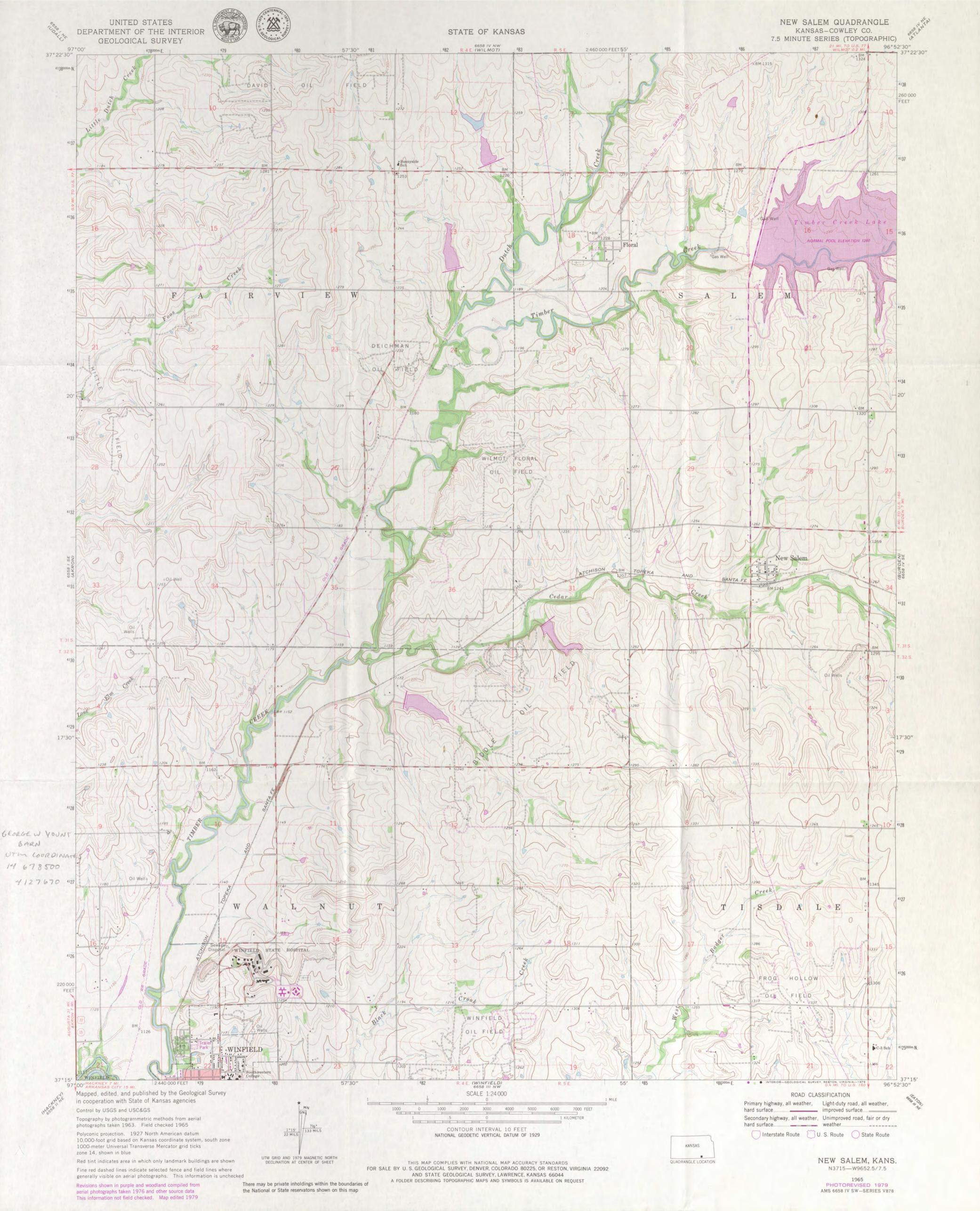














KANSAS

STATE

HISTORICAL

SOCIETY

6425 S.W. 6th Avenue
Topeka, Kansas
66615-1099
PHONE#(913)272-8681
FAX#(913)272-8682
TTY#(913)272-8683

KANSAS HISTORY CENTER

Administration
Center for Historical Research
Cultural Resources
Education / Outreach
Historic Sites
Kansas Museum of History
Library & Archives

HISTORIC SITES

Adair Cabin
Constitution Hall
Cottonwood Ranch
First Territorial Capitol
Fort Hays
Goodnow House
Grinter Place
Hollenberg Station
Kaw Mission
Marais des Cygnes Massacre
Mine Creek Bartlefield
Native American Heritage Museum
Pawnee Indian Village
Pawnee Rock
Shawnee Mission

CULTURAL RESOURCES DIVISION KANSAS HISTORIC PRESERVATION OFFICE 913-272-8681, ex. 240

April 14, 1997

Ms. Carol Shull
National Park Service
National Register Branch
P. O. Box 37127
Washington, D. C. 20013-7127



Dear Ms. Shull:

We are pleased to submit the following property for listing on the National Register:

GEORGE W. YOUNT BARN (WINFIELD VIC., COWLEY COUNTY, KANSAS)

Sincerely yours,

Richard Pankratz

Deputy State Historic Preservation Officer

enc.



RECEIVED 2280

NOV 1 3 2015

6425 SW 6th Avenue Topeka KS 66615 Nat. Register of Historic Place \$85-272-8681 National Park Senvice resources@kshs.org

> Sam Brownback, Governor Jennie Chinn, Executive Director

November 9, 2015

Paul Loether, National Register Chief National Register of Historic Places National Park Service 1201 Eye Street, N. W. 8th Floor (MS 2280) Washington, DC 20005

Re: National Register documents

Dear Mr. Loether:

Please find enclosed the following National Register documents:

- Beal House; Lawrence, Douglas County, Kansas (new nomination)
 - Enclosed: Physical, signed copy of the nomination's first page; 1 CD (disk #1)
 with a PDF of the nomination; 1 CD (disk #2) with photographs
 - o The enclosed disk #1 contains the true and correct copy of the nomination.
- Senate & Curtis Court Apartments Historic District; Topeka, Shawnee County, Kansas (new nomination)
 - Enclosed: Physical, signed copy of the nomination's first page; 1 CD (disk #1)
 with a PDF of the nomination; 1 CD (disk #2) with photographs
 - o The enclosed disk #1 contains the true and correct copy of the nomination.
- East Badger Creek Culvert; Winfield vicinity, Cowley County, Kansas (new nomination)
 - Enclosed: Physical, signed copy of the nomination's first page; 1 CD (disk #1)
 with a PDF of the nomination; 1 CD (disk #2) with photographs
 - The enclosed disk #1 contains the true and correct copy of the nomination.
- Woodland Place Stock Farm; Courtland vicinity, Republic County, Kansas (new nomination)
 - Enclosed: Physical, signed copy of the nomination's first page; 1 CD (disk #1)
 with a PDF of the nomination and GPS file; 1 CD (disk #2) with photographs
 - The enclosed disk #1 contains the true and correct copy of the nomination.

- Prehistoric Sites of Wildcat Creek Watershed, Riley County, Kansas, Multiple Property Submission (new multiple property nomination)
 - Enclosed: Physical, signed copy of the nomination's first page; 1 CD with a PDF of the nomination
 - o The enclosed disk contains the true and correct copy of the nomination.
- Ritchie, John, House; Topeka, Shawnee County, Kansas (<u>resubmitted new nomination</u>)
 - Enclosed: Physical, signed copy of the nomination's first page; 1 CD (disk #1)
 with a PDF of the nomination; 1 CD (disk #2) with photographs
 - o The enclosed disk #1 contains the true and correct copy of the nomination
 - Nomination was first submitted to NPS in 2010; it was returned for revisions and additional documentation in 2011. KSHS is submitting a revised nomination.
- St. Martha's AME Church and Parsonage; Highland, Doniphan County, Kansas (additional documentation)
 - Enclosed: Physical, signed copy of the additional documentation's first page; 1
 CD with a PDF of the additional documentation and photographs
 - The enclosed disk contains the true and correct copy of the additional documentation.
- Highland Water Tower; Highland, Doniphan County, Kansas (delisting request)
 - Enclosed: Physical, signed copy of the request's first page; 1 CD with a PDF of the additional documentation and photographs
 - The enclosed disk contains the true and correct copy of the delisting request.
- Yount, George W., Barn; Winfield vicinity, Cowley County, Kansas (delisting request)
 - Enclosed: Physical, signed copy of the request's first page; 1 CD with a PDF of the additional documentation and photographs
 - The enclosed disk contains the true and correct copy of the delisting request.

If you have any questions about these enclosed items, please contact me at 785-272-8681 ext. 216 or aloughlin@kshs.org.

Sincerely,

Amanda K. Loughlin-

National Register Coordinator

Enclosures