

> UNITED STATES DEPARTMENT OF THE INTERIOR NATIONAL PARK SERVICE

### NATIONAL REGISTER OF HISTORIC PLACES PROPERTY PHOTOGRAPH FORM

FOR NPS USE O	NLY		
RECIEVED			
DATE ENTERED			

SEE INSTRUCTIONS IN HOW TO COMPLETE NATIONAL REGISTER FORMS TYPE ALL ENTRIES -- ENCLOSE WITH PHOTOGRAPH

## 1 NAME

HISTORIC

Beacon Hill Historic District

AND/OR COMMON

Beacon Hill Historic District

# **2** LOCATION

city, town Boston	VICINITY OF	STATE Massachusetts	C	ounty Suffolk	
3 PHOTO	REFERENCE				
PHOTO CREDIT	Patricia Heintzel <b>ma</b> n	DATE OF PHOTO	August	1975	

NEGATIVE FILED AT Historic Sites Survey

## IDENTIFICATION

DESCRIBE VIEW, DIRECTION, ETC. IF DISTRICT, GIVE BUILDING NAME & STREET


PHOTO NO.

West Cedar looking north toward Cambridge Street.



> UNITED STATES DEPARTMENT OF THE INTERIOR NATIONAL PARK SERVICE

## NATIONAL REGISTER OF HISTORIC PLACES PROPERTY PHOTOGRAPH FORM



#### SEE INSTRUCTIONS IN HOW TO COMPLETE NATIONAL REGISTER FORMS TYPE ALL ENTRIES -- ENCLOSE WITH PHOTOGRAPH

1	NAME		
	HISTORIC Beacon Hill Historic District		
	AND/OR COMMON Beacon Hill Historic District		
2	LOCATION		
	CITY, TOWNVICINITY OF Boston	STATE Massachusetts	COUNTY Suffolk
3	PHOTO REFERENCE		
	PHOTO CREDIT Patricia Heintzelman	DATE OF PHOTO	August 1975
	NEGATIVE FILED AT Historic Sites Survey		

**IDENTIFICATION** 

DESCRIBE VIEW, DIRECTION, ETC. IF DISTRICT, GIVE BUILDING NAME & STREET


PHOTO NO.

Hancock Street looking north with Harrison Gray Otis House in the distance



> UNITED STATES DEPARTMENT OF THE INTERIOR NATIONAL PARK SERVICE

### NATIONAL REGISTER OF HISTORIC PLACES PROPERTY PHOTOGRAPH FORM



#### SEE INSTRUCTIONS IN HOW TO COMPLETE NATIONAL REGISTER FORMS TYPE ALL ENTRIES -- ENCLOSE WITH PHOTOGRAPH

### **1** NAME

HISTORIC

Beacon Hill Historic District

AND/OR COMMON

Beacon Hill Historic District

## **2** LOCATION

city, town Boston	VICINITY OF	STATE Massachusetts	COUNTY Suffolk	
PHOTO REFERENCE				

PHOTO CREDIT Patricia Heintzelman

DATE OF PHOTO August 1975

NEGATIVE FILED AT Historic Sites Survey

## **IDENTIFICATION**

DESCRIBE VIEW, DIRECTION, ETC. IF DISTRICT, GIVE BUILDING NAME & STREET


PHOTO NO.

Beacon Street looking east from Embankment.



> UNITED STATES DEPARTMENT OF THE INTERIOR NATIONAL PARK SERVICE

### NATIONAL REGISTER OF HISTORIC PLACES PROPERTY PHOTOGRAPH FORM



SEE INSTRUCTIONS IN HOW TO COMPLETE NATIONAL REGISTER FORMS TYPE ALL ENTRIES -- ENCLOSE WITH PHOTOGRAPH

## **1** NAME

HISTORIC

Beacon Hill Historic District

AND/OR COMMON

Beacon Hill Historic District

## **2** LOCATION

	CITY, TOWN Boston	VICINITY OF	STATE Massachusetts	с	Suffolk	
3	РНОТО	REFERENCE				
	PHOTO CREDIT	Patricia Heintzelman	DATE OF PHOTO	August	1975	

NEGATIVE FILED AT Historic Sites Survey

## IDENTIFICATION

DESCRIBE VIEW, DIRECTION, ETC. IF DISTRICT, GIVE BUILDING NAME & STREET


PHOTO NO.

Beacon Street looking west from Joy Street.



> UNITED STATES DEPARTMENT OF THE INTERIOR NATIONAL PARK SERVICE

## NATIONAL REGISTER OF HISTORIC PLACES PROPERTY PHOTOGRAPH FORM



#### SEE INSTRUCTIONS IN HOW TO COMPLETE NATIONAL REGISTER FORMS TYPE ALL ENTRIES -- ENCLOSE WITH PHOTOGRAPH

STORIC Beacon Hill Historic District		
ND/OR COMMON Beacon Hill Historic District		
LOCATION		
CITY, TOWNVICINITY OF Boston	STATE Massachusetts	county Suffolk
PHOTO REFERENCE		
PHOTO CREDIT Patricia Heintzelman	DATE OF PHOTO	August 1975

DESCRIBE VIEW, DIRECTION, ETC. IF DISTRICT, GIVE BUILDING NAME & STREET


Chestnut Street looking east.

PHOTO NO.



> UNITED STATES DEPARTMENT OF THE INTERIOR NATIONAL PARK SERVICE

### NATIONAL REGISTER OF HISTORIC PLACES PROPERTY PHOTOGRAPH FORM



SEE INSTRUCTIONS IN HOW TO COMPLETE NATIONAL REGISTER FORMS TYPE ALL ENTRIES -- ENCLOSE WITH PHOTOGRAPH

1	NAME		
	HISTORIC Beacon Hill Historic District		
	AND/OR COMMON Beacon Hill Historic District		
2	LOCATION		
	CITY. TOWNVICINITY OF Boston	STATE Massachusetts	COUNTY Suffolk
3	PHOTO REFERENCE		
	PHOTO CREDIT Patricia Heintzelman	DATE OF PHOTO	August 1975
	NEGATIVE FILED AT Historic Sites Survey		

## **IDENTIFICATION**

DESCRIBE VIEW, DIRECTION, ETC. IF DISTRICT, GIVE BUILDING NAME & STREET


PHOTO NO.

Charles Street looking north from Beacon.



> UNITED STATES DEPARTMENT OF THE INTERIOR NATIONAL PARK SERVICE

## NATIONAL REGISTER OF HISTORIC PLACES PROPERTY PHOTOGRAPH FORM



#### SEE INSTRUCTIONS IN HOW TO COMPLETE NATIONAL REGISTER FORMS TYPE ALL ENTRIES -- ENCLOSE WITH PHOTOGRAPH

NAME		
HISTORIC Beacon Hill Historic District		
AND/OR COMMON Beacon Hill Historic District		
LOCATION		
CITY. TOWNVICINITY OF Boston	state Massachusetts	county Suffolk
PHOTO REFERENCE		
PHOTO CREDIT Patricia Heintzelman	DATE OF PHOTO	August 1975

## **IDENTIFICATION**

DESCRIBE VIEW, DIRECTION, ETC. IF DISTRICT, GIVE BUILDING NAME & STREET

Looking south on West Cedar Street from Revere Street.

PHOTO NO.



> UNITED STATES DEPARTMENT OF THE INTERIOR NATIONAL PARK SERVICE

### NATIONAL REGISTER OF HISTORIC PLACES PROPERTY PHOTOGRAPH FORM

FOR NPS U	SEONLY	
RECIEVED		
DATE ENTE	RED	

SEE INSTRUCTIONS IN HOW TO COMPLETE NATIONAL REGISTER FORMS TYPE ALL ENTRIES -- ENCLOSE WITH PHOTOGRAPH

NAME		
HISTORIC Beacon Hill Historic District		
AND/OR COMMON Beacon Hill Historic District		
LOCATION		
CITY, TOWNVICINITY OF Boston	<b>STATE</b> Massachusetts	county Suffolk
PHOTO REFERENCE		
PHOTO CREDIT Patricia Heintzelman	DATE OF PHOTO A	ugust 1975
NEGATIVE FILED AT Historic Sites Survey		

## **IDENTIFICATION**

DESCRIBE VIEW, DIRECTION, ETC. IF DISTRICT, GIVE BUILDING NAME & STREET


PHOTO NO.

View of #131-141 Cambridge Street and #12-16 Lynde Street--properties in small separate boundary.



UNITED STATES DEPARTMENT OF THE INTERIOR NATIONAL PARK SERVICE

## NATIONAL REGISTER OF HISTORIC PLACES **PROPERTY PHOTOGRAPH FORM**



#### SEE INSTRUCTIONS IN HOW TO COMPLETE NATIONAL REGISTER FORMS **TYPE ALL ENTRIES -- ENCLOSE WITH PHOTOGRAPH**

NAME			
HISTORIC			
Beacon Hill	Historic District		
AND/OR COMMON			
Beacon Hill	Historic District		
LOCATION	í de la companya de l		
CITY, TOWN	VICINITY OF	STATE	COUNTY
Boston		Massachusetts	Suffolk
PHOTO RE	FERENCE		
	tricial Heintzelm <b>e</b> n	DATE OF PHOTO AU	gust 1975

DESCRIBE VIEW, DIRECTION, ETC. IF DISTRICT, GIVE BUILDING NAME & STREET

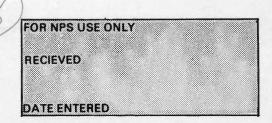
PHOTO NO.

Louisburg Square



> UNITED STATES DEPARTMENT OF THE INTERIOR NATIONAL PARK SERVICE

## NATIONAL REGISTER OF HISTORIC PLACES PROPERTY PHOTOGRAPH FORM



#### SEE INSTRUCTIONS IN HOW TO COMPLETE NATIONAL REGISTER FORMS TYPE ALL ENTRIES -- ENCLOSE WITH PHOTOGRAPH

ND/OR COMMON	Historic District	the second s	
Beacon Hill	Historic District		
LOCATION	1		
CITY. TOWN Boston		STATE Massachusetts	COUNTY Suffolk
PHOTO RE	FERENCE		
	tricia Heintzelman	DATE OF PHOTO	August 1975
	Historic Sites Survey		

DESCRIBE VIEW, DIRECTION, ETC. IF DISTRICT, GIVE BUILDING NAME & STREET

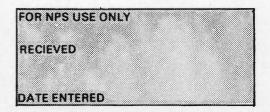
PHOTO NO.

Myrtle Street looking west from Grove Street.



> UNITED STATES DEPARTMENT OF THE INTERIOR NATIONAL PARK SERVICE

## NATIONAL REGISTER OF HISTORIC PLACES PROPERTY PHOTOGRAPH FORM



#### SEE INSTRUCTIONS IN HOW TO COMPLETE NATIONAL REGISTER FORMS TYPE ALL ENTRIES -- ENCLOSE WITH PHOTOGRAPH

NAME			
HISTORIC Beacon Hill Historic Di	strict		
AND/OR COMMON Beacon Hill Historic Di	strict		
LOCATION			
CITY. TOWN Boston	VICINITY OF	STATE Massachusetts	COUNTY Suffolk
<b>PHOTO REFERENCE</b>			
PHOTO CREDIT Patricia Heintzelman		DATE OF PHOTO August 1975	
There encould a fatticia ficilit			-8

DESCRIBE VIEW, DIRECTION, ETC. IF DISTRICT, GIVE BUILDING NAME & STREET

PHOTO NO.

Beaver Place