

Back elivation of Grandstand. Taken April, 1984 by Garry L. Preston Negatives held by Fair Board



Taken by Garry L. Preston MADISON COUNTY FAIR GROUNDS Date, November, 1983 TWIN BRIDGES. MONTANA Taken from the East Negatives held by Fair Board Twin Bridges, Montana 59754 GRANDSTAND BLEACHERS OR SEATING SEATING CAPACITY 2.000



Taken by Garry L. Preston MADISON COUNTY FAIR GROUNDS Date, November, 1983 Taken from the East TWIN BRIDGES. MONTANA Negative held by Fair Board GRANDSTAND Twin Bridges, Montana 59754 STRUCTURAL SUPPORT



Madison County Fair Grounds Twin Bridges, Montana 59754 Poultry and Rabbit Shed taken April, 1984 by Garry L. Preston

Negatives held by Fair Board



MADISON COUNTY FAIR GROUNDS Taken by Garry L. Preston TWIN BRIDGES. MONTANA Date. November. 1983 GRAND STAND BACK ELIVATION From the South Negatives held by Fair Board Twin Bridges. Montana



Swine Building
Taken April,1984
by Garry L.Preston
Negatives held by Fair Board



New Open Shed (cattle barn)

Taken April, 1984

negatives held by Fair Board

Taken by Garry L. Preston



Closed Horse Shed(stud barn) Taken April, 1984 by Garry L. Preston Negatives held by Fair Board



Madison County Fair Grounds
Twin Bridges, Montana 59754

Open Horse Shed #13 on Man

Open Horse Shed #13 on Map Taken April, 1984 By Garry L. Preston Negatives held at Fair Ground



Square Building. Outside redone by WPA from Metal sidding to log veneer 1938

Taken April,1984 by Garry L. Preston Negatives held by Fair Board




Madison County Fair Grounds Twin Bridges, Montana 59754 4H Building (metal) taken April, 1984 by Garry L. Preston Negatives held by Fair Board



Taken by Garry L. Preston MADISON COUNTY FAIR GROUNDS Date, November, 1983 TWIN BRIDGES, MONTANA Taken from the North ONE OF TWO IDENTICAL STOCK BARNS Negatives held by Fair Board FIGURE FIVE ON PLOT MAP Twin Bridges, Montana 59754 FRONT ELIVATION



MADISON COUNTY FAIR Taken by Garry L. Preston TWIN BRIDGES.MONTANA Date, November, 1983 STOCK SHED OR DAIRY BARD View from the South/East FRONT ELIVATION Negatives held by Fair Board Twin Bridges. Montana 59754



MADISON COUNTY FAIR GROUNDS Taken by Garry L. Preston TWIN BRIDGES. MONTANA Date, November, 1983 ONE OF TWO IDENTICAL STOCK BARNS View from the South USED AS SHEEP BARN Negatives held by Fair Board FIGURE FIVE ON PLOT MAP Twin Bridges, Montana 59754 BACK ELTVATION



MADISON COUNTY FAIR GROUNDS TWIN BRIDGES. MONTANA Taken by Garry L. Preston SMALL LOG HOUSE HAND CUT LOG CEILING Taken in November 1983 Negatives held by Fair Board Twin Bridges, Mont 59754



MADISON COUNTY FAIR Taken by Garry L. Preston 11/83 TWIN BRIDGES. MONTANA View from North/West STOCK SHED OR DAIRY BARN Negatives Held by Fair Board BACK ELIVATION Twin Bridges, Montana 59754




MADISON COUNTY FAIR TWIN BRIDGES. MONTANA Taken by Garry L. Preston 11/83 THE " PAVILION " negatives held by Fair Board INTERNAL STRUCTURE OF "CUPOLA" Twin Bridges, Montana 59754 OR " LANTERN"



MADISON COUNTY FAIR GROUNDS TWIN BRIDGES, MONTANA SMALL LOG HOUSE BACK ELIVATION	Taken By Garry L. Preston Taken from the South Taken in November, 1983 Negatives held by Fair Board Twin Bridges, Mont 59754
--	--



## MADISON COUNTY FAIR GROUNDS TWIN BRIDGES. MONTANA THE " PAVILION " Taken by Garry L. Preston 11/83 INSIDE DETAIL Negatives taken by Fair Board Twin Bridges, Montana 59754




MADISON COUNTY FAIR GROUNDS TWIN BRIDGES, MONTANA THE " PAVILION " INSIDE DETAIL	Taken by Garry L. Preston 11/89 negatives held by Fair Board Twin Bridges, Montana 59754
--	--



Taken by Garry L. Preston
Date, November, 1983
Negatives held by Fair Board
Twin Bridges, Mont 59754

MADISON COUNTY FAIR GROUNDS
TWIN BRIDGES MONTANA
THE "PAVILION"
ONE OF THE EIGHT IDENTICAL
JUNCTURES, NOTCHES ARE VERY
CLOSE FIT, AND AT CORRECT
ANGLE
LOGS ARE LODGE POLE PINE



## MADISON COUNTY FAIR GROUNDS TWIN BRIDGES, MONTANA THE "PAVILION" CLOSE UP OF THE CENTER PART OF THE LANTERN TAKEN BY GARRY L. PRESTON NEGATIVES HELD BY FAIR BOARD

TWIN BRIDGES, MONTANA 59754



MADISON COUNTY FAIR GROUNDS TWIN BRIDGES. MONTANA Taken by Garry L. Preston /11/83 THE "PAVILION" Negatives held by Fair Board TAKEN FROM THE NORTH Twin Bridges, Montana 59754



Taken by Garry L. Preston Date, November, 1983 MADISON COUNTY FAIR GROUNDS View from North/East TWIN BRIDGES. MONTANA Negatives held by Fair Board BEEF CATTLE BARN Twin Bridges, Montana 59754 FIGURE FIVE ON PLOT MAP BACK ELIVATION



MADISON COUNTY FAIR GROUNDS TWIN BRIDGES, MONTANA	Taken by Garry L. Preston Date, November, 1983 Taken from the North Negatives held by Fair Board Twin Bridges, Montana 59754
GRANDSTAND FRONT ELIVATION	



MADISON COUNTY FATE GROUNDS TWIN BRIDGES.MONTANA THE " PAVILION " DETAIL OF OUTSIDE

Taken by Garry L. Preston 11/83 Negatives held by Fair Board Twin Bridges, Montana 59754

PHOTO TAKEN FROM NORTH EAST

BUILT 1986 - 1937 BY WPA
WPA ( WORKERS PROGRESS ADMINIST.)



MADISON COUNTY FAIR GROUNDS TWIN BRIDGES, MONTANA ONE OF TWO IDENTICAL STOCK BARNS BEEF CATTLE BARN FIGURE ON PLOT MAP (R194) FRONT ELIVATION

Taken by Garry L. Preston Date, November, 1983 from the West Negatives held by Fair Board Twin Bridges, Montana 59754



Madison County Fair Grounds Twin Bridges, Montana 59754 Exposition building (Metal) Taken April 1984

by Garry L. Preston Negatives held by Fair Board