

Site # JF 298 Photo #1-3 Kentucky Heritage Council Frankfort, Kentucky 40601 **Group Nomination** Tyler Settlement Rural Historic District Historic Property Name Moses Tyler-Presley Tyler Farm Address Jeffersontown Vicinity Photographer J. Timothy Keller, ASLA
Negative Location Jefferson County Office of
Historic Preservation and Archives Elevation west Description quarry site with quarry marks in stone Date Taken November, 1985
Illustration #MT-21




Photo # 1-4	Frankfort, Kentucky 40601
Group Nomination	Tyler Settlement Rural Historic District
Historic Property Name Address Jeffersontow Photographer J. Timo Negative Location	Tyler-Sweeney Farm n Vicinity othy Keller, ASLA Jefferson County Office of Historic Preservation and Archives
Elevation South Description Stone Ho	ouse quoining
Date Taken November Illustration #TS-3	er, 1985

Kantucky Haritaga Council


Site # IF 260.



Site # JF 260 Photo # 1-7	Kentucky Heritage Council Frankfort, Kentucky 40601
Group Nomina	tion Tyler Settlement Rural Historic District
Address Jeffe	rty Name Tyler-Sweeney Farm ersontown Vicinity
Photographer	J. Timothy Keller, ASLA tion Jefferson County Office of
Negative Locat	Historic Preservation and Archivs
Elevation	East
Description	stone spring house with pond and fields beyond
Date Taken	November, 1985
Illustration #TS	S-7



Site # JF 259 Photo # 1-12	Kentucky Heritage Council Frankfort, Kentucky 40601
Group Nomination	Tyler Settlement Rural Historic District
Historic Property Name Address Jeffersontow	Robert Tyler Farm
Address Jeffersontow	n Vicinity
Photographer J. Time	othy Keller, ASLA
Negative Location	Jefferson County Office of
8	Jefferson County Office of Historic Preservation and Archives
Elevation south and ea	
	ddition to log house with later
screene	d porch
Date Taken November	er, 1985
Illustration #RT-2	•



Kentucky Heritage Council Frankfort, Kentucky 40601 Photo # 1-14 Tyler Settlement Rural Historic **Group Nomination** District Historic Property Name Robert Tyler Farm Address Jeffersontown Vicinity Photographer J. Timothy Keller, ASLA
Negative Location Jefferson County Office of
Historic Preservation and Archives

View interior Description log barn with dry laid foundation Date Taken November, 1985 Illustration #RT-9

Site # JF 259



entucky Heritage Council rankfort, Kentucky 40601
yler Settlement Rural Historic
Tyler Settlement
Transportation System
Vicinity
y Keller, ASLA
ny Keller, ASLA efferson County Office of distoric Preservation and Archives
istoric Preservation and Archives
sley Tyler House (JF 298) ming of land to erosion of bank and road
ming of land to
erosion of bank and road
1985



Site # JF 298 Photo #2-3	Kentucky Heritage Council Frankfort, Kentucky 40601
Group Nomination	Tyler Settlement Rural Historic District
Historic Property Name	Moses Tyler-Presley Tyler Farm
Address Jeffersontow	n Vicinity
Photographer J. Time	othy Keller, ASLA
Negative Location	Jefferson County Office of
C	othy Keller, ASLA Jefferson County Office of Historic Preservation and Archives
View south	
Description vegetated	d sink hole
Description vegetated Date Taken November	er, 1985
Illustration #MT-16	•



Site # JF 298 Photo #2-4	Kentucky Heritage Council Frankfort, Kentucky 40601	
Group Nomination	Tyler Settlement Rural Historic District	
Historic Property Name	Moses Tyler-Presley Tyler Farm	
Address Jeffersontown Vicinity		
Photographer J. Timothy Keller, ASLA Negative Location Jefferson County Office of		
Negative Location	Jefferson County Office of	
0	Historic Preservation and Archives	
View west		
Description (former of	juarry) now Tucker Lake er, 1985	
Date Taken November	er, 1985	
Illustration #MT-19		



Kentucky Heritage Council Frankfort, Kentucky 40601
Tyler Settlement Rural Historic District
Moses Tyler-Presley Tyler Farm
n Vicinity
othy Keller, ASLA
Jefferson County Office of
Historic Preservation and Archives
view south from north end of
property
field showing field divisions
ice and fenceposts
er, 1985



Photo #2-22	Frankfort, Kentucky 40601
<b>Group Nomination</b>	Tyler Settlement Rural Historic
Historic Property Name	District Tyler Settlement
Address Jeffersontow	Transportation System
Photographer J. Time	othy Keller, ASLA Jefferson County Office of
Negative Location	Jefferson County Office of Historic Preservation and Archives
View south of South	ern Railroad, view east
Description Tucker bank	Station Road showing steep road

Kentucky Heritage Council

Site # 1F 680

Date Taken November, 1985

Illustration #TT-15



Site # JF 689 Photo #2-26	Frankfort, Kentucky 40601
Group Nomination	Tyler Settlement Rural Historic
Historic Property Name	
income in the party in the same	Transportation System
Address Jeffersontown	n Vicinity
Photographer J. Timo	othy Keller, ASLA
Negative Location	Jefferson County Office of Historic Preservation and Archives
	Historic Preservation and Archives
View north	
(JF 259	
Date Taken November	er, 1985
Illustration #TT-5	



Site # JF 259 Photo #2-27	Kentucky Heritage Council Frankfort, Kentucky 40601	
Group Nomination	Tyler Settlement Rural Historic District	
Historic Property Name Robert Tyler Farm Address Jeffersontown Vicinity		
Negative Location	othy Keller, ASLA Jefferson County Office of Historic Preservation and Archives	
View west		
Description horse p twentie Station		
Date Taken Novemb Illustration #RT-15	er, 1985	



Site # JF 689 Photo #2-31	Kentucky Heritage Council Frankfort, Kentucky 40601
Group Nomination District	Tyler Settlement Rural Historic
Historic Property Name	Tyler Settlement Transportation System
Address Jeffersontown	n Vicinity othy Keller, ASLA
Negative Location	thy Keller, ASLA Jefferson County Office of Historic Preservation and Archives
View south	
locust tr	Tyler Farm (JF 259) road lined by rees and following natural s of the land
Date Taken Novembe	r, 1985
Illustration #TT-18	

\_



Site # JF 259 Photo #2-32	Kentucky Heritage Council Frankfort, Kentucky 40601
Group Nomination	Tyler Settlement Rural Historic District
Historic Property Name Address Jeffersontow	Robert Tyler Farm n Vicinity
Photographer J. Time	othy Keller, ASLA Jefferson County Office of Historic Preservation and Archives
Negative Location	Jefferson County Office of
9	Historic Preservation and Archives
Elevation east and nor	rth
Description remodeled Date Taken November	d log slave quarters
Date Taken November	er, 1985
Illustration #RT-4	




Kentucky Heritage Council Frankfort, Kentucky 40601
Tyler Settlement Rural Historic District
Robert Tyler Farm
n Vicinity
othy Keller, ASLA
othy Keller, ASLA Jefferson County Office of
Historic Preservation and Archives
st
ion of residence (now clad with
boarding) with later porch
er, 1985
,



Kentucky Heritage Council Frankfort, Kentucky 40601 Site # JF 689 Photo #4-26 **Group Nomination** Tyler Settlement Rural Historic District Tyler Settlement Historic Property Name Transportation System Address Jeffersontown Vicinity Photographer J. Timothy Keller, ASLA Negative Location Jefferson County Office of Historic Preservation and Archives View north road with stone retaining wall near slave Description quarters (JF 298)
Date Taken November, 1985

Illustration #TT-9



Kentucky Heritage Council Site # JF 260 Frankfort, Kentucky 40601 Tyler Settlement Rural Historic Photo # 7-3 **Group Nomination** District Historic Property Name Tyler-Sweeney Farm Address Jeffersontown Vicinity Photographer J. Timothy Keller, ASLA
Negative Location Jefferson County Office of
Historic Preservation and Archives View stone house interior Description chair rail and plaster detail November, 1985 Illustration #TS-4



Kentucky Heritage Council Site # JF 260 Frankfort, Kentucky 40601 Photo # 7-12 Tyler Settlement Rural Historic **Group Nomination** District Historic Property Name Tyler-Sweeney Farm Address Jeffersontown Vicinity Photographer J. Timothy Keller, ASLA
Negative Location Jefferson County Office of
Historic Preservation and Archives View northwest Description rock outcrop with middle and distant pasture view Date Taken November, 1985 Illustration #TS-12



Site # JF 260 Photo #7-14	Kentucky Heritage Council Frankfort, Kentucky 40601
Group Nomination	Tyler Settlement Rural Historic District
Historic Property Name Address Jeffersontow	e Tyler-Sweeney Farm in Vicinity
Photographer J. Time Negative Location	othy Keller, ASLA Jefferson County Office of Historic Preservation and Archives
	Historic Preservation and Archives
Elevation south and e	ast
Description Joseph A Date Taken Novemb	. Sweeney House
Date Taken Novemb	er, 1985
Illustration #TS-5	



Site # JF 260 Photo # 7-22	Kentucky Heritage Council Frankfort, Kentucky 40601
Group Nomination	Tyler Settlement Rural Historic District
Historic Property Name Address Jeffersontow	n Vicinity
Photographer J. Time	othy Keller, ASLA Jefferson County Office of Historic Preservation and Archives
Negative Location	Jefferson County Office of
Elevation south and eas	st
Description stone hou	se
Description stone hou Date Taken Novemb	er, 1985
Illustration #TS-2	



Site # JF 260 Photo # 7-28	Kentucky Heritage Council Frankfort, Kentucky 40601
Group Nomination	Tyler Settlement Rural Historic District
Historic Property Nam	e Tyler-Sweeney Farm
Address Jeffersontov	vn Vicinity
Photographer J. Tim	nothy Keller, ASLA
Negative Location	nothy Keller, ASLA  Jefferson County Office of
8	Historic Preservation and Archives
View south	
Description cedar fer	nce row delineating historic field boundary
Date Taken Novemb	per, 1985
Illustration #TS-13	



Site # JF 298 Photo #7-35	Kentucky Heritage Council Frankfort, Kentucky 40601
Group Nomination	Tyler Settlement Rural Historic District
Historic Property Name	Moses Tyler-Presley Tyler Farm
Address Jeffersontow	n Vicinity
Photographer J. Time	othy Keller, ASLA Jefferson County Office of Historic Preservation and Archives
Negative Location	Jefferson County Office of
	Historic Preservation and Archives
view south	
Description mature lo	cust fence line
Date Taken November	er, 1985
Illustration #MT-24	



Site # JF 298 Photo #8-4	Kentucky Heritage Council Frankfort, Kentucky 40601
Group Nomination	Tyler Settlement Rural Historic District
Historic Property Nar	ne Moses Tyler-Presley Tyler
Address Jeffersonto	Farm
View east	
distri	
Date Taken Novem	iber, 1985
Illustration #MT-17	



Site # JF 260 Photo #9-19	Frankfort, Kentucky 40601
Group Nomination	Tyler Settlement Rural Historic District
Historic Property Na	me Tyler-Sweeney Farm
Address Jeffersonto	own Vicinity
Photographer J.	Timothy Keller, ASLA
Negative Location	Jefferson County Office of Historic Preservation and Archives
8	Historic Preservation and Archives
View aerial northea	
Description survi	ving field oak apparent in former
field	in area now left to succession
Date Taken Novem	
Illustration #TS-14	



Frankfort, Kentucky 40601
Tyler Settlement Rural Historic District
ne Tyler-Sweeney Farm wn Vicinity
nothy Keller, ASLA Jefferson County Office of Historic Preservation and Archives
y interior
ber, 1985

Kentucky Heritage Council

Site # IF 260



Site # JF 260 Photo # 10-33	Frankfort, Kentucky 40601
Group Nomination	Tyler Settlement Rural Historic District
Historic Property Name Address Jeffersontow	n Vicinity
Photographer J. Time	othy Keller, ASLA Jefferson County Office of Historic Preservation and Archives
Negative Location	Jefferson County Office of
	Historic Preservation and Archives
View east	
Description cemetery	on hill
Date Taken November	er, 1985
Illustration #TS-8	•

--



Site # JF 689 Photo #11-2	Kentucky Heritage Council Frankfort, Kentucky 40601
Group Nomination	Tyler Settlement Rural Historic District
Historic Property Name	Tyler Settlement
	Transportation System
Address Jeffersontow	n Vicinity
Photographer J. Time	othy Keller, ASLA
Negative Location	othy Keller, ASLA Jefferson County Office of Historic Preservation and Archives
	Historic Preservation and Archives
View west of Tucker	Station
Description road the	rough Moses Tyler-Presley Tyler
Farm (J	(F 298)
Date Taken November	er, 1985
Illustration #TT-7	



Site # JF 259 Photo # 11-13	Kentucky Heritage Council Frankfort, Kentucky 40601
- 1	Tyler Settlement Rural Historic District
Historic Property Nam Address Jeffersontov Photographer J. Tim Negative Location	e Robert Tyler Farm vn Vicinity nothy Keller, ASLA Jefferson County Office of Historic Preservation and Archives
Elevation south	
Description frame by Date Taken Novemb Illustration #RT-16	per, 1985



Site # JF 259 Photo # 11-16	Kentucky Heritage Council Frankfort, Kentucky 40601
Group Nomination	Tyler Settlement Rural Historic District
Historic Property Nam Address Jeffersonton	wn Vicinity
Negative Location	nothy Keller, ASLA Jefferson County Office of Historic Preservation and Archives
View or Elevation	view north (west of Robert Tyler house)
Description pasture Date Taken November Illustration #RT-13	with cornfields in background



Frankfort, Kentucky 40601 Photo # 11-28 Tyler Settlement Rural Historic **Group Nomination** District Historic Property Name Robert Tyler Farm Address Jeffersontown Vicinity Photographer J. Timothy Keller, ASLA
Negative Location Jefferson County Office of
Historic Preservation and Archives View northeast Description view across pasture adjacent to

bungalow

Date Taken November, 1985

Illustration #RT-14

Kentucky Heritage Council

Site # JF 259



Frankfort, Kentucky 40601
Tyler Settlement Rural Historic
Tyler Settlement Transportation System
n Vicinity
othy Keller, ASLA
Jefferson County Office of
Jefferson County Office of Historic Preservation and Archives
twentieth-century residences
row of trees adjacent to Tucker
Road
er, 1985

Illustration #TT-17



Photo #12-26	Frankfort, Kentucky 40601
Group Nomination	Tyler Settlement Rural Historic District
Historic Property Nam Address Jeffersontov	vn Vicinity
Negative Location	nothy Keller, ASLA Jefferson County Office of Historic Preservation and Archives
View aerial view eas	st
Description fields Date Taken Novemb	
Date Taken Novemb	per, 1985

Kentucky Heritage Council

Site # JF 259

Illustration #RT-11