


UNITED STATES DEPARTMENT OF THE INTERIOR NATIONAL PARK SERVICE

NATIONAL REGISTER OF HISTORIC PLACES PROPERTY PHOTOGRAPH FORM



SEE INSTRUCTIONS IN HOW TO COMPLETE NATIONAL REGISTER FORMS

TYPE ALL ENTRIES -- ENCLOSE WITH PHOTOGRAPH

1 NAME

HISTORIC

Guilford Historic Town Center

AND/OR COMMON

2 LOCATION

CITY, TOWN Guilford

___VICINITY OF

COUNTY New Haven STATE CT

3 PHOTO REFERENCE

PHOTO CREDIT

George Kral

DATE OF PHOTO August, 1975

NEGATIVE FILED AT

Connecticut Historical Commission, 59 So. Prospect St., Hartford, CT

4 IDENTIFICATION

DESCRIBE VIEW, DIRECTION, ETC. IF DISTRICT, GIVE BUILDING NAME & STREET

рното NO. 1 of 30

Streetscape: view southwest, Fair Street at junction of Boston Post Road



UNITED STATES DEPARTMENT OF THE INTERIOR
NATIONAL PARK SERVICE

NATIONAL REGISTER OF HISTORIC PLACES PROPERTY PHOTOGRAPH FORM

FOR NPS USE ONLY

RECEIVED MAY 1 0 1976

SEE INSTRUCTIONS IN HOW TO COMPLETE NATIONAL REGISTER FORMS

TYPE ALL ENTRIES -- ENCLOSE WITH PHOTOGRAPH

1 NAME

HISTORIC

Guilford Historic Town Center

AND/OR COMMON

2 LOCATION

CITY, TOWN

____VICINITY OF

COUNTY

New Haven

STATE

CT

3 PHOTO REFERENCE

Guilford

PHOTO CREDIT

George Kral

DATE OF PHOTO

August, 1975

NEGATIVE FILED AT

Connecticut Historical Commission, 59 So. Prospect St., Hartford, CT

4 IDENTIFICATION

DESCRIBE VIEW, DIRECTION, ETC. IF DISTRICT, GIVE BUILDING NAME & STREET

PHOTO NO.

2 0730

Streetscape: view south, east side Fair Street, showing residence at #53 Fair St.



UNITED STATES DEPARTMENT OF THE INTERIOR NATIONAL PARK SERVICE

NATIONAL REGISTER OF HISTORIC PLACES PROPERTY PHOTOGRAPH FORM

FOR NPS USE ONLY

RECEIVED MAY 1 0 1976

DATE ENTERED JUL 6

SEE INSTRUCTIONS IN HOW TO COMPLETE NATIONAL REGISTER FORMS

TYPE ALL ENTRIES -- ENCLOSE WITH PHOTOGRAPH

1 NAME

HISTORIC

Guilford Historic Town Center

AND/OR COMMON

2 LOCATION

CITY, TOWN

__VICINITY OF

COUNTY

STATE

New Haven

CT

3 PHOTÓ REFERENCE

PHOTO CREDIT

George Kral

Guilford

DATE OF PHOTO

August, 1975

NEGATIVE FILED AT

Connecticut Historical Commission, 59 So. Prospect St., Hartford, CT

4 IDENTIFICATION

DESCRIBE VIEW, DIRECTION, ETC. IF DISTRICT, GIVE BUILDING NAME & STREET


рното **по**. З №

Streetscape: view southwest, showing structures on south side Boston Post Road, between Church and Fair Streets.



UNITED STATES DEPARTMENT OF THE INTERIOR NATIONAL PARK SERVICE

NATIONAL REGISTER OF HISTORIC PLACES PROPERTY PHOTOGRAPH FORM



SEE INSTRUCTIONS IN HOW TO COMPLETE NATIONAL REGISTER FORMS

TYPE ALL ENTRIES -- ENCLOSE WITH PHOTOGRAPH

1 NAME

HISTORIC

Guilford Historic Town Center

AND/OR COMMON

2 LOCATION

CITY, TOWN

Guilford

____VICINITY OF

county New Haven

STATE C'

3 PHOTO REFERENCE

PHOTO CREDIT George Kral

DATE OF PHOTO August, 1975

NEGATIVE FILED AT

Connecticut Historical Commission, 59 So. Prospect St., Hartford, CT

4 IDENTIFICATION


DESCRIBE VIEW. DIRECTION, ETC. IF DISTRICT, GIVE BUILDING NAME & STREET

PHOTO NO.

4 of 30

Streetscape: view west, Broad Street from corner Broad and Whitfield Streets.

INT: 2983-75



UNITED STATES DEPARTMENT OF THE INTERIOR NATIONAL PARK SERVICE

NATIONAL REGISTER OF HISTORIC PLACES PROPERTY PHOTOGRAPH FORM

FOR NPS	USE	ONLY			
RECEIVE	o MA	Y 10	1976		
				1976	
DATE EN	TEDEF		6		

SEE INSTRUCTIONS IN HOW TO COMPLETE NATIONAL REGISTER FORMS TYPE ALL ENTRIES -- ENCLOSE WITH PHOTOGRAPH

NAME

HISTORIC Guilford Historic Town Center

AND/OR COMMON

LOCATION

CITY. TOWN Guilford

VICINITY OF

COUNTY New Haven

STATE

PHOTO REFERENCE

S.J. Raiche PHOTO CREDIT

DATE OF PHOTO NOV. 14, 1975

NEGATIVE FILED AT Connecticut Historical Commission, 59 So. Prospect St., Hartford, CT

IDENTIFICATION

DESCRIBE VIEW, DIRECTION, ETC. IF DISTRICT, GIVE BUILDING NAME & STREET


PHOTO NO. 5 0 30

Streetscape: west side Fair St., view southwest, showing Johnson, Nathaniel, House (58 Fair Street - right); residence at 50(?) Fair Street - center; and Hodgkins, Noah, House (44 Fair Street - left). INT: 2983-75



UNITED STATES DEPARTMENT OF THE INTERIOR NATIONAL PARK SERVICE

NATIONAL REGISTER OF HISTORIC PLACES PROPERTY PHOTOGRAPH FORM



SEE INSTRUCTIONS IN HOW TO COMPLETE NATIONAL REGISTER FORMS

TYPE ALL ENTRIES -- ENCLOSE WITH PHOTOGRAPH

1 NAME

HISTORIC

Guilford Historic Town Center

AND/OR COMMON

2 LOCATION

CITY, TOWN

Guilford

____VICINITY OF

COUNTY New Haven

C

3 PHOTO REFERENCE

PHOTO CREDIT

S.J. Raiche

DATE OF PHOTO

Nov. 14, 1975

STATE

NEGATIVE FILED AT

Connecticut Historical Commission, 59 So. Prospect St., Hartford, CT

4 IDENTIFICATION

DESCRIBE VIEW, DIRECTION, ETC. IF DISTRICT, GIVE BUILDING NAME & STREET

PHOTO NO.

6 0730

Streetscape: #11, #15, #19 Fair Street, east side, view northeast.



UNITED STATES DEPARTMENT OF THE INTERIOR NATIONAL PARK SERVICE

NATIONAL REGISTER OF HISTORIC PLACES PROPERTY PHOTOGRAPH FORM

FOR NPS USE ONLY MAY 1 0 1976 RECEIVED DATE ENTERED JUL 6

SEE INSTRUCTIONS IN HOW TO COMPLETE NATIONAL REGISTER FORMS TYPE ALL ENTRIES -- ENCLOSE WITH PHOTOGRAPH

NAME

HISTORIC

Guilford Historic Town Center

AND/OR COMMON

LOCATION

CITY, TOWN

Guilford

VICINITY OF

New Haven

STATE

PHOTO REFERENCE

PHOTO CREDIT

S.J. Raiche

DATE OF PHOTO

Nov. 14, 1975

NEGATIVE FILED AT Connecticut Historical Commission, 59 So. Prospect St., Hartford, CT

IDENTIFICATION

DESCRIBE VIEW, DIRECTION, ETC. IF DISTRICT, GIVE BUILDING NAME & STREET

PHOTO NO

Whitfield, Henry, House (NRHP), Old Whitfield St. at Stone House Lane. Built 1639 and restored in the 1930's by J. Frederick Kelly, this is thought to be the oldest stone house standing in America. INT: 2983-75



UNITED STATES DEPARTMENT OF THE INTERIOR
NATIONAL PARK SERVICE

NATIONAL REGISTER OF HISTORIC PLACES PROPERTY PHOTOGRAPH FORM

FOR NPS USE ONLY

RECEIVED MAY 1 0 1976

1976

DATE ENTERED JUL 6

SEE INSTRUCTIONS IN HOW TO COMPLETE NATIONAL REGISTER FORMS

TYPE ALL ENTRIES -- ENCLOSE WITH PHOTOGRAPH

1 NAME

HISTORIC

Guilford Historic Town Center

AND/OR COMMON

2 LOCATION

CITY, TOWN

Guilford

___VICINITY OF

COUNTY N

New Haven STATE C'

3 PHOTO REFERENCE

PHOTO CREDIT

George Rral

DATE OF PHOTO

Aug., 1975

NEGATIVE FILED AT

Connecticut Historical Commission, 59 So. Prospect St., Hartford, CT

4 IDENTIFICATION

DESCRIBE VIEW, DIRECTION, ETC. IF DISTRICT, GIVE BUILDING NAME & STREET

PHOTO NO.


8 07.30

Hubbard, Daniel, House (1717), 53 Broad St., view north



UNITED STATES DEPARTMENT OF THE INTERIOR NATIONAL PARK SERVICE

NATIONAL REGISTER OF HISTORIC PLACES PROPERTY PHOTOGRAPH FORM



SEE INSTRUCTIONS IN HOW TO COMPLETE NATIONAL REGISTER FORMS TYPE ALL ENTRIES -- ENCLOSE WITH PHOTOGRAPH

1 NAME

HISTORIC Guilford Historic Town Center

AND/OR COMMON

2 LOCATION

CITY, TOWN Guilford

___VICINITY OF

COUNTY New Haven

STATE

CT

3 PHOTO REFERENCE

PHOTO CREDIT S/J. Raiche

DATE OF PHOTO NOV. 14, 1975

NEGATIVE FILED AT Connecticut Historical Commission, 59 So. Prospect St., Hartford, CT

4 IDENTIFICATION

DESCRIBE VIEW, DIRECTION, ETC. IF DISTRICT, GIVE BUILDING NAME & STREET

PHOTO NO.

907

Congregational Church, north side town green, at Church Street, view northwest, showing main (south) and east facades.



UNITED STATES DEPARTMENT OF THE INTERIOR
NATIONAL PARK SERVICE

NATIONAL REGISTER OF HISTORIC PLACES PROPERTY PHOTOGRAPH FORM

FOR NPS USE ONLY

RECEIVED MAY 1 0 1976

DATE ENTERED JUL 6 1976

SEE INSTRUCTIONS IN HOW TO COMPLETE NATIONAL REGISTER FORMS

TYPE ALL ENTRIES -- ENCLOSE WITH PHOTOGRAPH

1 NAME

HISTORIC

Guilford Historic Town Center

AND/OR COMMON

2 LOCATION

CITY, TOWN

Guilford

__VICINITY OF

COUNTY

New Haven

STATE

CT

3 PHOTO REFERENCE

PHOTO CREDIT

S.J. Raiche

DATE OF PHOTO

Nov. 14, 1975

NEGATIVE FILED AT Connecticut Historical Commission, 59 So. Prospect St., Hartford, CT

4 IDENTIFICATION

DESCRIBE VIEW, DIRECTION, ETC. IF DISTRICT, GIVE BUILDING NAME & STREET

PHOTO NO.

100%

#65 Boston Street, main (north) facade, view south - Italianate

INT: 2983-75



UNITED STATES DEPARTMENT OF THE INTERIOR
NATIONAL PARK SERVICE

NATIONAL REGISTER OF HISTORIC PLACES PROPERTY PHOTOGRAPH FORM

FOR NPS USE ONLY

RECEIVED MAY 1 0 1976

DATE ENTERED JUL 6

SEE INSTRUCTIONS IN HOW TO COMPLETE NATIONAL REGISTER FORMS

TYPE ALL ENTRIES -- ENCLOSE WITH PHOTOGRAPH

1 NAME

HISTORIC

Guilford Historic Town Center

AND/OR COMMON

2 LOCATION

CITY, TOWN

Guilford

___VICINITY OF

COUNTY New Haven

STATE

СТ

3 PHOTO REFERENCE

PHOTO CREDIT

S.J. Raiche

DATE OF PHOTO NOV. 14, 1975

NEGATIVE FILED AT Connecticut Historical Commission, 59 So. Prospect St., Hartford, CT

4 IDENTIFICATION

DESCRIBE VIEW, DIRECTION, ETC. IF DISTRICT, GIVE BUILDING NAME & STREET

PHOTO NO.

11 07

#84 Fair Street, main (east) facade, view west-Octagonal



UNITED STATES DEPARTMENT OF THE INTERIOR NATIONAL PARK SERVICE

NATIONAL REGISTER OF HISTORIC PLACES PROPERTY PHOTOGRAPH FORM

FOR NPS USE ONLY

MAY 1 0 1976

RECEIVED

JUL 6 1976

DATE ENTERED

SEE INSTRUCTIONS IN HOW TO COMPLETE NATIONAL REGISTER FORMS

TYPE ALL ENTRIES -- ENCLOSE WITH PHOTOGRAPH

1 NAME

HISTORIC

Guilford Historic Town Center

AND/OR COMMON

2 LOCATION

CITY, TOWN Guilford

___VICINITY OF:

COUNTY New Haven STATE CT

3 PHOTO REFERENCE

PHOTO CREDIT S.J. Raiche

DATE OF PHOTO NOV. 14, 1975

NEGATIVE FILED AT Connecticut Historical Commission, 59 So. Prospect St., Hartford, CT

4 IDENTIFICATION

DESCRIBE VIEW, DIRECTION, ETC. IF DISTRICT, GIVE BUILDING NAME & STREET

PHOTO NO. 12 # 30

Late 19th century vernacular cottage, typical "Interfill" in Guilford's Historic Town Center, #302 Boston Street, view northeast.



UNITED STATES DEPARTMENT OF THE INTERIOR NATIONAL PARK SERVICE

NATIONAL REGISTER OF HISTORIC PLACES PROPERTY PHOTOGRAPH FORM

FOR NPS USE DNLY
RECEIVED MAY 1 0 1976

DATE ENTERED JUL 6 1976

SEE INSTRUCTIONS IN HOW TO COMPLETE NATIONAL REGISTER FORMS

TYPE ALL ENTRIES -- ENCLOSE WITH PHOTOGRAPH

1 NAME

HISTORIC Guilford Historic Town Center

AND/OR COMMON

2 LOCATION

CITY, TOWN

Guilford

____VICINITY OF

COUNTY New Haven STATE

3 PHOTO REFERENCE

PHOTO CREDIT

S.J. Raiche

DATE OF PHOTO NOV. 14, 1975

NEGATIVE FILED AT Connecticut Historical Commission-59 So. Prospect St., Hartford, CT

4 IDENTIFICATION

DESCRIBE VIEW, DIRECTION, ETC. IF DISTRICT, GIVE BUILDING NAME & STREET

PHOTO NO. 13 of 30

Coal storage tower at New Haven (Penn Central) Rialroad line, lower Whitfield St., ca. 1860-1870, view northeast. This tower survives as part of railyard and car shop which once occupied site. Car barn (ca. 1860-70) and ca. 1870 passenger depot are extant. Until recently, Mandal rail switching devices remained in operation, operated from adjacent switch tower



UNITED STATES DEPARTMENT OF THE INTERIOR NATIONAL PARK SERVICE

NATIONAL REGISTER OF HISTORIC PLACES PROPERTY PHOTOGRAPH FORM

FOR NPS USE ONLY

RECEIVED MAY 1 0 1976

DATE ENTERED JUL 6

SEE INSTRUCTIONS IN HOW TO COMPLETE NATIONAL REGISTER FORMS

TYPE ALL ENTRIES -- ENCLOSE WITH PHOTOGRAPH

1 NAME

HISTORIC Guilford Historic Town Center

AND/OR COMMON

2 LOCATION

CITY, TOWN

Guilford

__VICINITY OF

COUNTY

New Haven

STATE

CT

3 PHOTO REFERENCE

PHOTO CREDIT

S.J. Raiche

DATE OF PHOTO

Nov. 14, 1975

NEGATIVE FILED AT

Connecticut Historical Commission, 59 So. Prospect St., Hartford, CT

4 IDENTIFICATION

bescribe view direction etc. If DISTRICT. GIVE BUILDING NAME & STREET

Spencer House (1875), northwest corner Church and Broad Streets, view northeast.



UNITED STATES DEPARTMENT OF THE INTERIOR NATIONAL PARK SERVICE

NATIONAL REGISTER OF HISTORIC PLACES PROPERTY PHOTOGRAPH FORM

FOR NPS USE ONLY

RECEIVED MAY 1 0 1976

1916

DATE ENTERED JUL 6

SEE INSTRUCTIONS IN HOW TO COMPLETE NATIONAL REGISTER FORMS

TYPE ALL ENTRIES -- ENCLOSE WITH PHOTOGRAPH

1 NAME

HISTORIC

Guilford Historic Town Center

AND/OR COMMON

2 LOCATION

CITY, TOWN

Guilford

___VICINITY OF

COUNTY New Haven

STATE

СТ

3 PHOTO REFERENCE

PHOTO CREDIT

S.J. Raiche

DATE OF PHOTO

Nov. 14, 1975

Connecticut Historical Commission, 59 South Prospect St., Hartford, CT

4 IDENTIFICATION

DESCRIBE VIEW, DIRECTION, ETC. IF DISTRICT. GIVE BUILDING NAME & STREET

Markham Building, Boston Street, opposite south end of town green, view south. This building survives in excellent state of integrity. A frame commercial building, ca. 1880, it is sheathed in stamped tin to simulate masonry construction.

INT: 2983-75



GUILFORD HISTORIC TOWN CENTER GUILFORD, CONN, New Haven County

S.J. RRICHE PHOTO

NOV. 14, 1975 PHOTO # 16 0 30 NPS-7/6/76

PROPERTY OF THE NATIONAL REGISTER

SPENCER IRON AND CASTING COMPANY, WEST SIDE FAIR

STREET, ONE OF THE FEW REMAINING INDUSTRIAL SITES IN

THE GUILFORD HISTORIC TOWN CENTER. THIS MANUFACTURING


BLANT IS SITUATED IN AN AREA WHICH IS ALMOST COMPLETELY

RESIDENTIAL IN CHARACTER, YIEW MORTHWEST.



UNITED STATES DEPARTMENT OF THE INTERIOR NATIONAL PARK SERVICE

NATIONAL REGISTER OF HISTORIC PLACES PROPERTY PHOTOGRAPH FORM



SEE INSTRUCTIONS IN HOW TO COMPLETE NATIONAL REGISTER FORMS TYPE ALL ENTRIES -- ENCLOSE WITH PHOTOGRAPH

1 NAME

HISTORIC

Guilford Historic Town Center

AND/OR COMMON

2 LOCATION

CITY, TOWN

Guilford

___VICINITY OF

COUNTY New Haven STAT

STATE CT

3 PHOTO REFERENCE

PHOTO CREDIT S.J. Raiche

DATE OF PHOTO NOV. 14, 1975

NEGATIVE FILED AT

Connecticut Historical Commission, 59 South Prospect St., Hartford, CT

4 IDENTIFICATION

DESCRIBE VIEW, DIRECTION, ETC. IF DISTRICT, GIVE BUILDING NAME & STREET

PHOTO NO.

1700 30

Guilford Trust Company bank building, 1912, now used as annex to adjacent hardward store. This building is an excellent example of a Beaux-Arts Classical style banking institution in a small town context of south, at southwest corner of town green.



UNITED STATES DEPARTMENT OF THE INTERIOR NATIONAL PARK SERVICE

NATIONAL REGISTER OF HISTORIC PLACES PROPERTY PHOTOGRAPH FORM

FOR NPS USE ONLY
RECIEVED MAY 1 0 1976
1976
DATE ENTERED SUL 6

SEE INSTRUCTIONS IN HOW TO COMPLETE NATIONAL REGISTER FORMS TYPE ALL ENTRIES -- ENCLOSE WITH PHOTOGRAPH

1 NAME

HISTORIC

GUILFORD HISTORIC TOWN CENTER

AND/OR COMMON

2 LOCATION

CITY, TOWN

GUILFORD

___VICINITY OF

STATE CONN.

COUNTY NEW

HAVEN

3 PHOTO REFERENCE

PHOTO CREDIT

ERNEST GONZALES

DATE OF PHOTO APRIL. 1976

NEGATIVE FILED AT CONN. HISTORICAL COMMISSION, HARFORD, CONN.

4 IDENTIFICATION

DESCRIBE VIEW, DIRECTION, ETC. IF DISTRICT, GIVE BUILDING NAME & STREET

рното No. 180735

St. George Catholic Church; View looking west from the Guilford Green. Located on Whitfield St. it was built in 1963. This crucfix form brick "Colonial style" building is active religous center. GPO 892-454



> UNITED STATES DEPARTMENT OF THE INTERIOR NATIONAL PARK SERVICE

NATIONAL REGISTER OF HISTORIC PLACES PROPERTY PHOTOGRAPH FORM

FOR NPS USE ONLY MAY 1 0 1976 JUL 6 1976

SEE INSTRUCTIONS IN HOW TO COMPLETE NATIONAL REGISTER FORMS TYPE ALL ENTRIES -- ENCLOSE WITH PHOTOGRAPH

NAME

HISTORIC

GUILFORD HISTORIC TOWN CENTER

AND/OR COMMON

LOCATION

CITY, TOWN

GUILFORD

____VICINITY OF

COUNTY NEW HAVEN STATE

PHOTO REFERENCE

PHOTO CREDIT

ERNEST GONZALES

DATE OF PHOTO

APRIL, 1976

CONN.

NEGATIVE FILED AT

CONN. HISTORICAL COMMISSION. HARTFORD, CONN.

IDENTIFICATION

DESCRIBE VIEW, DIRECTION, ETC. IF DISTRICT, GIVE BUILDING NAME & STREET

Guilford Community Center, Church St. View lookingnorthwest. Built as Church Street Elementary School in 1922, converted to Community Center in 1967. Typical one-storey Schooldesign of the '20's. INT: 2983-75



UNITED STATES DEPARTMENT OF THE INTERIOR
NATIONAL PARK SERVICE

NATIONAL REGISTER OF HISTORIC PLACES PROPERTY PHOTOGRAPH FORM

FOR NPS USE ONLY

RECIEVED MAY 1 0 1976

DATE ENTERED JUL 6 1976

SEE INSTRUCTIONS IN HOW TO COMPLETE NATIONAL REGISTER FORMS TYPE ALL ENTRIES -- ENCLOSE WITH PHOTOGRAPH

1 NAME

HISTORIC

GUILFORD HISTORIC TOWN CENTER

AND/OR COMMON

2 LOCATION

CITY, TOWN

GUILFORD

___VICINITY OF

STATE CONN.

COUNTNEW

HAVEN

3 PHOTO REFERENCE

PHOTO CREDIT

ERNEST GONZALES

DATE OF PHOTO APRIL, 1976

NEGATIVE FILED AT CONN. HISTORICAL COMMISSION, HARTFORD, CONN.

4 IDENTIFICATION

DESCRIBE VIEW, DIRECTION, ETC. IF DISTRICT, GIVE BUILDING NAME & STREET

Emeloid Co. factory, South Fair St. View locking East. This original

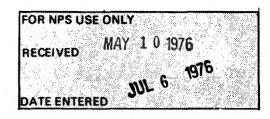
Toy Factory, built in 1880's. Two storey brick with frame construction auxiliary buildings.

GPO 892-454



UNITED STATES DEPARTMENT OF THE INTERIOR NATIONAL PARK SERVICE

NATIONAL REGISTER OF HISTORIC PLACES PROPERTY PHOTOGRAPH FORM



SEE INSTRUCTIONS IN HOW TO COMPLETE NATIONAL REGISTER FORMS

TYPE ALL ENTRIES -- ENCLOSE WITH PHOTOGRAPH

1 NAME

HISTORIC

GUILFORD HISTORIC TOWN CENTER

AND/OR COMMON

2 LOCATION

CITY, TOWN GUILFORD

___VICINITY OF

COUNTY NEW HAVEN STATE CONN.

3 PHOTO REFERENCE

PHOTO CREDIT

ERNEST GONZALES

DATE OF PHOTO

APRIL, 1976

NEGATIVE FILED AT CONN. HISTORICAL COMMISSION, HARTFORD, CONN.

4 IDENTIFICATION

bescribe view direction etc. If District. Give Building Name & STREET
Kenyon Marine factory. Lower Whitfield St. View looking East.
Built as Flexible Tubing plant in the 1950's, it has had three owners. Improved and landscaped it is in area south of R.R.

INT: 2983-75



UNITED STATES DEPARTMENT OF THE INTERIOR NATIONAL PARK SERVICE

NATIONAL REGISTER OF HISTORIC PLACES PROPERTY PHOTOGRAPH FORM

FOR	NPS I	JSE O	NLY			X	
				•			
REC	EIVED	MA	(1)	0 197	0		
					197	6	
			111	L 6	10		
DAT	EENT	ERED	90				

SEE INSTRUCTIONS IN HOW TO COMPLETE NATIONAL REGISTER FORMS

TYPE ALL ENTRIES -- ENCLOSE WITH PHOTOGRAPH

3		٠	NAME
ı	. Д		INVIATOR

HISTORIC

GUILFORD HISTORIC TOWN CENTER

AND/OR COMMON

2 LOCATION

CITY, TOWN

GUILFORD

__VICINITY OF

COUNTY NEW HAVEN STATE CONN.

3 PHOTO REFERENCE

PHOTO CREDIT

ERNEST GONZALES

DATE OF PHOTO

APRIL, 1976

NEGATIVE FILED AT CONN. HISTORICAL COMMISSION, HARTFORD, CONN.

4 IDENTIFICATION

DESCRIBE VIEW, DIRECTION, ETC. IF DISTRICT, GIVE BUILDING NAME & STREET

PHOTO NO.

22 7 30


Town Public Works Garage, Boston St. View looking Northeast. Was converted from one-storey small industrial building. In heart of Historic area, it is to be removed as soon as new site aquired. Lot to be used for small attractive parking area.

INT: 2983-75



UNITED STATES DEPARTMENT OF THE INTERIOR NATIONAL PARK SERVICE

NATIONAL REGISTER OF HISTORIC PLACES PROPERTY PHOTOGRAPH FORM



SEE INSTRUCTIONS IN HOW TO COMPLETE NATIONAL REGISTER FORMS

TYPE ALL ENTRIES -- ENCLOSE WITH PHOTOGRAPH

1 NAME

HISTORIC

GUILFORD HISTORIC TOWN CENTER

AND/OR COMMON

2 LOCATION

CITY, TOWN

GUILFORD

___VICINITY OF

COUNTY NEW HAVEN STATE

CONN.

3 PHOTO REFERENCE

PHOTO CREDIT

ERNEST GONZALES

DATE OF PHOTO

APRIL, 1976

NEGATIVE FILED AT CONN. HISTORICAL COMMISSION, HARTFORD, CONN.

4 IDENTIFICATION

bescribe view direction etc. If DISTRICT. GIVE BUILDING NAME & STREET

Calvin Leete Elementary School, South Union St. View looking East.

Single storey brick school architecture built in 1949. Has extensive playing fields easterly to salt marshes of East Creek.

INT: 2983-75



UNITED STATES DEPARTMENT OF THE INTERIOR NATIONAL PARK SERVICE

NATIONAL REGISTER OF HISTORIC PLACES PROPERTY PHOTOGRAPH FORM

FOR NPS USE ONLY

RECEIVED MAY 1 0 1976

1976

DATE ENTERED JUL 6

SEE INSTRUCTIONS IN HOW TO COMPLETE NATIONAL REGISTER FORMS

TYPE ALL ENTRIES -- ENCLOSE WITH PHOTOGRAPH

1 NAME

HISTORIC

GUILFORD HISTORIC TOWN CENTER

AND/OR COMMON

2 LOCATION

CITY, TOWN

GUILFORD

___VICINITY OF

COUNTY NEW HAVEN

STATE

CONN.

3 PHOTO REFERENCE

PHOTO CREDIT

ERNEST GONZALES

DATE OF PHOTO

APRIL, 1976

NEGATIVE FILED AT

CONN. HISTORICAL COMMISSION, HARTFORD, CONN.

4 IDENTIFICATION

DESCRIBE VIEW, DIRECTION, ETC. IF DISTRICT, GIVE BUILDING NAME & STREET

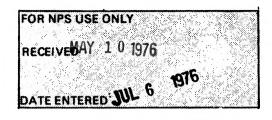
рното No. 24 of 36

Leeds Conveyor Mfg. Co.,125 Water St. View looking Northwest. This was former Trolley Barn for trolleys that operated phtil 1930's from New Haven. In Res. area, has been kept in fine shape with landscaping and fence.



UNITED STATES DEPARTMENT OF THE INTERIOR NATIONAL PARK SERVICE

NATIONAL REGISTER OF HISTORIC PLACES PROPERTY PHOTOGRAPH FORM



SEE INSTRUCTIONS IN HOW TO COMPLETE NATIONAL REGISTER FORMS TYPE ALL ENTRIES -- LENCLOSE WITH PHOTOGRAPH

1 NAME

HISTORIC

GUILFORD HISTORIC TOWN CENTER

AND/OR COMMON

2 LOCATION

CITY, TOWN

GUILFORD

___VICINITY OF

COUNTY NEW HAVEN STATE CONN.

3 PHOTO REFERENCE

PHOTO CREDIT

ERNEST GONZALES

DATE OF PHOTO APRIL, 1976

NEGATIVE FILED AT

CONN. HISTORICAL COMMISSION, HARTFORD, CONN.

4 IDENTIFICATION

DESCRIBE VIEW, DIRECTION, ETC. IF DISTRICT, GIVE BUILDING NAME & STREET

РНОТО NO. 25 ° √ 3∂

Neighborhood Shopping Center, 1057-1069 Boston Post Rd. U.S. Route 1. View looking Northeast. Built in 1958 as typical small shopping complex, had branch bank added 1969. Newlandscaping.

INT: 2983-75



UNITED STATES DEPARTMENT OF THE INTERIOR NATIONAL PARK SERVICE

NATIONAL REGISTER OF HISTORIC PLACES PROPERTY PHOTOGRAPH FORM

FOR NE	'S US	E ONL	Y			
7.7			11 40		36.46	
RECEIV	ED N	IAY 🖟	ָט וַצ	3/0	31	4
			WL	g.	1976	
DATE E	NITED	en '	10r	v		

SEE INSTRUCTIONS IN HOW TO COMPLETE NATIONAL REGISTER FORMS TYPE ALL ENTRIES -- ENCLOSE WITH PHOTOGRAPH

_	_	
		3 T 4 3 CW
	4	WINNEY.
		NAME
	-	

HISTORIC

GUILFORD HISTORIC TOWN CENTER

AND/OR COMMON

2 LOCATION

CITY, TOWN

GUILFORD

___VICÎNITY OF

COUNTY NEW HAVEN STA

STATE CONN.

3 PHOTO REFERENCE

PHOTO CREDIT

ERNEST GONZALES

DATE OF PHOTO

APRIL, 1976

NEGATIVE FILED AT CONN. HISTORICAL COMMISSION, HARTFORD, CONN.


4 IDENTIFICATION

bescribe view, direction, etc. If district, give building name & street photo no. 26 of 30 Elisabeth C. Adams Middle School, Church St. View looking North. This was original Guilford High School, built in 1920, converted to Junior High in 1956, and completely modernized to Middle School in 1975. Georgian brick with contemporary additions.



NATIONAL PARK SERVICE

NATIONAL REGISTER OF HISTORIC PLACES PROPERTY PHOTOGRAPH FORM



SEE INSTRUCTIONS IN HOW TO COMPLETE NATIONAL REGISTER FORMS TYPE ALL ENTRIES -- ENCLOSE WITH PHOTOGRAPH

1 NAME

HISTORIC

GUILFORD HISTORIC TOWN CENTER

AND/OR COMMON

2 LOCATION

CITY, TOWN

GUILFORD

___VICINITY OF

COUNTY NEW HAVEN STATE CONN.

3 PHOTO REFERENCE

PHOTO CREDIT

ERNEST GONZALES

DATE OF PHOTO

APRIL, 1976

NEGATIVE FILED AT

CONN. HISTORICAL COMMISSION, HARTFORD, CONN.

4 IDENTIFICATION

DESCRIBE VIEW, DIRECTION. ETC. IF DISTRICT, GIVE BUILDING NAME & STREET

Neighborhood Shopping Center, 946-960 U.S. Route 1. Built in 1940's with typical "A & P Colonial" the major market. Adjoining small stores. Attracticely landscaped, but does not swow in photo. Part of the Route 1 commercial zone.

Note: 2983-75



UNITED STATES DEPARTMENT OF THE INTERIOR NATIONAL PARK SERVICE

NATIONAL REGISTER OF HISTORIC PLACES PROPERTY PHOTOGRAPH FORM

FOR N	PS U	SE O	NLY		, Y, K		
- 7							
RECEI	VED	МΔ	Y 1	U 19	376		
						ac	
			m 1	L 6	7	176	
DATE	ENTE	RED	30	- 0			

SEE INSTRUCTIONS IN HOW TO COMPLETE NATIONA	AL REGISTER FORMS
TYPE ALL ENTRIES ENCLOSE WITH	PHOTOCDARH

1	NAME
. 1	INVIA

HISTORIC

GUILFORD HISTORIC TOWN CENTER

AND/OR COMMON

2 LOCATION

CITY, TOWN

GUILFORD

__VICINITY OF

COUNTY NEW HAVEN STATE CONN.

3 PHOTO REFERENCE

PHOTO CREDIT

ERNEST GONZALES

DATE OF PHOTO APRIL, 1967

NEGATIVE FILED AT

CONN. HISTORICAL COMMISSION, HARTFORD, CONN.

4 IDENTIFICATION

DESCRIBE VIEW, DIRECTION, ETC. IF DISTRICT, GIVE BUILDING NAME & STREET

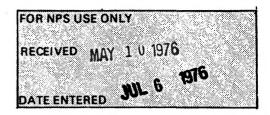
рното No. 28 № 30

Shoreline Plaza, 860-900 U.S. Route 1. View lookingEast from adjoining property. Built 1972-73 this is typical Community Shopping Center with major Dept. Store and First National. Trees required but not yet full grown.



UNITED STATES DEPARTMENT OF THE INTERIOR NATIONAL PARK SERVICE

NATIONAL REGISTER OF HISTORIC PLACES PROPERTY PHOTOGRAPH FORM



SEE INSTRUCTIONS IN HOW TO COMPLETE NATIONAL REGISTER FORMS

TYPE ALL ENTRIES -- ENCLOSE WITH PHOTOGRAPH

1 NAME

HISTORIC

GUILFORD HISTORIC TOWN CENTER

AND/OR COMMON

2 LOCATION

CITY, TOWN

GUILFORD

___VICINITY OF

COUNTY NEW HAVEN

STATE CONN.

3 PHOTO REFERENCE

PHOTO CREDIT

ERNEST GONZALES

DESCRIBE VIEW DIRECTION, ETC. IF DISTRICT, GIVE BUILDING NAME & STREET

DATE OF PHOTO

APRIL, 1967

NEGATIVE FILED AT

CONN. HISTORICAL COMMISSION, HARTFORD, CONN.

4 IDENTIFICATION

PHOTO NO.

29 of 30

Pinchbeck Greenhouses, between Route 1 and Turnpike. Built in 1929 & 1936, these are used for rose bush growing. Area to left planted with pine, hemlock and spruce tree farm. View looking West.



UNITED STATES DEPARTMENT OF THE INTERIOR NATIONAL PARK SERVICE

NATIONAL REGISTER OF HISTORIC PLACES PROPERTY PHOTOGRAPH FORM

FOR NPS USE ONLY

RECEIVED MAY 1 0 1976

DATE ENTERED SUL 6

SEE INSTRUCTIONS IN HOW TO COMPLETE NATIONAL REGISTER FORMS

TYPE ALL ENTRIES -- ENCLOSE WITH PHOTOGRAPH

	T A	A 1		*
		A 1	LЛ	L
	N	$\boldsymbol{\alpha}$	VI	г.
_				_

HISTORIC

GUILFORD HISTORIC TOWN CENTER

AND/OR COMMON

2 LOCATION

CITY, TOWN

GUILFORD

___VICINITY OF

COUNTY NEW HAVEN

STATE CONN.

3 PHOTO REFERENCE

PHOTO CREDIT

BRUCE CUNNINGHAM

DATE OF PHOTO

APRIL, 1976

NEGATIVE FILED AT

CONN. HISTORICAL COMMISSION, HARTFORD, CONN.

4 IDENTIFICATION

DESCRIBE VIEW, DIRECTION, ETC. IF DISTRICT, GIVE BUILDING NAME & STREET

рното по. 30 ₡30

Guilford Town Hall, Park St. facing the Green. Built in 1893 this building has had many uses. Recent renovation 1975, added dormers, elevator tower etc. View lookingNortheast. (See Para. I of narative on Modern Intrusions.)