

Form No. 10-301a (Pev. 10-7)

UNITED STATES DEPARTMENT OF THE INTERIOR
NATIONAL PARK SERVICE

NATIONAL REGISTER OF HISTORIC PLACES
PROPERTY PHOTOGRAPH FORM

FOR NPS USE ONLY

RECEIVED MAR 1 7 1976

DATE ENTERED

SEE INSTRUCTIONS IN HOW TO COMPLETE NATIONAL REGISTER FORMS

VICINITY OF

TYPE ALL ENTRIES

1 NAME

HISTORIC

AND/OR COMMON Bragg's Headquarters

2 LOCATION
CITY, TOWN

Murfreesboro

PHOTO REFERENCE

PHOTO CREDIT Ron A. Gibbs - NPS

February 1975

ENCLOSE WITH PHOTOGRAPH

COUNTY

Rutherford

DATE OF PHOTO

NEGATIVE FILED AT Stones River National Battlefield

4 IDENTIFICATION


DESCRIBE VIEW, DIRECTION, ETC. IF DISTRICT, GIVE BUILDING NAME & STREET

PHOTO NO.

STATE .

Tennessee

Looking Northeast from parking lot of headquarters site.



Form No. 10-301a (Pev. 10-7)

> UNITED STATES DEPARTMENT OF THE INTERIOR NATIONAL PARK SERVICE

NATIONAL REGISTER OF HISTORIC PLACES PROPERTY PHOTOGRAPH FORM

FOR NPS USE ONLY RECEIVED MAR 1 7 1976 DATE ENTERED

SEE INSTRUCTIONS IN HOW TO COMPLETE NATIONAL REGISTER FORMS TYPE ALL ENTRIES **ENCLOSE WITH PHOTOGRAPH**

NAME

HISTORIC

AND/OR COMMON Hazen Brigade Monument

LOCATION

CITY, TOWN Murfreesboro VICINITY OF

COUNTY Rutherford

STATE Tennessee

PHOTO REFERENCE

Ron A. Gibbs - NPS PHOTO CREDIT

DATE OF PHOTO February 1975

NEGATIVE FILED AT Stones River National Battlefield

IDENTIFICATION

DESCRIBE VIEW, DIRECTION, ETC. IF DISTRICT, GIVE BUILDING NAME & STREET

PHOTO NO.



Form No. 10-301a
(Pev. 10-7')

LINITED STATES DEPARTMENT OF THE INTERIOR

NATIONAL REGISTER OF HISTORIC PLACES
PROPERTY PHOTOGRAPH FORM

NATIONAL PARK SERVICE

FOR NPS USE ONLY
RECEIVED MAR 1 7 1976

DATE ENTERED

SEE INSTRUCTIONS IN HOW TO COMPLETE NATIONAL REGISTER FORMS

TYPE ALL ENTRIES ENCLOSE WITH PHOTOGRAPH

1 NAME

HISTORIC

43rd Wisconsin & 180th Ohio Monument

2 LOCATION

CITY, TOWN

Murfreesboro

PHOTO CREDIT

NEGATIVE FILED AT

PHOTO REFERENCE

Ron A. Gibbs - NPS

COUNTY

Rutherford

DATE OF PHOTO

StonesRiver National Battlefield

VICINITY OF

IDENTIFICATION

DESCRIBE VIEW, DIRECTION, ETC. IF DISTRICT, GIVE BUILDING NAME & STREET


РНОТО NO.

STATE

February 1975

Tennessee

View looking southeast in Section E of Stones River National Cemetery.



Form No. 10-301a

UNITED STATES DEPARTMENT OF THE INTERIOR
NATIONAL PARK SERVICE

NATIONAL REGISTER OF HISTORIC PLACES PROPERTY PHOTOGRAPH FORM

FOR NPS USE ONLY
RECEIVED MAR 1 7 1976

DATE ENTERED

SEE INSTRUCTIONS IN HOW TO COMPLETE NATIONAL REGISTER FORMS

TYPE ALL ENTRIES ENCLOSE WITH PHOTOGRAPH

1 NAME

HISTORIC

AND/OR COMMON

Artillery Monument

2 LOCATION

Murfreesboro

CITY, TOWN

__VICINITY OF

COUNTY Rutherford STATE Tennessee

2 PHOTO REFERENCE

PHOTO CREDIT

Ron A. Gibbs - NPS

Stones River National Battlefield

DATE OF PHOTO
February 1975

Stones River National Dattlerier

4 IDENTIFICATION

DESCRIBE VIEW, DIRECTION, ETC. IF DISTRICT, GIVE BUILDING NAME & STREET

PHOTO NO.

View looking east from entrance road to monument.



Form No. 10-301a (Pev. 10-7-)

UNITED STATES DEPARTMENT OF THE INTERIOR
NATIONAL PARK SERVICE

NATIONAL REGISTER OF HISTORIC PLACES PROPERTY PHOTOGRAPH FORM

FOR NPS USE ONLY
RECEIVED
MAR 1 7 1976

DATE ENTERED

SEE INSTRUCTIONS IN HOW TO COMPLETE NATIONAL REGISTER FORMS

TYPE ALL ENTRIES ENCLOSE WITH PHOTOGRAPH

1 NAME

HISTORIC

Redoubt Brannon

2 LOCATION

CITY, TOWN
Murfreesboro

_VICINITY OF

COUNTY Rutherford STATE Tennessee

PHOTO REFERENCE

PHOTO CREDIT Ron A. Gibbs - NPS

DATE OF PHOTO February 1975

NEGATIVE FILED AT Stones River National Battlefield

4 IDENTIFICATION

View looking northeast across Old Nashville Highway

PHOTO NO.



Form No. 10-301a (Pev. 10-7 +)

UNITED STATES DEPARTMENT OF THE INTERIOR
NATIONAL PARK SERVICE

NATIONAL REGISTER OF HISTORIC PLACES PROPERTY PHOTOGRAPH FORM RECEIVED MAR 1.7.1976

DATE ENTERED

SEE INSTRUCTIONS IN HOW TO COMPLETE NATIONAL REGISTER FORMS TYPE ALL ENTRIES ENCLOSE WITH PHOTOGRAPH

1 NAME

HISTORIC Nashville Turnpike

AND/OR COMMON Old Nashville Highway

2 LOCATION

city, town Murfreesboro VICINITY OF

COUNTY Rutherford

Tennessee

STATE

PHOTO REFERENCE

PHOTO CREDIT Ron A. Gibbs

Stones River National Battlefield

DATE OF PHOTO February 1975

4 IDENTIFICATION


NEGATIVE FILED AT

DESCRIBE VIEW, DIRECTION, ETC. IF DISTRICT, GIVE BUILDING NAME & STREET

STREET PHOTO NO.

Looking west from intersection of Nashville Highway and Van Cleve Lane.

National Cemetery on right, visitor center on left.



Form No. 10-301a (Pev 10-7-)

UNITED STATES DEPARTMENT OF THE INTERIOR NATIONAL PARK SERVICE

NATIONAL REGISTER OF HISTORIC PLACES PROPERTY PHOTOGRAPH FORM

FOR NPS USE ONLY RECEIVED MAR 17 1976 DATE ENTERED

SEE INSTRUCTIONS IN HOW TO COMPLETE NATIONAL REGISTER FORMS TYPE ALL ENTRIES **ENCLOSE WITH PHOTOGRAPH**

NAME

HISTORIC

Stones River National Cemetery

OCATION

CITY, TOWN

Murfreesboro

COUNTY Rutherford

STATE Tennessee

February 1975

PHOTO REFERENCE

PHOTO CREDIT Ron A. Gibbs

NEGATIVE FILED AT Stones River National Battlefield

DATE OF PHOTO

IDENTIFICATION

DESCRIBE VIEW, DIRECTION, ETC. IF DISTRICT, GIVE BUILDING NAME & STREET

PHOTO NO.

Looking north from park Visitor Center towards National Cemetery entrance gate.

VICINITY OF



Form No. 10-301a (Pev. 10-7) UNITED STATES DEPARTMENT OF THE INTERIOR

NATIONAL REGISTER OF HISTORIC PLACES PROPERTY PHOTOGRAPH FORM

NATIONAL PARK SERVICE

RECEIVED MAR 1 7 1976

FOR NPS USE ONLY

SEE INSTRUCTIONS IN HOW TO COMPLETE NATIONAL REGISTER FORMS

TYPE ALL ENTRIES ENCLOSE WITH PHOTOGRAPH

1 NAME

HISTORIC

U.S. Regular Monument

LOCATION

NEGATIVE FILED AT

AND/OR COMMON

CITY. TOWN
Murfreesboro

VICINITY OF

COUNTY Rutherford

DATE OF PHOTO

STATE Tennessee

PHOTO REFERENCE

PHOTO CREDIT Ron A. Gibbs - NPS

Stones River National Battlefield

February 1975

4 IDENTIFICATION

DESCRIBE VIEW, DIRECTION, ETC. IF DISTRICT, GIVE BUILDING NAME & STREET

PHOTO NO.

Looking west from section C of Stones River National Cemetery.

Note Eagle missing from top of shaft.



Form No. 10-301a (Pev. 10-7') LINITED STATES DEPARTMENT OF THE INTERIOR FOR NPS USE ONLY NATIONAL PARK SERVICE NATIONAL REGISTER OF HISTORIC PLACES

TYPE ALL ENTRIES

RECEIVED MAR 1 7 1976 DATE ENTERED

SEE INSTRUCTIONS IN HOW TO COMPLETE NATIONAL REGISTER FORMS

PROPERTY PHOTOGRAPH FORM

NAME

HISTORIC

AND/OR COMMON Stones River National Cemetery

PHOTO REFERENCE

LOCATION

PHOTO CREDIT

NEGATIVE FILED AT

CITY TOWN Murfreesboro

Ron A. Gibbs - NPS

VICINITY OF

Stones River National Battlefield

DATE OF PHOTO February 1975

ENCLOSE WITH PHOTOGRAPH

COUNTY

Rutherford

IDENTIFICATION

DESCRIBE VIEW, DIRECTION, ETC. IF DISTRICT, GIVE BUILDING NAME & STREET

View looking north from center of cemetery

PHOTO NO

STATE

Tennessee



Form No. 10-301a (Pev. 10-7%)

> UNITED STATES DEPARTMENT OF THE INTERIOR NATIONAL PARK SERVICE

NATIONAL REGISTER OF HISTORIC PLACES PROPERTY PHOTOGRAPH FORM

FOR NPS USE ONLY RECEIVED MAR 17 1976 DATE ENTERED

SEE INSTRUCTIONS IN HOW TO COMPLETE NATIONAL REGISTER FORMS TYPE ALL ENTRIES ENCLOSE WITH PHOTOGRAPH

NAME

HISTORIC Old Bowen Lane

AND/OR COMMON Van Cleve Lane

LOCATION

Murfreesboro

CITY, TOWN

VICINITY OF

COUNTY

STATE

Rutherford Tennessee

PHOTO REFERENCE

PHOTO CREDIT Ron A. Gibbs - NPS

DATE OF PHOTO February 1975

Stones River National Battlefield NEGATIVE FILED AT

IDENTIFICATION

DESCRIBE VIEW, DIRECTION, ETC. IF DISTRICT, GIVE BUILDING NAME & STREET

PHOTO NO

Looking south from intersection of Van Cleve and Old Nashville Highway



Form No. 10 301a (Pev 10.7 ...

UNITED STATES DEPARTMENT OF THE INTERIOR NATIONAL PARK SERVICE

NATIONAL REGISTER OF HISTORIC PLACES PROPERTY PHOTOGRAPH FORM

RECEIVED DATE ENTERED

FOR NPS USE ONLY

SEE INSTRUCTIONS IN HOW TO COMPLETE NATIONAL REGISTER FORMS TYPE ALL ENTRIES ENCLOSE WITH PHOTOGRAPH

NAME

HISTORY

AND ORLUMMON Rosecran's Headquarters Site

LOCATION CITY TOWN

Murfreesboro

PHOTO REFERENCE

..... VICINITY OF

COUNTY Rutherford

DATE OF PHOTO February 1975

STATE

Tennessee

Ron A. Gibbs - NPS PHOTOTREDIT

NEGATIVE FILED AT Stones River National Battlefield

IDENTIFICATION

DESCRIBE VIEW DIRECTION FIG IF DISTRICT GIVE BUILDING NAME & STREET

View looking southwest from Old Nashville Highway

PHOTO NO