

In background, cottage #1 on left, first store in middle, cottage #2 on right. Foreground: small cluster is where office is presently located. Cabin to right is #5. Other structures unknown. Crystal Cove Historic District. Near Laguna Beach, California Photographer unknown JUN 1 5 1979 Taken c. late 1927 or early 1928 M. Padve, 504 Arbor St., Pasadena, Ca. 91105 A view of some of the earliest cottages. Direction is west. 507N-1 Automobile is 1926 model. JUN 6 1978

Note: The site, where The two small structures in The foreground are located, is where The present

garages now stand.

Criptal Cove Hist, Dist. SOME OF THE EARLIEST COTTAGES VIEW TOWARD THE WEST Late 1927 neg-Palue ov early 1928 (,/927

504N-1



Crystal Cove Hof. Sot.
Table Rock, site of many early films. Crystal

Cove Historic District.

is probably northwest.

141N-2

Near Laguna Beach, California Chuck Crammer, photographer Date of photo unknown M. Padve, 504 Arbor St., Pasadena, Calif. 91105 Table rock is located on the extreme southern end of Crystal Cove. Direction of photographer

S

**1978** JUN

N 1 5 1979



Table rock in foreground. Directly behind Table rock at beach level is cottage #1, to the left of #1 on the same level is the second store building (now "Crystal Cove Yacht Club!). Los Trancos creek runs between them. Crystal Cove Historic District. Near Laguna Beach, California Chuck Crammer, photographer Taken in the 1940's or late 1930's M. Padve, 504 Arbor St., Pasadena, Ca. 91105 Cottage #37 is barely visible on the hillside far right. Direction is northwest.

141N-1

Criptal Cove Hist Dest. LOOKING NORTH WITH TABLE ROCK IN THE LOWER RIGHT; SO. SECTION OF COVE COTTAGES NOT Orange Co Padre's Occumen (.<del>1950's</del> 1950's

141N-1

JUN 6 1978
JUN 1 5 1979



CRYSTAL COVE HIST, DIST,

URANGE CO.

Several of the earliest buildings, Crystal Cove Historic District Near Laguna Beach, California Photographer unknown. Photo from Historical Collection, First American Title Insurance Co.. Santa Ana, Ca. C. 1927/1928 Negative: Sharon Mitchell, 11502 Newport Ave., Santa Ana, Ca. 92705 View is of cottage #1, the first store, cottage #2 and to the left of the car is the cottage presently used as resident managers home and office. Photographer is facing southeast. #5702

JUN 6 1978 LATEST Model CAR IN This photo is 1926

> COURTESY FIRST AMERICAN TITLE INSURANCE CO.

Historical Collection

# 5702

#31

#5702



Criptal Cove that Doct. LOOKING SOUTH; BEACH AT SOUTHERN SECTION OF COVE IN THE VERY EARLY CAMPING DAYS Pate 2010 neg: Pador #3/ Summer 19273

507N=//2

Earby store building in Crystal Cove Historic District.

Near Laguna Beach, California Photographer unknown Probably the summer of 1927 M. Padve, 504 Arbor St., Pasadena, Ca. 91105

This is a view looking south to the end of the Cove where the rocks jut into the ocean. Table rock is located here. Photo probably taken

on the side of the hill where cottage 33 is located. 507N-2




Criptal Core Hist, Dist, Orange Co, #32

Rocks on the southern end of Crystal Cove. Crystal Cove Historic District Near Laguna Beach, California

Photographer unknown
Taken in 1927 or 1928
Academy of Motion Picture Arts and Sciences
This is a film still from the motion picture
Half A Bride, made at Crystal Cove, released in
1928. Starking Cary Cooper and Sather Ralston.
Photographer is probably facing northeast.
#702-76

6 1978

JUN 1 5 1979



tal Cove Hist, Songe Co, #33

Believed to be an early movie set. Crystal Cove Historic District.

Near Laguna Beach, California . Circa 1926 Photographer unknown. Photo from Historical Collection, First American Title Insurance Co. Santa Ana, Ca.

Negative: Sharon Mitchell, 11502 Newport Ave., Santa Ana, Ca. 92705

The palms appear to have been set in place for the occasion. Neither thatched buildings nor store are visible in any other photographs as being permanent. Photographer is facing south. #1729

JUN 1 5 1979

JUN 6 1978

COURTESY FIRST AMERICAN TITLE INSURANCE CO.

Historical Collection

K 1129



Small bridge over Trancos Creek, Crystal Cove Near Laguna Beach, California Douglas Miller, photographer Negative: Douglas Miller, 536 Poplar St., Laguna Beach, Ca. 92651. View is of the bridge over the creek with resident manager's cottage/office to the right. Abundant flora typical of Crystal Cove. The steps in background lead up the hill to a path

JUN 6 1978

Criptal Cove Hist, Dist.

MENTIONED IN TEXT; # 35
LOOKING NORTH

Mange Co.

CRYSTAL COVE, CALIF.

6/15/75

which leads to road behind cottages 33, 38, 39,

and 29. Photographer is facing north.

Historic District.

Taken 6/15/75

#KI-14

# KI-14



# 36

Thatched structure, Crystal Cove Historic District Near Laguna Beach, California

Douglas Miller

Taken 4/9/78

Douglas Miller, 536 Poplar St. Laguna Beach, Calif. 92651 Outhouse in rear of Cottage #15. The palm

frond thatching is the original. All of the cottages were originally thatched, undoubtedly because so many early films used south sea island sets. Beyond the steps in this picture is leftover thatching on the rear of Cottage #2. Direction of photographer is to the west. #G-279 JUN 6 1978 JUN I 5 1979

CRYSTAL COVE,

- J. mylan Wille



Orange Co. Office cottage and bridge over Los Trancos creek

Crystal Cove Historic District. Near Laguna Beach, California #37 Douglas Miller, photographer.

Douglas Miller, 536 Poplar St., Laguna Beach, California 92651. View encompasses cottage used as office for resident manager. Bridge crosses Los Trancos creek . Crystal Cove flora in abundance. Photographer is facing northeast.

JUN 6 1978 JUN 1 5 1979


-Denyla Will

Taken 4/9/78

#G-27-11

#6-27-11

CAYSTAL COVE, actif



Garages, Crystal Cove Historic District # 3 Orange Co, Near Laguna Beach, California Douglas Miller, photographer Taken 4/9/78 Douglas Miller, 536 Poplar St., Laguna Beach, California 92651 Very few cottages at Crystal Cove have their own garages. Each cottage resident is assigned a garage. These are located along the road to the north of the office cottage. Photographer is facing southeast. G-27-18

JUN 6 1978

JUN 1 5 1979

4/9/78 # 6-27-18

CRYSTAL CONE, GILL



#39

Office cottage. Crystal Cove Historic District
Near Laguna Beach, California
Douglas Miller, photographer.
Taken 4/9/78
Douglas Miller, 536 Poplar St., Laguna Beach,
Calif. 92651
View of office cottage and Crystal Cove flora.
Russ Makely, resident manager in front. Note
depth of cottage and compare cluster in photos

507N-1° Tew garages are visible in background Photographer is facing northeast. Los Trancos Creek runs behind this cottage.
#G-27-6

JUN 6 1978 JUN 1 5 1979

- Douglas Miller

19/78

-77-6

CRYSTAL GOVE, CALIF.



Cottages in the northern section, Crystal Cove Near Laguna Beach, California Douglas Miller, 536 Poplar Stl, Laguna Beach 92651 This view is typical of the northern section of Crystal Cove with cottages on three levels, beach, cliffside, and top of the bluff. Direc-JUN 6 1978

JUN 1 5 1979

Historic District

tion is Northwest.

Douglas Miller

8/18/76

#A-8A-22

- Donglamiller

A FEW OF THE COTTAGES IN THE NORTHERN SECTION: NORTHWEST VIEW

8/18/76

#A-8A-22

CRYSTAL COVE, near Layna Boak CALIF.



EARLIEST PHOTO BEFORE ANY DEVELOPMENT; LOOKING NORTHWEST

Near Laguna Beach, California Unknown photographer. Photo is property of

Elizabeth A. Wood who, purportedly, named the Cove. Taken in 1926, midsummer Doug Miller, 536 Poplar St., Laguna Beach 92651 Photo appears to be taken on hill approximately

Tenting in the 1920's, Crystal Cove Historic

where cottage 22 is now located. View shows early terrain of Crystal Cove looking Northwest

District

#F-76-11

JUN 6 1978

PHOTO, PAUSENTY
Of
ELIZABETH A. WOOD

- Danylan Mille

#F-76-11



- 1. Mid to northern section of Crystal Cove
  Historic District.

  2. Near Laguna Beach, CA
  3. Photographer: Douglas Miller
  4. Date of Photo: 8/18/76
  5. Negative Filed: Douglas Miller,
  536 Poplar St., Laguna Beach, CA 92651
- 6. View of beach and some of the oceanfront hillside and Cliff Top Cottages located in the District. Photographer is facing Northwest
  7. #A-8A-23

(M-1) APR 9 1979 #42

- Jonglin Mills #A-8A-23

8/13/76



Crystal Come Hist Dist

1 & 2. Amrial view of portion of Irvine Coast, Pacific Coast Highway and Irvine lands beyond. Between Corona del Mar & Laguna Beach to the west and south and inland cities to the north. Crystal Cove Historic District on ocean front in southern portion of photo. Boarding

Stable to the west. JUN 15 1979 1979
3. Photographer: Unknown

- 4. Date of Photo: ca. 1978
- 5. Los Angeles Times, Times Mirror Square, L.A., CA 90053 atten. Ed Weegar.
- 6. View of Crystal Cove Historic District on the ocean front in southern portion of

photograph. A Boarding Stable with riding rings on west side of photograph. Photographer facing northeast.

(M-2)

APR 9 1979

# M-2



	Criptal Cove Hist. Dust. Orange Co. #44
1	& 2. Aerial view of the southern end of the Irvine Coast and of the Laguna Beach Coast and City of Laguna Beach. In the Foreground is the Crystal Cove Historic District.
3	. Photographer: Unknown, From the collection of the Irvine Company.
5	Date of Photo: ca. 1971  Negative filed: (Douglas Miller, see address under 'M-1')  Cluster of cottages in Crystal Cove in foreground, Laguna Beach in background. Photographer is facing southeast.  (M-3)  APR 9 1979
	from slide from the    LUINE COMPANY  (THEN ROBERT LAWSON)

varwaf

CIRCA 1971 peruna dy Januar Miller CRY STAL COVE

end LA GUNA BEACH, Calif.

# M-3



Criptal Cove Hist. Dist. Orange Co. #45

- 1 & 2. Aerial view of Crystal Cove portion of Irvine Coast and agricultural lands, near Laguna Beach.
- 3. Photographer: Unknown From Fairchild Collection U.C.L.A. Map Library, U.C.L.A. Negative No. 0-5059.
- 4. Date of Photo: February 17, 1937
- 5. Douglas Miller (See address under 'M-1')
- 6. Beach, cluster of Crystal Cove cottages, Tenant farmer structures no longer standing due to Japanese displacement in World War II.
- 7. J-83-6 APR 9 1979



Cryptal Cove. Hist. This shows the entire area of Crystal Cove.

The significant structure is the white building to the northwest between the highway and the northernmost Crystal Cove cottage. This building is the Japanese schoolhouse, later moved to the bluff and now occupies as a residence.

Crystal Cove Historic District. Near Laguna Beach, California photographer unknown.

Taken in the 1930's. M. Padve, 504 Arbor Street, Pasadena, Ca. 91105

Avrial view of Crystal Cove looking north.

JUN 6 1978



## Orange Co, #47

- 1 & 2. Crystal Gove Historic District near Laguna Beach CA.
- 3. Photographer: Unknown From Spence Collection, U.C.L.A. Map Library, U.C.L.A. Negative No. E-9506.
- 4. Date of Photo: May 29, 1939
  5. Douglas Miller (See address under 'M-1')
- ). Douglas Hills (See address and Hill)
- 6. Summer tenting at Crystal Cove Historic District. Pacific Coast Highway in Background with tenant farmer buildings. These were removed after displacement of Japanese in 1942.


7. J-83-8 APR 9 1979 (M-5)




Earliest buildings, Crystal Cove Historic Distr. Near Laguna Beach, California Photographer unknown. Photo from Historical Collection, First American Title Insurance Co., Santa Ana, Ca.

Ca. summer, 1927 Negative: Sharon Mitchell, 11502 Newport Ave.,

Santa Ana. Ca. 92705 Nearly every automobile in this photo is a 1926 or 1927 Model T Ford. The old Irvine Ranch road is visible in background. The only permanent structure is mid0foreground behind the covered shelter. Photographer appears to be on top of cliff at northern end of Cove facing South. #1683



Crystal Cove Historic District UN | 5 1979 Laguna Beach, California Photo by: Dr. Knox Mellon, February, 1979 Negative at P.O. Box 2390, Sacramento, CA 95811 Photo #1 Orange Co, View looking east. Cottage #13 with Cottage #22 at left rear.



Crystal Cove Historic District

Laguna Beach, California

Photo by: Aaron Gallup, February, 1979

Negative at 715 28th St. Sacramento, CA

Photo #2
View looking north from vicinity of


Cottage #13.



Crystal Cove Historic District Laguna Beach. California Photo by: Dr. Knox Mellon, February, 1979 Negative at P.O. Box 2390, Sacramento, CA 95811
Photo #3


View looking east at Cottages #19 and 16.

IN 15 1979



Laguna Beach, California Photo by: Aaron Gallup, February, 1979 Negative at 715 28th St. Sacramento, CA View looking northeast. Cottages (left Photo #4 to right) 1. 37. and 32.


Crystal Cove Historic District IN 15 19



Crystal Cove Historic District JUN 10 1313 Laguna Beach, California Photo by: Aaron Gallup, February, 1979 Negative at 715 28th St. Sacramento, CA

5-15-79

View looking northwest from Cottage #16.



Crystal Cove Historic District 5 1979 Laguna Beach, California Photo by: Dr. Knox Mellon, February, 1979 Negative at P.O. Box 2390, Sacramento, CA

Photo #6
View looking northeast at Cottages #40
and 1 in foreground, 37 and 32 in background.



JUN 1 5 1979 Crystal Cove Historic District Laguna Beach, California Photo by: Aaron Gallup, February, 1979 Negative at 715 28th St. Sacramento, CA
Photo #7
View looking east, showing 61d store and

Cottages #32, 40, 1, and 19.




Crystal Cove Historic District NN 1 5 1979 Laguna Beach, California Photo by: Dr. Knox Mellon, February, 1979 Negative at P.O. Box 2390, Sacramento, CA 95811
Photo #8
View looking northeast at abandoned 95811 store.



Crystal Cove Historic District NN | 5 1979 Laguna Beach, California Photo by: Aaron Gallup, February, 1979 Negative at 715 28th St. Sacramento, CA Photo #9
View looking north, showing Cottages #4,


31,13, and 12 at lower level, and 29, 39, and 38 on bluff.




Crystal Cove Historic District JUN | 5 1979 Laguna Beach, California Photo by: Aaron Gallup, February, 1979 Negative at 715 28th St. Sacramento, CA view looking east at cottages #4 and 31 Photo #10

5-15-79

(lower) and 38 (upper).



Crystal Cove Historic District JN | 5 1979 Laguna Beach, California Photo by: Aaron Gallup, February, 1979 Negative at 715 28th St. Sacramento, CA
Photo #11
View looking northwest along boardwalk from Cottage #31.




Crystal Cove Historic District Photo by: Aaron Gallup, February, 1979

Negative at 715 2844 2 Photo #12 View looking north showing Cottages (left to right) #11, 26, 23, 10 and 9.




Crystal Cove Historic District IN 15 1979 Laguna Beach, California Photo by: Aaron Gallup, February, 1979 Negative at 715 28th St. Sacramento, CA View looking north showing Cottages (left Photo #13 to right) #20, 25, 28, 11, 26, and 23.



Laguna Beach, California Photo by: Dr. Knox Mellon, February, 1979 Negative at P.O. Box 2390, Sacramento, CA 95811
Photo #14
View looking northeast at Cottages #26, 11, 23 and 10.

Crystal Cove Historic District 15 1979



Crystal Cove Historic District JUN | 5 1979 Laguna Beach, California Orange Orange Photo by: Aaron Gallup, February, 1979 Negative at 715 28th St. Sacramento, CA Photo #15


View looking east showing Cottages #28, 23, 11, 10, and 29 (on Bluff).



Crystal Cove Historic District JUN | 5 1979 Laguna Beach, California Photo by: Aaron Gallup, February, 1979 Negative at 715 28th St. Sacramento, CA Photo #16 v #16
View looking east showing stair walkway

and Cottages #26. 23 and 11.

ーフタ



Laguna Beach, California

Photo by: Aaron Gallup, February, 1979


Negative at 715 28th St. Sacramento, CA

Photo #17

View looking east. Architectural Detail,


Crystal Cove Historic District, JUN | 5 1979

Cottage 11.




Crystal Cove Historic District JUN | 5 1979 Laguna Beach, California () Angelia Photo by: Aaron Gallup, February, 1979 Negative at 715 28th St. Sacramento, CA Photo #18 View looking east showing Cottages #26. 28, 23, 18, 11 and 10.

5-15-79



Crystal Cove Historic District JUN 1 5 1979 Laguna Beach, California Photo by: Dr. Knox Mellon, February, 1979 Negative at P.O. Box 2390, Sacramento, CA 95811
Photo #19
View looking southeast at Cottages #26, 28, 18, 23, 11, 10, 39, 38, and 9.

5-15-79



Crystal Cove Historic District JUN | 5 1979 Laguna Beach, California Photo by: Aaron Gallup, February, 1979 Negative at 715 28th St. Sacramento, CA
Photo #20
View looking north. Cottage #25.

5-15-79



1 & 2. Crystal Cove Historic District near
Laguna Beach CA.


3. Photographer: Unknown
4. Date of Photo: Late Forties
5. Douglas Miller (see address)
6. Tenting on the beach and Historic District structures. Looking west. APR 9 1979
7. J-80-4 (M-11)

Mam Pot CARA & TEACUNA ACH.)

ppint home postener cory pie

T-80-4

CRYSTAL CONE,



4. Date of Photo: Very early Forties
5. Douglas Miller (see address) 6. Tenting on beach and cottages in Crystal Cove Historic District. Looking west. 7. J-80-2 (M-10)APR 9 1979 CRYSTAL COUS -Copied from POSTUARD 1/9/79) H. M. MAREWER, MONNE J- 80-2

1 & 2. Crystal Cove Historic District near

Laguna Beach CA.

3. Photographer: Unknown

## CRYSTAL COVE, NEAR LAGUNA BEACH, CALIFORNIA




Laguna Beach CA.

3. Photographer: Unknown
4. Early thirties
5. Douglas Miller (see address)
6. Crystal Cove with cottages Thatched for south sea movie sets. Looking west.
7. J-80-5 (M-9) #23 APR 9 1979

1 & 2. Crystal Cove Historic District near

CRYSTAL COVE, GALIF.
COPKER for POSTCALD DISTRIBUTED EX


#J-80-5



1 & 2. Crystal Cove Historic District near Laguna Beach CA. DRANGE County
3. Photographer: Douglas Miller 15 1979 4. Date of Photo: 4/10/78 5. Douglas Miller (see address) # 24 6. Houses Nos. 8,7,3,31, and 4. 7. 38893



1 & 2. Crystal Cove Historic District near Laguna Beach, CA. (OR A NAE 3. Photographer: Douglas Miller 4. Date of Photo: 12/12/76 5. Douglas Miller (See address under 'M-1')
6. Photographer is facing southest 7. 35701 APR 9



& 2. Crystal Cove Historic District near Laguna Beach CA.
 Photographer: Douglas Miller
 12/12/76
 Negative Filed: Douglas Miller (see Address
 Photographer is facing east looking toward Crystal Cove.
 36700

APR 9 1979

Jonylon Mills

CFYSTAL COVE 12/12/76

M-C