


1) Northern Arizona Normal School. north entrance 2) Northern Arizona University 3) Photo by: Steve Chambers 4) June 15, 1985 5) Negative at Box 4132, NAU, Flagstaff, Arizona 86011 6) Facing southwest 7) Photo Number 1



1) Northern Arizona Normal School, McMullen Circle 2) Northern Arizona University 3) Photo by: Steve Chambers 4) June 22, 1985 5) Negative at Box 4132, NAU, Flagstaff, Arizona 86011 6) Facing southeast 7) Photo Number 2



1) Northern Arizona Normal School, Twin Spires, Old Main 2) Northern Arizona University 3) Photo by Steve Chambers 4) June 15, 1985 5) Negative at Box 4132, NAU, Flagstaff, Arizona 86011 6) Facing southwest 7) Photo Number 3




1) Northern Arizona Normal School. Sandstone dormers, Old Main 2) Northern Arizona University 3) Photo by Steve Chambers 4) June 22, 1985 5) Negative at Box 4132, NAU, Flagstaff, Arizona 86011 6) Facing southeast 7) Photo Number 4




1) Northern Arizona Normal School. Sanstone exterior w/ beaded mortar joints, Morton Hall 2) Northern Arizona University 3) Photo by: Steve Chambers 4) June 22, 1985 5) Negative at Box 4132, NAU, Flagstaff, Arizona 86011 6) Facing south 7) Photo number 5




1) Northern Arizona Normal School, Morton Hall Entry 2) Northern Arizona University 3) Photo by: Steve Chambers 4) June 22, 1985 5) Negative at Box 4132, NAU, Flagstaff, Arizona 86011 6) Facing east 7) Photo Number 6



1) Northern Arizona Normal School. Stone walkway from Morton Hall 2) Northern Arizona University 3) Photo by: Steve Chambers 4) June 29, 1985 5) Negative at Box 4132, NAU, Flagstaff, Arizona 86011 6) Facing southeast 7) Photo Number 7



1) Northern Arizona Normal School. Gammage Library architrave 2) Northern Arizona University 3) Photo by: Mike Slinker 4) April 1985 5) Negative at NAU News & Publications. Flagstaff, Arizona 86011 6) Facing west 7) Photo Number 8



1) Northern Arizona Normal School. North Hall entrance 2) Northern Arizona University 3) Photo by: Steve Chambers 4) June 7, 1985 5) Negative at Box 4132, NAU, Flagstaff, Arizona 86011 6) Facing southeast 7) Photo Number 9



1) Northern Arizona Normal School. Rock wall along Dupont Avenue 2) Northern Arizona University 3) Photo by: Steve Chambers 4) June 7, 1985 5) Negative at Box 4132, NAU, Flagstaff, Arizona 86011 6) Facing west 7) Photo Number 10

		THO I CITE
HISTORIC PROPERTY NAME		
Northern Arizona Normal	Scho	ool
COMMON PROPERTY NAME		
Old Main		
PROPERTY LOCATION-STREET		
Northern Arizona Univer		
CITY, TOWN/VICINITY OF Flagstaff, Arizona	ASSES: 103-0	SOR'S PARCEL NO. 5-002
OWNER OF PROPERTY		PHONE
Arizona Board of Regen	ts	255-4082
STREET & NO./P.O. BOX 1535 West Jefferson		Section 1
CITY, TOWN STATE Phoenix, Arizona 85007		ZIP
FORM PREPARED BY Steve Chambers		99758/85
STREET & NO./P.O. BOX Box 4132, NAU		PHONE 523-2708
CITY, TOWN Flagstaff, Arizona 8601	.1	ZIP
PHOTO BY		DATE
Steve Chambers June, 1985		
VIEW		
Looking Southwest		
HISTORIC USE		
Classrooms, Offices		
PRESENT USE Classrooms, Offices		ACREAGE
ARCHITECT/BUILDER Brown & Fisher, Los A	ngeles	s California

CONSTRUCTION/MODIFICATION DATES 1894-1899/1912,1944,1952,1959,1961,1976 COUNTY INVENTORY NO.
Coconino Building 1

QUAD/COUNTY MAP



PHYSICAL DESCRIPTION

Old Main is an asymmetrical two story and basement structure constructed of locally quarried sandstone. The rustic appearance of Old Main is achieved by the use of coursed ashlar blocks of sandstone and is characteristic of Richardsonian Romanesque architecture. The main facade of the "T" shaped structure faces northward with two octagonal turrets flanking the main entry. A semi-circular wooden arch frames the main entry doors. Tower attic windows also have semicircular arches. A Neo-Classical dentil motif follows around the base of the tower roofs and the cross bar above the entry doorway. Flush wall third story attic dormers and a hipped roof are covered with a standing seam metal roof. Windows are discrete with flat lintels and are of one over one double hung design with fixed transoms on the main level. Old Main has not had any major exterior modifications except for a new eave and gutter system. The interior has undergone several modifications. Old Main's front rooms were remodeled in 1944, and the interior was converted to a dormitory in 1961. In 1984, Old Main was converted to its original use as a classroom and office space, with minimal alteration. Much of the original fabric remains, including the pressed metal ceilings in several rooms, several cast iron columns, wooden floors and wainscotting.

Old Main was the first building on the campus of the Northern Arizona Normal School. It was the center of instruction on campus throughout the period of significance, housing a variety of academic departments. Along with time spent in classrooms, the students devoted considerable time to study in Old Main's library until the Gammage Library was completed in 1930. For nearly ninety years the building has been in continuous service, and during this period has also assumed the recognized role as a symbol of the institution.

The structure set the standard for campus sandstone architecture for over forty years. The masonry treatment given Old Main was duplicated by skilled craftsman in six other district buildings. Old Main was the only district building constructed before 1900, and the only one of Richardsonian Romanesque style. Old Main is the preeminent example of its style in northern Arizona. It, like the remaining district structures, clearly characterizes the period in which it was constructed.

SOURCES OF ABOVE INFORMATION/BIBLIOGRAPHY See Bibliography, item 9.

See Bibliography, Item 9


Township 21 North, Range 7 East, Section 21, NW1 of the NE1

GEOGRAPHICAL DATA/LEGAL DESCRIPTION/VERBAL BOUNDARY DESCRIPTION

GENERAL COMMENTS/FUTURE PLANS FOR PROPERTY
Old Main is currently used as offices and classrooms. Future plans include restoration of the structure.

HISTORIC PROPERTY NAME			
Morton Hall			
COMMON PROPERTY NAME			
Morton Hall			
PROPERTY LOCATION-STREET	& NO.		
McMullen Circle, NAU		4	
CITY, TOWN/VICINITY OF		SOR'S PARCEL NO.	
Flagstaff, Arizona	103-2	35-001	
OWNER OF PROPERTY Arizona Board of Regen	at c	PHONE 255-4082	
	115	233 4002	
STREET & NO./P.O. BOX 1535 West Jefferson			
CITY, TOWN STATE Phoenix, Arizona 8500	7	ZIP	
FORM PREPARED BY DATE			
Nancy Hoffman & Steve Chambers 10/18/85			
STREET & NO./P.O. BOX Box 4132, NAU		PHONE 523-2708	
CITY, TOWN STATE Flagstaff, Arizona 860	11	ZIP	
РНОТО ВУ		DATE	
Steve Chambers		June, 1985	
VIEW			
Looking East			
HISTORIC USE			
Dormitory			
PRESENT USE		ACREAGE	
Dormitory			
ARCHITECT/BUILDER Lester Byron/Joseph Schloser			
CONSTRUCTION/MODIFICATIO 1914/1927, 1954	N DATE	S	

COUNTY INVENTORY NO.
Coconino Building 2
QUAD/COUNTY MAP



PHYSICAL DESCRIPTION

Morton Hall is a symmetrical three bay two story quarried sandstone building with a partial basement. Bearing walls are coursed ashlar with narrow beaded mortar joints. The entry features a parapeted portico with a round arch, original light standards, and small rectangular apertures. A gabled roof was added in 1927. The interior is divided into residence rooms with a small parlour and main lobby in front. Original characteristics still exist, including the floor plan, French doors, wooden newell posts, trim and transoms.

STATEMENT OF SIGNIFICANCE/HISTORY

The building was named for Mary Morton, one of the teachers for the first summer session taught in 1908. She later married a former school board member and they continued to be strong supporters of the school. The fifth building constructed on campus, Morton Hall was used as a dormitory and still is today.

Morton Hall contributes to the district from by virtue of its use of sandstone construction which followed the masonry characteristics of Old Main. It also evidences the transition of architectural styles on campus away from nineteenth century tastes. The structure incorporated a Georgian Revival plan and was the first of other district buildings with a more classical orientation. Morton Hall is also significant for its seventy-one year history as a residence hall for the institution. The building contains considerable integrity, and is an important contributor within the district.

SOURCES OF ABOVE INFORMATION/BIBLIOGRAPHY

See Bibliography, item 9.

GEOGRAPHICAL DATA/LEGAL DESCRIPTION/VERBAL BOUNDARY DESCRIPTION

R7E, T21N, NE¹. Located on the northeast end of the Northern Arizona University campus, facing west on McMullen circle and serves as the west side of what is known as the North Quad.

GENERAL COMMENTS/FUTURE PLANS FOR PROPERTY

Coconino
OUAD/COUNTY MAP

•			
HISTORIC PROPERTY NAME			COUNTY
Rabbitt Hall			Cocon
COMMON PROPERTY NAME			QUAD/CO
Campbell Hall			
PROPERTY LOCATION-STREET	& NO.		
Humphreys St., NAU		4	
CITY, TOWN/VICINITY OF		SOR'S PARCEL NO	
Flagstaff, Arizona	103-2	35-001	
OWNER OF PROPERTY	-4-	PHONE 255-4082	
Arizona Board of Regen	its	233-4002	
STREET & NO./P.O. BOX 1535 West Jefferson			
CITY, TOWN STATE		ZIP	
Phoenix, Arizona 8500	6	217	114 67
		DATE	di
FORM PREPARED BY Steve Chambers & Nan	cy Hof	fman 10/18/85	
STREET & NO./P.O. BOX		PHONE	8
Box 4132, NAU		523-2708	例如
CITY, TOWN STATE Flagstaff, Arizona 860	. 7 7	ZIP	
Flagstaff, Arizona 860	111		
РНОТО ВУ		DATE	5
Steve Chambers		June, 1985	
VIEW			
Looking West			
HISTORIC USE			
Dormitory		LACREAGE	1
TRESENT USE			
Dormitory			
ARCHITECT/BUILDER			9)1
J.O.Craig CONSTRUCTION/MODIFICATIO	N DATE	e	
1916/1931, 1950, 1966	N DATE	3	3



INVENTORY NO. Building 3

PHYSICAL DESCRIPTION

Campbell Hall is a symmetrical, three bay, two story building of rough faced random ashlar sandstone masonry. Joints are neatly tooled with "V" grooves. Articulating a Colonial Revival format, the projecting portico features a pediment with oval window, four large wooden Tuscan columns and two concrete pilasters. The raised porch has a concrete deck and steps. Original sandstone sidewalls along the steps remain. The roof is hipped and covered with asphalt shingles. The pediment soffit is finished with beaded tongue and groove sheathing. The entry door opening is located between the pilasters and is arched with cut stone blocks. Above the entry, the French doors on the balcony remain, but a cast iron railing has been removed. The interior still retains such original features as floor plan, doors, moldings, transoms, and balustrades. Hallway ceilings have been lowered and the original six over six windows have been replaced by units resembling the original, but the building still has most of its historic architectural integrity.

STATEMENT OF SIGNIFICANCE/HISTORY This building was constructed in

This building was constructed in 1916 and has always been used as a residence hall. A connecting annex between Campbell and Morton Hall was constructed in 1931. The dormitory was originally named after George Babbitt, and later became named for State Senator Hugh Campbell. For nearly seven decades, Campbell Hall has been among the student's favorite living quarters and has served for a number of years as the women's honor hall.

The building contributes to the district through its sandstone construction, and as an example of the Colonial Revival style.

See	Bibliography,	item	9.	

GENERAL COMMENTS/FUTURE PLANS FOR PROPERTY

SOURCES OF ABOVE INFORMATION/BIBLIOGRAPHY

GEOGRAPHICAL DATA/LEGAL DESCRIPTION/VERBAL BOUNDARY DESCRIPTION

R7E, T21N, S21, NE½. Located on the northeast end of the Northern Arizona
University campus, facing east onto Humphreys Street. It forms the east side of
the North Quad.

HISTORIC PROPERTY NAME			
Ashurst Auditorium			
COMMON PROPERTY NAME			
Ashurst Music Hall			
Ashurst Music Hall PROPERTY LOCATION-STREET	& NO.		
Northern Arizona Unive	rsity		
CITY, TOWN/VICINITY OF	ASSES	SOR'S	PARCEL NO.
Flagstaff, Arizona OWNER OF PROPERTY	103-0	5-002	
OWNER OF PROPERTY		PHONE	
Arizona Board of Reger	nts	255	-4082
STREET & NO./P.O. BOX			
1535 West Jefferson) +
CITY, TOWN STATE		Z	IP.
Phoenix, Arizona 8600	7		
FORM PREPARED BY DATE			
C. A. Hoffman & Anne McKibbon 10/18/85			
STREET & NO./P.O. BOX		PHONE	
Box 15200, NAU		52	3-3180
CITY, TOWN STATE		Z	IP.
Flagstaff, Arizona 860	11		
РНОТО ВУ		DA	TE
Steve Chambers		-bc	+ 1985
VIEW			
Looking Southeast			
HISTORIC USE			
Auditorium			
PRESENT USE		AC	REAGE
Music Department Auditorium			
ARCHITECT/BUILDER			
Dan L. Hogan			
CONSTRUCTION/MODIFICATIO	N DATE	S	
1918 - 1920/1952, 1954			

COUNTY INVENTORY NO.
Coconino Building 4
QUAD/COUNTY MAP



PHYSICAL DESCRIPTION

Ashurst Auditorium is a large, rectangular three story building constructed of locally quarried red sandstone. Exterior walls are in a coursed ashlar pattern with tooled and beaded mortar joints. There is a beltcourse of stone around the west and north walls that divides the first and second floor, and a water table around the western and northern walls immediately below the first floor windows. The upper two stories have eleven full length windows on each side; these windows have been partially or totally blocked with red brick. Two have been blocked with the same stone as the original construction. Doors have been installed for access to the second floor. Concrete stairs to these doors were built, one around the southwest corner and one on the west end of the north side. A large window with a Roman keystone arch spans both upper stories on the west side. Two windows on either side of the hallway that connects Ashurst with Old Main have Roman keystoned arches also. The roof is hipped and covered by standing seam metal. The eaves and the frieze are undecorated save for some simple molding. A marble plaque is located on the northwest corner facing north and is inscribed "Ashurst Auditorium 1918". The window sills built from solid blocks of stone. Below the watertable, the stone is different, being a white sandstone. In 1952, the second floor auditorium was converted into a music hall. Inside, the perimeter of the hall was converted into practice rooms, leaving a smaller auditorium in the center. Ashurst Auditorium continued Old Main's sandstone construction and masonry treatment, and from a short distance both structures appear to be one entity constructed at the same time.

STATEMENT OF SIGNIFICANCE/HISTORY

The significance of Ashurst Auditorium is that it was the first auditorium and gathering place for the Northern Arizona Normal School when it was completed in 1920. Prior to this time the school used the Orpheum Theater in downtown Flagstaff for large gatherings, dances, and graduation ceremonies. Such noted figures as Carl Sandburg spoke here during the 1930s. At a special assembly held at Ashurst Auditorium in April 1930, Dr. C. O. Lampland, director of the Lowell Observatory, announced the discovery of the planet Pluto.

The building is also significant as it continued the campus theme of sandstone construction. Ashurst Auditorium is a sensitive complement to its adjoining structure. Old Main.

SOURCES OF ABOVE INFORMATION/BIBLIOGRAPHY

See Bibliography, item 9.

GEOGRAPHICAL DATA/LEGAL DESCRIPTION/VERBAL BOUNDARY DESCRIPTION

Township 21 North, Range 7 East, Section 21, NE¹ of the NW¹. Ashurst Auditorium is located on the east side of Tormey Drive and the south side of McClellan Circle on the North Campus of Northern Arizona University in Flagstaff, Arizona.

GENERAL COMMENTS/FUTURE PLANS FOR PROPERTY

Ashurst Auditorium is in good shape, there is some erosion of some of the stones in areas where moisture collects. Today, most of its use is by the Music Department who regularly hold recitals and by the music students who use its practice rooms. The first floor is used for offices. Institutional plans are to restore the building within two years.

HISTORIC PROPERTY NAME			
Training School, Student Personnel Bldg.			
COMMON PROPERTY NAME			
Blome Building			
PROPERTY LOCATION-STREET & NO.			
Tormey Drive, NAU			•
CITY, TOWN/VICINITY OF			ARCEL NO.
Flagstaff, Arizona	103-0		
OWNER OF PROPERTY		PHONE	1002
Arizona Board of Reger	nts	255-4	1082
STREET & NO./P.O. BOX			
1535 West Jefferson			
CITY, TOWN STATE Phoenix, Arizona 8500		ZI	P
	(
FORM PREPARED BY		PAT	E 18/85
Steve Chambers			
STREET & NO./P.O. BOX		PHONE 523-	2708
Box 4132, NAU		545	2100
CITY, TOWN STATE Flagstaff, Arizona 860	0.1	ZI	P
	O.T.		
РНОТО ВУ		DAT	
Steve Chambers		June	e, 1985
VIEW			
Northwest			
HISTORIC USE			
Training School			
PRESENT USE		ACR	EAGE
Administration			
ARCHITECT/BUILDER			
Edwards, Wildley & Dixon			
CONSTRUCTION/MODIFICATION DATES			
1919 & 1920/1935, 1982			

COUNTY INVENTORY NO.
Coconino Building 5
QUAD/COUNTY MAP




PHYSICAL DESCRIPTION


The Blome Building is a symmetrical, three bay, two story sandstone structure with a medium sloped standing seam metal hip roof over a rectangular plan. The masonry is rough-cut and laid in a random ashlar pattern with beaded mortar joints. The building's Neo-Classical styling features a Greek Revival portico with a large pediment supported by four Tuscan columns and four pilasters. Windows, recently replaced, are discrete and grouped in twos or fours. The interior was remodeled in 1982, and several original windows and door areas filled in since 1935 were opened.

STATEMENT OF SIGNIFICANCE/HISTORY			
The Blome Building served a central of Northern Arizona Normal School. elementary education practiced their original site of the first school in F in this use until the 1950's when it housed a variety of services for uncontributes to the district because on the campus. The structure still architectural qualities and is an impostyle architecture.	It was in this but student teaching. lagstaff founded in became the Studen iversity students. it continued the the retains its primary	This location This location 1883. The b t Personnel B The Blome Bu eme of sandsto y exterior hist	n had been the building remained uilding which uilding also one construction toric
	200 - 12		
SOURCES OF ABOVE INFORMATION/BIBLIOGR	RAPHY		
G DU 1 1 1 1 0			
See Bibliography, item 9.			
the state of the s	VEDDAL - DOWNDARY - DEC	COLOTION	
GEOGRAPHICAL DATA/LEGAL DESCRIPTION/	VERBAL BOUNDARY DESC	LRIPTION	
Township 21 North, Range 7 East,	Section 21, NW o	f the NE_{4} .	

GENERAL COMMENTS/FUTURE PLANS FOR PROPERTY

HISTORIC PROPERTY NAME			
Gammage Library/Administration Building			
COMMON PROPERTY NAME			
Administration Building			
PROPERTY LOCATION-STREET & NO.			
Tormey Drive, NAU	•		
CITY, TOWN/VICINITY OF ASSES	SOR'S PARCEL NO		
	5-002		
OWNER OF PROPERTY	PHONE		
Arizona Board of Regents	255-4082		
STREET & NO./P.O. BOX			
1535 West Jefferson			
CITY, TOWN STATE	ZIP		
Phoenix, Arizona 85007			
FORM PREPARED BY DATE			
Nancy Hoffman & Steve Chambers 10/18/85			
STREET & NO./P.O. BOX	PHONE 523-2708		
Box 4132, NAU	l		
CITY,TOWN STATE Flagstaff, Arizona 86011	ZIP		
РНОТО ВУ	DATE		
Steve Chambers	June. 1985		
VIEW			
Looking Southwest			
HISTORIC USE			
Library, Administration			
PRESENT USE	ACREAGE		
Administration			
ARCHITECT/BUILDER			
Fitzhugh & Byron			
CONSTRUCTION/MODIFICATION DATE 1930/1958	S		





PHYSICAL DESCRIPTION

Gammage Library is a three bay two story building with a rectangular plan and an Italian Renaissance Revival Style entry. The building is topped by a hipped roof with bracketed boxed eaves. It is Georgian Revival in massing, with exterior walls of coursed ashlar sandstone with cast stone quoins, and original accordian aluminum casement windows. The building features a central bay featuring a two story, round arched, art stone frontispiece. The border of the frontispiece is articulated with foliated scrollwork and topped by a small anthemion. The first floor entry is a jack arched opening with a horizontal keystone. Above this, "Gammage Library" is deeply inscribed in two art stone blocks. The second floor opening consists of two round arched multi-light windows with textured colored glass and original aluminum sash. The textured windows are divided and framed by Corinthian pilasters. An art stone tablet depicting an open book is positioned midway between the top of the frontispeice and the ridge of the pediment located above.

Gammage has had some interior modifications but many original characteristics remain such as an Italian Renaissance Revival staircase, marbleized columns, wood wainscotting, scored plaster walls, and coffered ceiling in the library room. In 1958, a northern addition was constructed. The addition is compatible with the Library in overall height, construction material, roof form, and type of exterior windows.

STATEMENT OF SIGNIFICANCE/HISTORY Gammage Library was dedicated on Sunday, December 14, 1930 in the reading room,

presided over by Dr. Harold S. Colton, director of the Museum of Northern Students and faculty assisted in moving books from the old library in Old Main to the new facility, which was named after Grady Gammage, President of the Northern Arizona State Teacher's College from 1926 to 1933. Under the direction of President J. Lawrence Walkup, the Administration addition was constructed in 1958. A sandstone veneer over concrete block was used to make the addition compatible with Gammage. The architectural integrity of the historic building has been maintained with the excellent quality of design which went into the addition construction. Gammage Library is a contributor to the district because of its

historic functions as a library and administrative center for the campus. structure also contributes to the major themes of sandstone construction and the stylistic evolution of the campus.

See Bibliography, item 9.

SOURCES OF ABOVE INFORMATION/BIBLIOGRAPHY

GENERAL COMMENTS/FUTURE PLANS FOR PROPERTY

GEOGRAPHICAL DATA/LEGAL DESCRIPTION/VERBAL BOUNDARY DESCRIPTION

This building lies on a part of a parcel of 40.92 acres acquired by the school as a gift from the people of Flagstaff on July 9, 1894, being a part of the S_2^1 of the NE4 of Sec 21. T21N. Flagstaff West 7.5 Quadrangle.

HISTORIC PROPERTY NAME			٦
North Hall		0.191.7	
COMMON PROPERTY NAME			
North Hall PROPERTY LOCATION-STREET		1 559VII	4
PROPERTY LOCATION-STREET	& NO.		
Dupont Avenue, NAU		7.7.7.	
CITY, TOWN/VICINITY OF		SOR'S PARCEL N	어
Flagstaff, Arizona	103-2	35-001	4
OWNER OF PROPERTY		PHONE	
Arizona Board of Reger	nts	255-4082	4
STREET & NO./P.O. BOX			
1535 West Jefferson		710	\dashv
CITY, TOWN STATE		ZIP	
Phoenix, Arizona 85007			
FORM PREPARED BY Nancy Hoffman & Steve Chambers 10/18/85			
STREET & NO./P.O. BOX PHONE			ᅥ
Box 4132, NAU		523-2708	- 1
CITY TOWN STATE		ZIP	٦
Flagstaff, Arizona 860	11	211	
РНОТО ВУ		DATE	
Steve Chambers		June, 1985	
VIEW			
Looking Southwest			
Looking Southwest HISTORIC USE			
Dormitory/Dining Hall			
PRESENT USE ACREAGE			
Dormitory			
ARCHITECT/BUILDER			
Lescher-Mahoney/Woma	ck Co	nstruction Co.	,
CONSTRUCTION/MODIFICATION	N DATE	S	
1935/1954			

COUNTY INVENTORY NO.

Coconino Building 7

QUAD/COUNTY MAP



PHYSICAL DESCRIPTION

North Hall is a symmetrical, three bay, two story and basement structure abutting Morton and Campbell Halls on the north ends. It is built of ashlar sandstone blocks laid in random courses. North Hall finished the quadrangle of sandstone dormitories, originating with the construction of Morton Hall twenty-one years earlier. The south wall is brick with stucco finish. The stucco is scored and painted to resemble coursed ashlar blocks. The Jeffersonian frontispiece consists of a wide pediment with a central oval window supported by four pairs of cast stone Tuscan pilasters. This feature complements its overall Georgian Revival format. The interior has a horse shoe shaped lounge looking into the inner quadrangle area, and a large wooden paneled fireplace. The remainder of the building is divided into residence area. The building originally had a dining hall which was removed in 1954. In 1985, the windows were replaced with units resembling the original. The exterior historic architectural integrity of the building remains substantially intact.

STATEMENT OF SIGNIFICANCE/HISTORY

North Hall provided a focal point for college residence life. Family style dinners were served in the dining room, and a large lounge with a fireplace provided a meeting place for the men and women who lived in Campbell and Morton respectively during the 1930's. The lobby also served as a music rental hall. North Hall contributes to the district due to its primary material of construction and its stylistic qualities which are based in Jeffersonian Classicism.

145-4082

SOURCES OF ABOVE INFORMATION/BIBLIOGRAPHY

See Bibliography, item 9.

GEOGRAPHICAL DATA/LEGAL DESCRIPTION/VERBAL BOUNDARY DESCRIPTION

R7E, T21N, NE¹. Located on the northeast end of the Northern Arizona University campus, facing north onto Dupont Avenue. It forms the north side of the North Quad.

GENERAL COMMENTS/FUTURE PLANS FOR PROPERTY

Coconino

HISTORIC PROPERTY NAME COUNTY University Union COMMON PROPERTY NAME OUAD/COUNTY MAP University Union PROPERTY LOCATION-STREET & NO. Dupont Street, NAU CITY, TOWN/VICINITY OF ASSESSOR'S PARCEL NO Flagstaff, Arizona 103-05-002 OWNER OF PROPERTY PHONE 255-4082 Arizona Board of Regents STREET & NO./P.O. BOX 1535 West Jefferson CITY, TOWN Phoenix, Arizona 85007 ZIP FORM PREPARED BY ORM PREPARED BY Steve Chambers & Nancy Hoffman 10/18/85 STREET & NO./P.O. BOX PHONE 523-2708 Box 4132, NAU CITY, TOWN STATE Flagstaff, Arizona 86011 ZIP PHOTO BY DATE June, 1985 Steve Chambers VIEW Southeast HISTORIC USE Student Union ACREAGE PRESENT USE Student Union ARCHITECT/BUILDER Lescher & Mahoney/J.R. Porter Constr. Co CONSTRUCTION/MODIFICATION DATES



INVENTORY NO. Building 8

PHYSICAL DESCRIPTION

The University Union is built from structural steel with brick veneer. It is "U" shaped in plan and topped with a medium sloped, gabled and hipped roofs. The building is a center for student activity including student government offices, two dining areas, a large lobby/study area, and an auditorium. Wrightian interior features are present in the wide use of wooden veneers and geometric moldings. The location, brick color and arched form design, makes the building generally compatible with the rest of the district.

This building is a non-contributor. Ho groups in the late 1940s and early 1950 of this building. Since the Union's constudent activity and has for many year speakers, concerts, and other campus	ds raised much of the mpletion in 1952, it is been a university	he money for construction has been the hub of
		1 1 1 1 1 1 1 1 1 1 1 1 1 1 1 1 1 1 1
	11.314.4777	
	77 7 7 7 1 1 1 1 1 1 1 1 1 1 1 1 1 1 1	. e e e e e e e e e e e e e e e e e e e
GEOGRAPHICAL DATA/LEGAL DESCRIPTION/VERB R7E, T21N, Sec 21, NW1. This buildinorthernmost end of the Northern Aris	ing is located on Du	pont Street at the
GENERAL COMMENTS/FUTURE PLANS FOR PROPER	TY	

HISTORIC PROPERTY NAME				
Herrington House				
COMMON PROPERTY NAME President's Cottage	.1			
PROPERTY LOCATION-STREET & NO. Northern Arizona University				
CITY, TOWN/VICINITY OF 103-05	SOR'S PARCEL NO.			
OWNER OF PROPERTY	PHONE			
Arizona Board of Regents	255-4082			
STREET & NO./P.O. BOX	in the state of the state of			
1535 West Jefferson				
CITY, TOWN STATE	ZIP			
Phoenix, Arizona 85007	•			
FORM PREPARED BY DATE				
Steve Chambers/Bill Perreault 10/18/85				
STREET & NO./P.O. BOX	PHONE			
Box 4132, NAU	532-2708			
CITY, TOWN STATE Flagstaff, Arizona 86011	ZIP			
РНОТО ВУ	DATE			
Steve Chambers	June, 1985			
VIEW				
Southeast				
HISTORIC USE				
Residence				
PRESENT USE	ACREAGE			
Offices				
ARCHITECT/BUILDER				

CONSTRUCTION/MODIFICATION DATES Dormers
Built ca. 1904 Moved ca. 1921 added 1935

COUNTY Coconino INVENTORY NO.

OUAD/COUNTY MAP



PHYSICAL DESCRIPTION

The Herrington House is a one and a half story frame structure with a stone foundation situated south of Ashurst Auditorium. The structure was built as a Queen Anne cottage, but was remodeled into a bungalow after being moved to its current location in 1921. The house features a medium-sloped gable (west) and hipped (east) roof with open eaves, and wood shingle wall sheathing. Original clapboard siding is visisble in places under the shingle siding. An exposed rock chimney was also added in the 1921 remodeling. A gable dormer sleeping porch on the rear facade, along with two smaller gable dormers on the north and south facades, were built in 1935. Addition of the dormers further enhanced the Bungalow appearance of the house. The President's House is essentially intact from the 1935 remodeling although it has not been well maintained.

STATEMENT OF SIGNIFICANCE/HISTORY The Herrington House is significant for its use as the president's residence for

campus. It is most closely associated with President Lynn McMullen, who in 1921 directly oversaw, and provided the majority of the labor for moving the structure to the south of Ashurst Auditorium and remodeling the Queen Anne Cottage into a Bungalow.

The residence is the sole district contributor not constructed of sandstone, but is significant for its blend of turn-of-the-century territorial architecture with samplementary modifications of later historic of later historic styling. With the 192

thirty-seven years, after being acquired in 1919 along with parcels adjacent to the

The residence is the sole district contributor not constructed of sandstone, but is significant for its blend of turn-of-the-century territorial architecture with complementary modifications of later historic of later historic styling. With the 192 and 1935 remodelings, the Herrington House became more suitable to the housing needs of the institutional head. Its proximity to the other district contributors amply exhibits the districts' character as a close-knit academic community.

Northern Arizona University in Flagstaff Arizona.

GENERAL COMMENTS/FUTURE PLANS FOR PROPERTY

SOURCES OF ABOVE INFORMATION/BIBLIOGRAPHY

See Bibliography, item 9.

GEOGRAPHICAL DATA/LEGAL DESCRIPTION/VERBAL BOUNDARY DESCRIPTION

Structural deterioration is evident in the roof and floor systems, as well as some deterioration of the bearing walls. Institutional plans may include moving the structural elsewhere or possible demolition.

Township 21 North, Range 7, Section 21, NE¹. The Herrington House is located directly south of Ashurst Auditorium along Tormey Drive on the North Campus of