United States Department of the Interior National Park Service

National Register of Historic Places Inventory—Nomination Form

See instructions in *How to Complete National Register Forms* Type all entries—complete applicable sections

1. Name

historic	Ozmer House			
and or common	Same	a sector sector		in and second
2. Loca	ation	and start and starts		
street & number	Highway 82 By pas	ss, Southern Arkansa	s University Farm <u>N</u>	Anot for publication
city, town Mag	nolia	X vicinity of		
state Ark	cansas cod	le 03 county	Columbia	code 027
3. Clas	sification			Strength States in the
Category district _X building(s) structure site object	Ownership _X_public private both Public Acquisition in process being considered N/A	Status occupied _X unoccupied _X work in progress Accessible _X yes: restricted yes: unrestricted no	Present Use _X_ agriculture commercial _X_ educational entertainment government industrial military	X museum X park private residence religious scientific transportation other:
street & number				
city, town	Magnolia	vicinity of	state	Arkansas /71753
5. Loca	ation of Leg	al Descripti	on	
courthouse, regi	istry of deeds, etc. Colu	umbia County Courtho	ouse	
street & number				State State
city, town	Magnolia	and have been	state	Arkansas 71753
6. Rep	resentation	in Existing	Surveys	ina na nue cu
title Arkansas	Inventory	has this pro	operty been determined elig	gible? X yes no
date 3/31/77	inventory			
	Ankanca	s Historic Preservat		e county local
depository for s		s mistoric preservat		Automatica 70001
city, town Lit	ttle Rock		state	Arkansas 72201

OMB No. 1024-0018 Expires 10-31-87

received OCT | 6 1986

NOV 20 1986

date entered

For NPS use only

7. Description

Condition

Condition		Check one
excellent	deteriorated	X altered
	ruins	altered
fair	unexposed	

Check one original site date 6/17/82 moved

Describe the present and original (if known) physical appearance

SUMMARY

Built in 1883, the Ozmer House is an unusually well-crafted dogtrot cabin with an ell addition. The house is situated by a pond and amongst large trees all of which create a picturesque setting for this significant vernacular structure. Although the Ozmer House was moved because of commercial and residential encroachment, Southern Arkansas University (SAU) has excercised great care in restoring the structure to its original specifications, and its new setting at the SAU farm is only one half-mile from its original location. The Ozmer House, now safe from destruction, is common in plan but distinguished for its craftsmanship and details, such as the hand-planed cypress lumber, vertical interior and exterior board-and-battens and gambrel ceilings, and is a handsome example of a common type of housing built by farmers and settlers in the mid-upland south.

ELABORATION

The Ozmer House, separated from U. S. Highway 82 by-pass by a fence and a sizeable field, is oriented towards the north and is surrounded by large trees, a spring at the rear and a pond on the southwest. An unobtrusive farm lane connects the property with other SAU structures which are not visible from the Ozmer House. The structure rests on brick piers and the side gabled roofs, ending in return cornices, are covered with cedar shingles. The house is of box construction with vertical board-an-batten on the exterior as well as the interior. All walls are one board thick and all windows are four-over-four double-hung sash. The facade possesses a broad front porch with a shed roof supported by chamfered posts. Symmetrically-placed windows lie on either side of the breezeway in the original front rooms.

East and west elevations possess centered brick chimneys flanked by a window on either side. Two rooms, with a shed roof and a window on each outside wall, were added enclosing both east and west ends of the back porch.

Soon after Mr. Ozmer built the dogtrot he constructed a two-room ell addition that extends from the southwest side of the dogtrot. The two rooms each have one door on the east wall and are fronted by a porch with a shed roof.

In plan the structure consists of six rooms: two on the original dogtrot, two enclosing east and west ends of the back porch and two in the ell addition. All interior walls are finished with wide baseboards and battens; wooden floors are in excellent condition. Although the roofs are gable the structure's ceilings are gambrel and consist of handplaned wood.

Only the original pine mantel exists, but a meticulously crafted replica of the original has been produced to replace it. Walls and floors have never been covered with material of any sort and are in remarkable condition.

8. Significance

1600–1699 1700–1799 X_ 1800–1899	archeology-historic	conservation economics	Iandscape architectur Iaw Iterature Iterature military music t philosophy politics/government	e religion science sculpture social/ humanitarian theater transportation other (specify)
Specific dates	1883	Builder/Architect Unk	nown	Contraction of the

Statement of Significance (in one paragraph)

SUMMARY

Architecturally significant for its excellent craftsmanship and as a representative of the homes built by farm families in south Arkansas, the Ozmer House was built in 1883 approximately two miles northeast of the courthouse square in Magnolia, Columbia County. Originally located in a rural, farming area, the structure is a dog-trot with a kitchen ell. The one-story house is of box-construction with board-and-battens both exterior and interior. The interior also possesses an unusual gambrel ceiling and handmade pine mantels. Typical in plan but exceptional in craftsmanship, the Ozmer House is a well-preserved representative of Columbia County's agricultural and architectural heritage.

ELABORATION

A family of yeoman farmers, the Ozmers migrated to Columbia County in 1860 from Georgia by way of Alabama. Henry Ozmer, builder of the house, was born in Georgia. He married Virginia Faulk of Athens, Louisiana in 1873 and they lived in a log house close to where they would later build the board-and-batten structure. The Ozmer family helped establish a short-lived Presbyterian Church, and were among the founders of Greers Chapel Church.

Surrounded by other family farms at its original location, the Ozmer House was built as a result of the area's agricultural and economic prosperity. The Ozmer farm was in a part of Columbia County where development began in the late 1850's and early 1860's. By the early 1880's the farmers, including the Ozmers, had cleared the land and developed the area's agricultural potential. With the completion of the Cotton Belt railroad through Magnolia, farmers realized increased income from their cotton crops. In 1883, Henry Ozmer built the structure and lived there until his death in 1941.

In plan the structure is a dog-trot with kitchen ell and was commonly the type of structure built by farm families in the area. Due to the unusually fine craftsmanship the Ozmer House is distinguished among its contemporaries.

Due to rapid deterioration and commercial and residential encroachment, the Ozmer House was donated to Southern Arkansas University on the condition that the structure be moved from the original site as soon as possible. The house was moved one-half mile west of the original site to a spacious setting. Safe from demolition and deterioration, the building now rests on brick piers as it orginally did and maintains excellent integrity.

9. Major Bibliographical References

"The Ozmer House Moved" <u>Visions</u>, Newsletter of the Historic Preservation Alliance of Arkansas, June 1982.

10. Geographical	Data		140 28 1-30 1
Acreage of nominated property Quadrangle name Magnolia DTM References	de damono auto ani	c	Quadrangle scale <u>1:24000</u>
1.5 4 7.9 4.9 0 3.6 8.2 Zone Easting Northing	3 0 1 5	B	Northing
Verbal boundary description and ju ee Continuation Sheet			
ist all states and counties for prop tate N/A	code count		code
state	code count	v	code
ame/title Beverly Watkins and	Frank Schambach, e		ff 11/86
arganization Ozmer House Commit	Frank Schambach, e	date 7/2	235-4230
name/title Beverly Watkins and organization Ozmer House Commit street & number Box 1381, SAU sity or town Magnolia	Frank Schambach, e	date 7/1 telephone a state AR	11/86 235-4230 71753
name/title Beverly Watkins and organization Ozmer House Commit street & number Box 1381, SAU city or town Magnolia 12. State Historic The evaluated significance of this prope	Frank Schambach, e tee C Preservat	date 7/1 telephone a state AR	11/86 235-4230 71753
name/title Beverly Watkins and organization Ozmer House Commit: atreet & number Box 1381, SAU atty or town Magnolia 12. State Historic The evaluated significance of this prope national As the designated State Historic Preserve 65), I hereby nominate this property for according to the criteria and procedures	Erank Schambach, et tee C Preservat rty within the state is: state X local vation Officer for the Nationa set forth by the Nationa	date 7/1 telephone state AR tion Offic	11/86 235-4230 71753 er Certification vation Act of 1966 (Public Law 89-
name/title Beverly Watkins and organization Ozmer House Commit: atreet & number Box 1381, SAU bity or town Magnolia 12. State Historic The evaluated significance of this prope national As the designated State Historic Preserve 65), I hereby nominate this property for according to the criteria and procedures State Historic Preservation Officer signal Are Are Area	Erank Schambach, et tee C Preservat rty within the state is: state X local vation Officer for the Nationa set forth by the Nationa	date 7/1 telephone state AR tion Offic	11/86 235-4230 71753 er Certification vation Act of 1966 (Public Law 89-
name/title Beverly Watkins and organization Ozmer House Commit: street & number Box 1381, SAU city or town Magnolia 12. State Historic The evaluated significance of this prope national As the designated State Historic Preserve 565), I hereby nominate this property for according to the criteria and procedures State Historic Preservation Officer signa itle AR ADPO For NPS use only I hereby certify that this property is Autour Barbard	Erank Schambach, etate tee C Preservat rty within the state is: state X_ local vation Officer for the Nationa set forth by the Nationa ture X_ local	date 7/1 telephone state AR tion Offic onal Historic Preser Register and certify Park Service.	11/86 235-4230 71753 er Certification vation Act of 1966 (Public Law 89- that it has been evaluated
organization Ozmer House Commit: street & number Box 1381, SAU city or town Magnolia 12. State Historic The evaluated significance of this properior Image: Commit State Historic Preserve 665), I hereby nominate this property for according to the criteria and procedures State Historic Preservation Officer signates State Historic Preservation Officer signates Title AR For NPS use only	Erank Schambach, etate tee c Preservat rty within the state is: state X local vation Officer for the National ture X ture X sincluded in the National	date 7/1 telephone state AR tion Offic onal Historic Preser Register and certify Park Service.	11/86 235-4230 71753 er Certification vation Act of 1966 (Public Law 89- y that it has been evaluated that it has been evaluated date 10-6-66


OMB No. 1024-0018 (3-82)Expires 10-31-87 **United States Department of the Interior** National Park Service For NPS use only **National Register of Historic Places** (C)REIVOS Inventory—Nomination Form dale entered Continuation sheet Item number 10 1 Page

VERBAL BOUNDARY

NPS Form 10-900-a

The property is located in the southwest $\frac{1}{4}$ of the south $\frac{1}{2}$ of Section 31, Township 16 south, Range 20 west.


Two miles north on Pearce Street from the corner of Pearce and Main in Magnolia, Arkansas, the road forks with on fork gravel and one paved. East of this fork 250' is the southwest corner of the property. Starting at that point, proceed 40' north to the northwest corner of the property. Then proceed 30' east to the northeast corner. Then proceed 40' south to the southeast corner of the property. Then proceed 30' west to the point of origin, thus encircling the property.



Ozmer House Magnolia, Columbia Front (North) Elevation Julie Vosmik , photographer 6-10-86




Ozmer House Magnolia, Columbia North (Front) Elevation Julie Vosmik , photographer 6-10-86



Ozmer House Magnolia, Columbia Rear Ell from Southeast Julie Vosmik, photographer 6-10-86

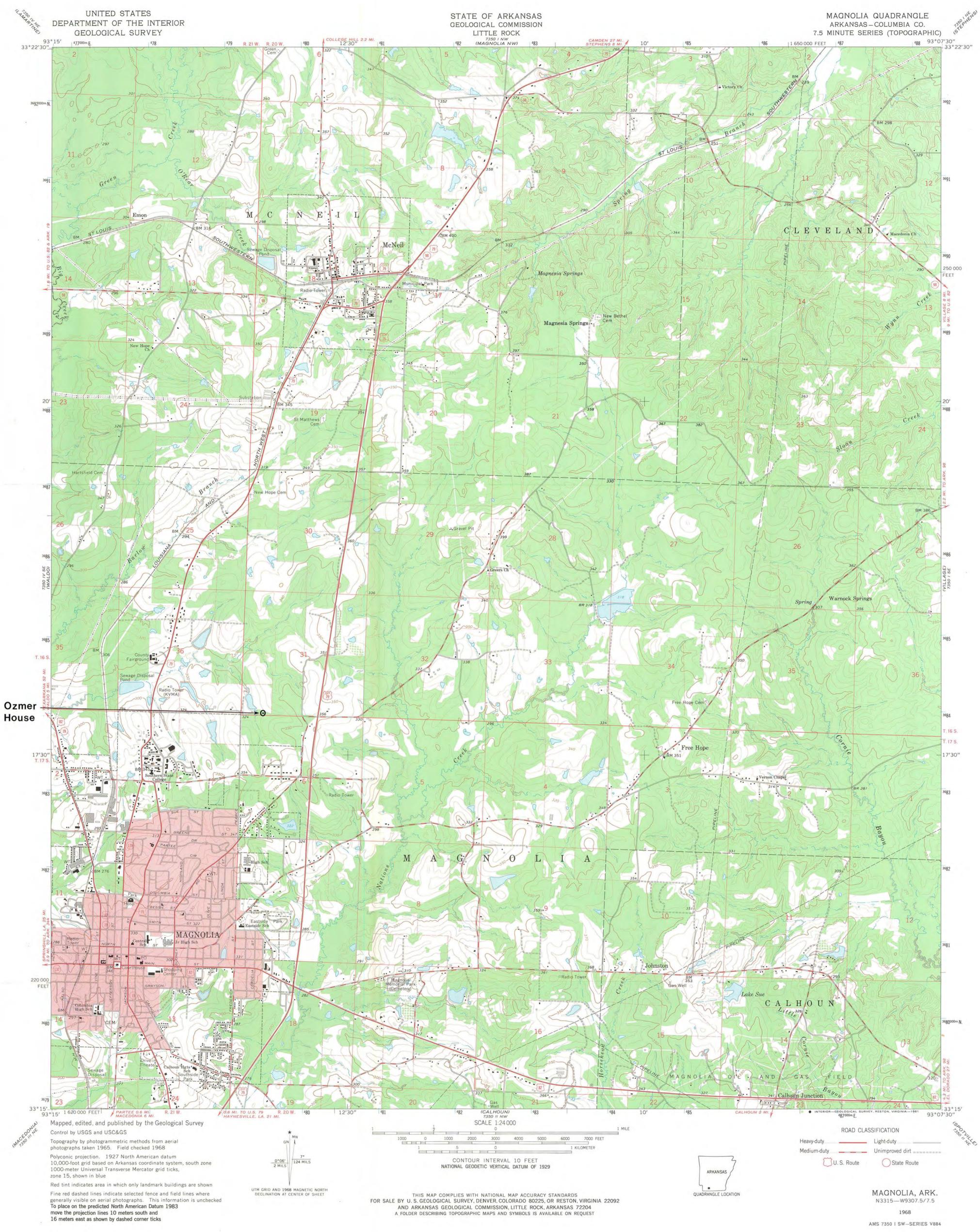


Ozmer House Magnolia, Columbia Interior Julie Vosmik, photographer 6-10-86



Ozmer House Magnolia, Columbia Interior West Wall Julie Vosmik, photographer 6-10-86

1. 15



RECEIVED SEP 2 3 1986 AHPP

National Register of Historic Places

Note to the record

Additional Documentation: 2016

UNITED STATES DEPARTMENT OF THE INTERIOR NATIONAL PARK SERVICE

NATIONAL REGISTER OF HISTORIC PLACES EVALUATION/RETURN SHEET

REQUESTED ACTION: PROPOSED MOVE

PROPERTY Ozmer House NAME:

MULTIPLE NAME:

STATE & COUNTY: ARKANSAS, Columbia

DATE RECEIVED: 4/22/16 DATE OF PENDING LIST: DATE OF 16TH DAY: DATE OF 45TH DAY: 6/07/16 DATE OF WEEKLY LIST:

REFERENCE NUMBER: 86003226

NOMINATOR: STATE

REASONS FOR REVIEW:

APPEAL:NDATAPROBLEM:NLANDSCAPE:NLESSTHAN 50 YEARS:NOTHER:NPDIL:NPERIOD:NPROGRAM UNAPPROVED:NREQUEST:YSAMPLE:NSLRDRAFT:NNATIONAL:N

COMMENT WAIVER: N

ACCEPT _____RETURN _____REJECT _____ COLD DATE

ABSTRACT/SUMMARY COMMENTS:

Accept move See attacked leth

RECOM. /CRITERIA	
REVIEWER JAMA	DISCIPLINE
TELEPHONE	DATE

DOCUMENTATION see attached comments Y/N see attached SLR Y/N

If a nomination is returned to the nominating authority, the nomination is no longer under consideration by the NPS.

Ozmer House Name of Property Columbia County, Arkansas County and State

United States Department of the Interior National Park Service

National Register of Historic Places Continuation Sheet

Section number Page 1

REASONS FOR THE MOVE:

The Ozmer House is proposed for relocation to help Southern Arkansas University establish a combination of teaching and exhibit spaces for the agriculture education program. As part of the relocation, the house would be restored to its original appearance and have HVAC and electrical systems added. The house would also be made ADA compliant and have access to a new parking lot.

The rooms in the house would include a small classroom and an exhibit room on the Ozmer Family. The rear rooms would include a second visitor information and exhibit room, an office, and a conference room. In addition to relocating the house, the site would also have a kitchen building (restrooms), smokehouse (toolshed) well house, outhouse, beehives, barn (classroom), chicken house, and garden. No documentation exists on the original outbuildings at the Ozmer Farm, so the outbuildings that will be built will be based on common types seen on farmsteads in Southern Arkansas and Northern Louisiana.

EFFECT ON PROPERTY'S HISTORICAL INTEGRITY:

The proposed move will have some impact on the Ozmer House, specifically with respect to its setting. Its current setting, on the northeast edge of the campus, is relatively wooded and removed from the other campus buildings. The proposed setting is much more open in feel and in close proximity to several of the campus' buildings. The house currently faces north, but is proposed to face east at the new location. However, when the Ozmer House was listed on the National Register, it had already been moved once, and as it is today is not correlated with any event associated with its present position. The Ozmer House was listed on the National Register under Criterion C for its architecture. As the original nomination stated:

Architecturally significant for its excellent craftsmanship and as a representative of the homes built by farm families in south Arkansas, the Ozmer House was built in 1883 approximately two miles northeast of the courthouse square in Magnolia, Columbia County. Originally located in a rural, farming area, the structure is a dog-trot with a kitchen ell. The one-story house is of boxconstruction with board-and-battens both exterior and interior. The interior also possesses an unusual gambrel ceiling and handmade pine mantels. Typical in plan but exceptional in craftsmanship, the Ozmer House is a well-preserved representative of Columbia County's agricultural and architectural heritage.

Once it is relocated to the proposed location, the Ozmer House will still retain the qualities that made it significant when it was listed on November 20, 1986.

INFORMATION ON THE NEW SITE:

The proposed site for the Ozmer House is located on the west side of Washington Street to the southwest of Childs Hall and to the north of a large parking area. It is approximately one mile to the southwest of the Ozmer House Columbia County, Arkansas

United States Department of the Interior National Park Service

National Register of Historic Places Continuation Sheet

Section number Page 2

Ozmer House's current site. A gravel drive currently makes a "U" through the proposed site. A few trees are located on the site, mainly on the northern edge. Active farm fields are located to the west of the site and some modern campus buildings are located to the southwest of the site. As far as is known, no buildings have ever occupied the site.

BIBLIOGRAPHY

WER Architects/Planners. "Schematic Proposal for The Ozmer House Farmstead Master Plan, ca. 1883." Prepared for Southern Arkansas University, 14 July 2015.

Photographs

Submit clear and descriptive photographs. The size of each image must be 1600x1200 pixels (minimum), 3000x2000 preferred, at 300 ppi (pixels per inch) or larger. Key all photographs to the sketch map. Each photograph must be numbered and that number must correspond to the photograph number on the photo log. For simplicity, the name of the photographer, photo date, etc. may be listed once on the photograph log and doesn't need to be labeled on every photograph.

Photo Log

Name of Property: Ozmer House Proposed Location

City or Vicinity: Magnolia

County: Columbia County

State: Arkansas

Photographer: Ralph S. Wilcox

Date Photographed: January 13, 2016

Description of Photograph(s) and number, include description of view indicating direction of camera:

1 of 4. View of the proposed location, looking southwest.

2 of 4. View of the proposed location, looking north.

3 of 4. View of the proposed location, looking east.


4 of 4. View of the proposed location, looking southeast.

Ozmer House Name of Property Columbia County, Arkansas County and State

United States Department of the Interior National Park Service

National Register of Historic Places Continuation Sheet

Section number Page 3



Site plan of the proposed location of the Ozmer House









National Register of Historic Places

Note to the record

Additional Documentation: 2017

Ozmer House Name of Property Columbia County, Arkansas County and State

United States Department of the Interior National Park Service

National Register of Historic Places Continuation Sheet

Section number Page 1

National Park Service Certification

I hereby certify that this property is:

____ entered in the National Register

_____ determined eligible for the National Register

____ determined not eligible for the National Register

____ removed from the National Register

Vother (explain:) Remains Listed in its new Loca him

5-24-2017

Signature of the Keeper

Date of Action

Date of the Move:

The Ozmer House was moved to the current location on the Southern Arkansas University Campus in Magnolia, Columbia County, Arkansas, on November 22, 2016. The Arkansas Historic Preservation Program was informed of the move the following day through local news outlets.

Verbal Boundary Description:

Beginning at UTM point 15/477825/3683733 on the north side of the sidewalk, proceed north for 170 feet to the UTM point 15/477824/3683783, thence proceed easterly for 260 feet to the west side of the sidewalk at UTM point 15/477902/3683787, thence proceed southwesterly along the west side of the sidewalk for 200 feet to the UTM point 15/477879/3683737, thence proceed westerly for 175 feet along the north side of the sidewalk to the point of beginning.

Acreage:

The Ozmer House occupies less than one acre.

UTM Coordinate:

The new UTM coordinate for the Ozmer House is: 15 477854E 3683759N (NAD83/WGS84)

United States Department of the Interior National Park Service

National Register of Historic Places Continuation Sheet

Section number Page 2

Photo Log

Name of Property: Ozmer House

City or Vicinity: Magnolia

County: Columbia County State: Arkansas

Photographer: Ralph S. Wilcox

Date Photographed: February 28, 2017

Description of Photograph(s) and number, include description of view indicating direction of camera:

1 of <u>8</u>. View of the Ozmer House, looking west.

2 of <u>8</u>. View of the Ozmer House, looking northwest.

- $3 \text{ of } \underline{8}$. View of the Ozmer House, looking north.
- 4 of <u>8</u>. View of the Ozmer House, looking northeast.
- 5 of 8. View of the Ozmer House, looking east.
- $6 \text{ of } \underline{8}$. View of the Ozmer House, looking southeast.
- 7 of $\underline{8}$. View of the Ozmer House, looking south.
- 8 of <u>8</u>. View of the Ozmer House, looking southwest.

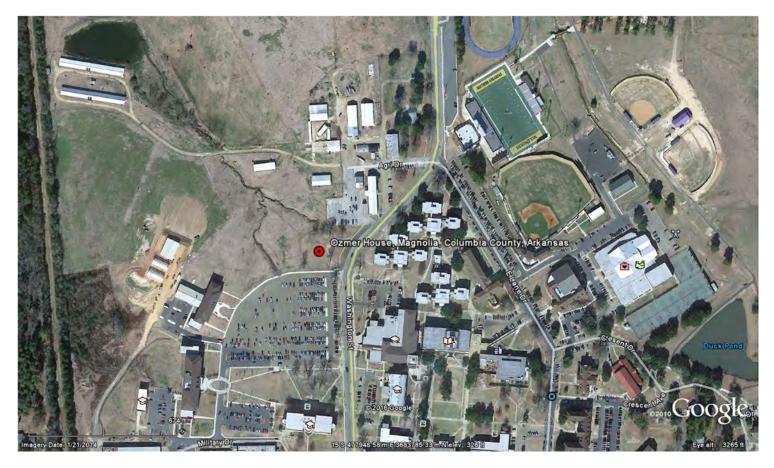


|-----177 feet------|

Ozmer House Magnolia, Columbia County, Arkansas

15 477854E 3683759N





|-----674 feet------|

Ozmer House Magnolia, Columbia County, Arkansas

15 477854E 3683759N

1 North

















National Register of Historic Places Memo to File

Correspondence

The Correspondence consists of communications from (and possibly to) the nominating authority, notes from the staff of the National Register of Historic Places, and/or other material the National Register of Historic Places received associated with the property.

Correspondence may also include information from other sources, drafts of the nomination, letters of support or objection, memorandums, and ephemera which document the efforts to recognize the property.

WAS) For	m - 177	
("R"	June	1984)	

UNITED STATES DEPARTMENT OF THE INTERIOR NATIONAL PARK SERVICE 86003226

NATIONAL REGISTER OF HISTORIC PLACES EVALUATION/RETURN SHEET

Ozmer House Columbia County ARKANSAS				Working N		6 1986
				Fed. Reg. I Date Due: Action:		
 resubmission nomination by person or owner objection 	local government		Entered in t National Reg	he ister		biologica Collectored in
		—	— .		ND 1 11	
Substantive Review:	sample	request	appeal		NR decision	
neviewei s comments.						
				Recom./Cr	iteria	
						<u>9 </u>
					continuation sheet	10. Geographical D
Nomination returned for:	technical correc substantive reas					Aurosee of nomulate Orienteriole Auro UTAL Preferonese
1. Name				ication	titui bna noticiro	Viebai boundary des
2. Location						
3. Classification						
Category	Ownership Public Acquisition	n	Status Accessible	F	Present Use	
4. Owner of Property			18, 93632 61	te tildeni ven	down sids to solic	Ringin basalawa wiT
5. Location of Legal Descrip	tion		_ local	and a constant	(73 \[]	lalina
6. Representation in Existing) Surveys			Sints	nation Officer inon	Siste Historia Presen
Has this property been determ	nined eligible?	🗆 yes 🏾 [🗌 no			
7. Description						
Condition		Chec	k one	(heck one	
excellent	deteriorated		unaltered	[] original site	
good '] ruins		ltered	[moved date	1. Photosocotts
🗆 fair	unexposed					and the second
Describe the present and orig	inal (if known) phy	sical appearance	er ba			
 summary paragraph completeness clarity alterations/integrity dates 						
boundary selection						

8. Significance		
Period Areas of Significance-Check and justify below		
Specific dates Builder/Architect		
Specific dates Builder/Architect Statement of Significance (in one paragraph)		
summary paragraph		Columbia County
□ completeness □ clarity		
applicable criteria		
justification of areas checked		
 relating significance to the resource context 		
<pre>context relationship of integrity to significance</pre>		
☐ justification of exception		
other		
Recont /Ontana		
9. Major Bibliographical References		
10. Geographical Data		
A success of a seriested property		
Acreage of nominated property Quadrangle name		
UTM References		
Verbal boundary description and justification		1. Name
verbar boundary description and justinoution		
11. Form Prepared By		2 Losstion 3 Comiliador
11. Form Prepared By	autora	2. Location 5. Closefunction Constant Constant Constant Constant Constant Constant
12. State Historic Preservation Officer Certification	a js:	 Obereficiencia Densylve Constraints
	e is:	2 Losstion 3 Closeficients Constraints 4 Owner of Progerty
12. State Historic Preservation Officer Certification		 Obereficiencia Densylve Constraints
12. State Historic Preservation Officer Certification The evaluated significance of this property within the state		 Contribution Contractory Contractory Contractory Contractory Contractory Contractory Contractory
12. State Historic Preservation Officer Certification The evaluated significance of this property within the state		 Gradination Gradination Gradination Conner of Property Constian of Logal Description Representation in Existing Surveys
12. State Historic Preservation Officer Certification The evaluated significance of this property within the state		 Contribution Contractory Contractory Contractory Contractory Contractory Contractory Contractory
12. State Historic Preservation Officer Certification The evaluated significance of this property within the state national state national state State Historic Preservation Officer signature		 Grandinger Grandery Generation Generation Generation of Ecolor Description Representation on Ecolor Street
12. State Historic Preservation Officer Certification The evaluated significance of this property within the state		 Grandinger Grandery Generation Generation Generation of Ecolor Description Representation on Ecolor Street
12. State Historic Preservation Officer Certification The evaluated significance of this property within the state	erro staerio bendiena ()	Constitution
12. State Historic Preservation Officer Certification The evaluated significance of this property within the state	in Care Steel	Constraint of Fooserty Constraint of Constraint
12. State Historic Preservation Officer Certification The evaluated significance of this property within the state	erro staerio bendiena ()	Constant of Foostly
12. State Historic Preservation Officer Certification The evaluated significance of this property within the state	Constraints	Constraint of Fooserty Constraint of Constraint
12. State Historic Preservation Officer Certification The evaluated significance of this property within the state	Constraints	A. Owner of Property A. Owner of P
12. State Historic Preservation Officer Certification The evaluated significance of this property within the state	Constraints	Constraint of Fooserty Constraint of Constraint

boundary selection



ARKANSAS HISTORIC PRESERVATION PROGRAM

October 6, 1986

Carol D. Shull Chief of Registration United States Department of the Interior National Register of Historic Places National Park Service 1100 "L" Street, N. W. Washington, D. C. 20240

> Re: Ozmer House Magnolia, Columbia County

Dear Carol:

We are enclosing for your review the nomination for the Ozmer House. The Arkansas Historic Preservation Program has complied with all applicable nominating procedures and notification requirements in the nomination process.

Thank you for your consideration in this matter.

Sincerely,

Wilson Stiles State Historic Preservation Officer

WS/TJ/do

Enclosure/s

Suite 200 • Heritage Center • 225 East Markham • Little Rock, Arkansas 72201 • Phone (501) 371-2763

A Department of Arkansas Heritage





Asa Hutchinson Governor

Stacy Hurst Director

Arkansas Arts Council

Arkansas Natural Heritage Commission

Delta Cultural Center

Historic Arkansas Museum

Mosaic Templars Cultural Center

Old State House Museum



ARKANSAS HISTORIC PRESERVATION PROGRAM



National Historic Preservation Act 1966-2016



323 Center Street, Suite 1500 Little Rock, AR 72201

> (501) 324-9880 fax: (501) 324-9184 tdd: 711

e-mail: info@arkansaspreservation.org website: www.arkansaspreservation.com

An Equal Opportunity Employer

April 6, 2016

RECEIVED 2280

APR 2 2 2016

Nat. Register of Historic Places National Park Service

J. Paul Loether, Deputy Keeper and Chief National Register and National Historic Landmark Programs National Register of Historic Places 1201 Eye St. NW, 8th Fl. Washington D.C. 20005

RE: Ozmer House Proposed Move – Magnolia, Columbia County, Arkansas

Dear Mr. Loether:

We are enclosing for your review the above-referenced nomination. The enclosed disk contains the true and correct copy of the documentation for the Ozmer House Proposed Move. The Arkansas Historic Preservation Program has complied with all applicable nominating procedures and notification requirements in the nomination process.

If you need further information, please call Ralph S. Wilcox of my staff at (501) 324-9787. Thank you for your cooperation in this matter.

Sincerely

Stacy Hurst State Historic Preservation Officer

SH:rsw

Enclosure

JUN - 7 2016

H32(2280)

Ms. Stacy Hurst State Historic Preservation Officer Department of Arkansas Heritage 1500 Tower Building 323 Center Street Little Rock, AR 72201

Dear Ms. Hurst:

Thank you for your letter of April 6, 2016, regarding the proposed move of the Ozmer House, located in Columbia County, Arkansas, a property listed in the National Register of Historic Places. The house is being moved to prevent further vandalism and deterioration, and to provide a portion of an educational facility for Southern Arkansas University. You have included documentation justifying the move, describing the new site, and evaluating the archeological potential of the new site.

On June 7, 2016, we approved the proposed move. The house will remain listed in the National Register during and after the move. Final approval of continued listing of the house on its new site will be issued after the move. After the house has been relocated, please provide a letter notifying us of the date of the move, along with photographs of the house in its new location, a new verbal boundary description, acreage figure, UTM or lat/long point, and a map. Once we have received this documentation we will issue a final approval of the house's continued listing in the National Register. Care should be taken to isolate as much as possible the Ozmer House from the Alexander House, and to note that any outbuildings constructed or moved to the site are not historically associated with either house.

We appreciate the interest of the University in preserving and utilizing this historic building and look forward to hearing of the successful move.

Sincerely,

JIM GABBERT

Jim Gabbert, Historian National Register of Historic Places

S:\NR\Gabbert\Arkansas\Ozmer House



United States Department of the Interior

NATIONAL PARK SERVICE 1849 C Street, N.W. Washington, DC 20240



H32(2280)

JUN - 7 2016

Ms. Stacy Hurst State Historic Preservation Officer Department of Arkansas Heritage 1500 Tower Building 323 Center Street Little Rock, AR 72201

Dear Ms. Hurst:

Thank you for your letter of April 6, 2016, regarding the proposed move of the Ozmer House, located in Columbia County, Arkansas, a property listed in the National Register of Historic Places. The house is being moved to prevent further vandalism and deterioration, and to provide a portion of an educational facility for Southern Arkansas University. You have included documentation justifying the move, describing the new site, and evaluating the archeological potential of the new site.

On June 7, 2016, we approved the proposed move. The house will remain listed in the National Register during and after the move. Final approval of continued listing of the house on its new site will be issued after the move. After the house has been relocated, please provide a letter notifying us of the date of the move, along with photographs of the house in its new location, a new verbal boundary description, acreage figure, UTM or lat/long point, and a map. Once we have received this documentation we will issue a final approval of the house's continued listing in the National Register. Care should be taken to isolate as much as possible the Ozmer House from the Alexander House, and to note that any outbuildings constructed or moved to the site are not historically associated with either house.

We appreciate the interest of the University in preserving and utilizing this historic building and look forward to hearing of the successful move.

Sincerely

Jim Gabbert, Historian National Register of Historic Places



Asa Hutchinson Governor

Stacy Hurst Director

Arkansas Arts Council

Arkansas Natural Heritage Commission

Arkansas State Archives

Delta Cultural Center

Historic Arkansas Museum

Mosaic Templars Cultural Center

Old State House Museum





1100 North Street Little Rock, AR 72201

(501) 324-9880 fax: (501) 324-9184 tdd: 711

e-mail: info@arkansaspreservation.org website: www.arkansaspreservation.com

An Equal Opportunity Employer

April 5, 2017



J. Paul Loether, Deputy Keeper and Chief National Register and National Historic Landmark Programs National Register of Historic Places 1201 Eye St. NW, 8th Fl. Washington D.C. 20005

RE: Ozmer House Post Move Documentation – Magnolia, Columbia County, Arkansas

Dear Mr. Loether:

We are enclosing for your review the above-referenced nomination. The enclosed disk contains the true and correct copy of the nomination for the Ozmer House Post Move Documentation to the National Register of Historic Places. The Arkansas Historic Preservation Program has complied with all applicable nominating procedures and notification requirements in the nomination process.

If you need further information, please call Ralph S. Wilcox of my staff at (501) 324-9787. Thank you for your cooperation in this matter.

Sincerely,

Stacy Hurst State Historic Preservation Officer

SH:rsw

Enclosure

UNITED STATES DEPARTMENT OF THE INTERIOR NATIONAL PARK SERVICE

NATIONAL REGISTER OF HISTORIC PLACES EVALUATION/RETURN SHEET

Requested Action:	Move
Property Name:	Ozmer House
Multiple Name:	
State & County:	ARKANSAS, Columbia
Date Rece 4/21/20	inter and an analy and a set and a set and in the set of the set o
Reference number:	MV86003226
Nominator:	State
Reason For Review	
X Accept	ReturnReject5/24/2017 Date
Abstract/Summary Comments:	The property is now in its new location and is in a appropriate setting and orientation.
Recommendation/ Criteria	Approve final move
Reviewer Jim Ga	abbert Discipline Historian
Telephone (202)3	54-2275 Date
DOCUMENTATION	I: see attached comments : No see attached SLR : No

If a nomination is returned to the nomination authority, the nomination is no longer under consideration by the National Park Service.