CITY, TOWN

Frankfort

UNITED STATES DEPARTMENT OF THE INTERIOR NATIONAL PARK SERVICE

NATIONAL REGISTER OF HISTORIC PLACES

0692531

STATE

Kentucky

RECEIVED

NOV 2 9 1978

MAR 1

INVENTORY -- NOMINATION FORM DATE ENTERED SEE INSTRUCTIONS IN HOW TO COMPLETE NATIONAL REGISTER FORMS TYPE ALL ENTRIES -- COMPLETE APPLICABLE SECTIONS NAME HISTORIC Dr. Nathan Gaither House AND/OR COMMON same 2 LOCATION STREET & NUMBER 100 South High Street NOT FOR PUBLICATION CITY, TOWN CONGRESSIONAL DISTRICT VICINITY OF Columbia STATE COUNTY CODE CODE 021 Adair 001 Kentucky CLASSIFICATION **CATEGORY OWNERSHIP STATUS PRESENT USE** ___DISTRICT __PUBLIC X_OCCUPIED _AGRICULTURE __MUSEUM X BUILDING(S) X PRIVATE __UNOCCUPIED __COMMERCIAL __PARK __STRUCTURE __BOTH __WORK IN PROGRESS __EDUCATIONAL X_PRIVATE RESIDENCE __SITE **PUBLIC ACQUISITION** ACCESSIBLE __ENTERTAINMENT __RELIGIOUS _OBJECT __IN PROCESS X_YES: RESTRICTED __GOVERNMENT _SCIENTIFIC __BEING CONSIDERED ___YES: UNRESTRICTED __INDUSTRIAL __TRANSPORTATION __NO MILITARY __OTHER: 4 OWNER OF PROPERTY NAME Mrs. Mary H. Patteson STREET & NUMBER 100 South High Street CITY, TOWN STATE VICINITY OF Columbia Kentucky LOCATION OF LEGAL DESCRIPTION REGISTRY OF DEEDS, ETC. Adair County Courthouse STREET & NUMBER 500 Public Square CITY, TOWN STATE Columbia Kentucky 6 REPRESENTATION IN EXISTING SURVEYS TÎTLE Survey of Historic Sites in Kentucky DATE __FEDERAL _XSTATE __COUNTY __LOCAL 1971 DEPOSITORY FOR SURVEY RECORDS Kentucky Heritage Commission



CONDITION

CHECK ONE

CHECK ONE

 $\underline{\underline{X}}$ GOOD

__FAIR

__DETERIORATED
__RUINS

__UNEXPOSED

__UNALTERED X_ALTERED

XORIGINAL SITE
__MOVED DATE_____

DESCRIBE THE PRESENT AND ORIGINAL (IF KNOWN) PHYSICAL APPEARANCE

The Dr. Nathan Gaither House (see photo 1) is located on the northwest corner of High and Main (Greensburg) Streets in Columbia, Kentucky. The structure is situated on a rise facing Main Street and is two blocks northwest of the Adair County courthouse. Columbia, with a population of approximately 3300, is the seat of government for this south central Kentucky county.

Erected ca. 1814, the Dr. Nathan Gaither House is a one and one-half story, five-bay, ell-shaped structure laid in Flemish bond on the facade and common bond on the sides and rear. Nine-over-six pane windows with jack arches pierce the main facade, and flanking the exterior end chimneys are small, gable windows. The most striking element is the rather Palladian treatment of the frontispiece, created by the arrangement of the sidelights and the semi-circular fanlight with keystone arch (see photo 2). The narrow, reeded pilasters and the deep, panelled door jamb further enhance the gracefulness of the overall composition.

The original, one-story gallery runs along the south side of the one and one-half story rear ell. Lattice-work has been added between the chamfered posts partially enclosing the porch area, and corner stairs with winders which lead to the attic space above the ell remain in the western end of the gallery. A second gallery extended across the northern portion of the ell. This has been enclosed by the present owner, creating a dining room and kitchen. A screened-porch and carport, neither of which seriously detracts from the house, have been added to the rear of the ell.

The interior consisits of a central hall flanked by what were originally a living room and parlor (see floor plan). An open, dog-leg staircase (see photo 3) revealing a delicate stringer is located at the rear of the hall. The door beneath the stairs now leads to the more recent dining room and adjoining kitchen. Access to the ell may be obtained through the dining room and kitchen or from the southern parlor. The two rooms in the ell are connected by a door located to the south of the fireplaces, and, in addition, each contains a door leading onto the south gallery (see floor plan).

The delicate detail of the original Federal mantles (see photos 4 and 5) may have been the work of local carpenters James and Benjamin McDowell who executed the woodwork in the John Field House (entered on the National Register February 8, 1978). In addition to the mantles the original chair railing, baseboards, and panelled door and window jambs have been retained. The house is in good condition with, at present, the north living room and the second floor serving as apartments.

To the north of the house facing Main Street is a small, one-story, brick structure which dates from the mid-nineteenth century. To the rear of this is another building constructed from the remaining parts of various outbuildings no longer extant. Both of these structures currently serve as apartments.

SPECIFIC DAT	ES ca. 1814	BUILDER/ARCH	HITECT	
1900-	COMMUNICATIONS	INDUSTRY	X POLITICS/GOVERNMENT	OTHER (SPECIFY)
1700-1799 <u>X</u> 1800-1899	ARTCOMMERCE	ENGINEERINGEXPLORATION/SETTLEMENT	MUSIC PHILOSOPHY	THEATERTRANSPORTATION
1600-1699	XARCHITECTURE	EDUCATION	MILITARY	SOCIAL/HUMANITARIAN
1500-1599	AGRICULTURE	ECONOMICS	LITERATURE	SCULPTURE
1400-1499	ARCHEOLOGY-HISTORIC	CONSERVATION	LAW	SCIENCE
PREHISTORIC	ARCHEOLOGY-PREHISTORIC	COMMUNITY PLANNING	LANDSCAPE ARCHITECTURE	RELIGION
PERIOD	AF	REAS OF SIGNIFICANCE CH	IECK AND JUSTIFY BELOW	

STATEMENT OF SIGNIFICANCE

The Dr. Nathan Gaither House, located on Main (Greensburg) Street in close proximity to the county courthouse and public square, is one of the two finest Federal houses remaining in Columbia. (The other notable structure is the John Field House, entered on the National Register February 8, 1978.) The house attains additional historical significance by having been the home of Dr. Nathan Gaither, a prominent local physician and politician.

The Dr. Nathan Gaither House on town lot 14 two blocks north of the courthouse was completed ca. 1814. The diminutive brick structure is a noteworthy expression of the Federal style. The focal point of the facade is the rather Palladian effect created by the arrangement of the sidelights and fanlight surrounding the front door. Further evidence of the master craftmanship employed in the construction of this building is visible in the interior trim, especially the delicately tooled Federal mantles. This work is attributed to local carpenters James and Benjamin McDowell who are known to have been responsible for the construction of the 1812 John Field House.

Born in Rowan County, North Carolina, Nathan Gaither (1788-1862) came to Kentucky in 1808. He attended Bardstown College before beginning his medical studies, first with his cousin, Dr. Edward Gaither of Springfield, Kentucky, and then at the Philadelphia School of Medicine. During this time, Nathan Gaither volunteered to undergo the vaccination for smallpox which had only recently been developed by Dr. Edward Jenner and was still in the experimental stage. Dr. Gaither also served as surgeon in the War of 1812.

By the end of the war, Dr. Gaither had settled permanently in Columbia and for the next twenty years was active in political affairs as well as his medical profession. From 1812 to 1817, he held the position of trustee of the town of Columbia. In addition, he was elected to the Kentucky legislature from 1815 to 1818. Dr. Gaither served two consecutive terms in the United States House of Representatives from 1829 to 1833, during which time he unsuccessfully opposed the building of a turnpike road through Kentucky and the chartering of the Bank of the United States.

(continued)

10 The state of th

9 MAJOR BIBLIOGRAPHICAL REFERENCES

Westerfield, Thomas W., ed. <u>Kentucky Geneology and Biography</u>. Vol. V. Owensboro, Kentucky: Geneological Reference Company, 1975.

"Notes on Adair County." Adair County News, 30 July 1919.

Form No. 10-300a (Rev. 10-74)

UNITED STATES DEPARTMENT OF THE INTERIOR NATIONAL PARK SERVICE

NATIONAL REGISTER OF HISTORIC PLACES INVENTORY -- NOMINATION FORM

FOR NPS	HEE O	NII V	322. S	7.74	W.415		San San	
CON NES	ube u		1. (3) h	- 199,	J (1946)	200 K.	rigwy i	
5 1 5 5	HANDY B	Jail Car	무슨 하는데	. m., 1189		N. 198		
5.54		1	4.74	10				\$403KER
RECEIVED	$\cdot \cdot \cap V$	9 (14	O		49 F A	98 di	
AP OF LACE	1000	ျပ			2372		43. J	
		16. YOU			2131.21			20.43 C.
	in the couple	선생님 이		n A		8 B 3	197	'O
NATE EN	and the second second	- 12	444 6 6	41	98.5	- 440		

Dr. Nathan Gaither House CONTINUATION SHEET

ITEM NUMBER

PAGE


2

At the conclusion of his second term in Congress, Dr. Gaither began devoting more time to his medical practice in Columbia. Burdened by security debts, Dr. Gaither was eventually forced to sell his house. However, he continued his medical profession until his death, entering politics only twice in later life to serve as a member of the state constitutional convention of 1850 and as a presidential elector in 1861.

Four other persons have owned the house since Dr. Gaither sold it. The present owner, who rents part of the building, has enclosed one of the galleries and added a porch and a carport onto the rear. However, these alterations have not detracted from the overall architectural integrity of the structure.

UNITED STATES DEPARTMENT OF THE INTERIOR NATIONAL PARK SERVICE

NATIONAL REGISTER OF HISTORIC PLACES INVENTORY -- NOMINATION FORM



Dr. Nathan Gaither House

CONTINUATION SHEET

ITEM NUMBER 9

PAGE 2


Burdette, Ruth Paull. <u>Early Columbia</u>: <u>The Beginnings of a Small Kentucky Town.</u>
Privately printed, 1975.

Collins, Lewis. <u>History of Kentucky</u>, Vols. I and II. Berea, Kentucky: Kentucke Imprints, 1976. (Originally published 1874)

UNITED STATES DEPARTMENT OF THE INTERIOR

NATIONAL PARK SERVICE

NATIONAL REGISTER OF HISTORIC PLACES INVENTORY -- NOMINATION FORM



Dr. Nathan Gaither House
CONTINUATION SHEET Addendum

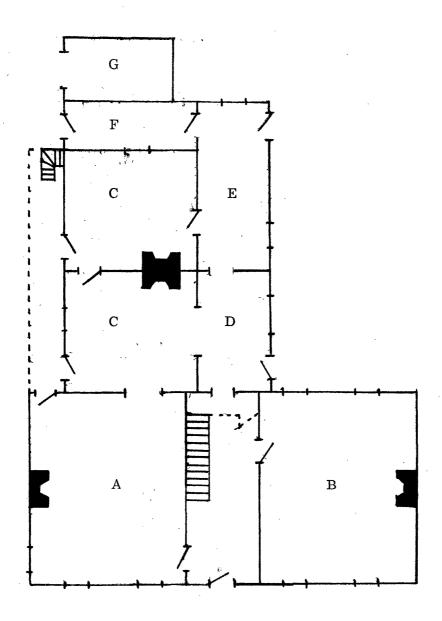
ITEM NUMBER

PAGE

10

Verbal Boundary Description--

Beginning at a point on the northwest corner of Greensburg and High Streets, the boundary runs southwest along the north side of High Street for approximately 125 feet, turns northwest along the rear property line for approximately 100 feet, northeast along the side property line for approximately 125 feet to Greensburg Street, southeast along the east side of Greensburg Street for approximately 100 feet to the point of origin.



Dr. Nathan Gaither House Columbia Adair County Kentucky

Sketch plan Not to scale A - Parlor

B - Living Room

C - Chambers

D - Dining Room

E - Kitchen

F - Porch

G - Carport

Dr. Nathan Gaither House
Columbia
Adair County, Kentucky
Map 2
NOV 2
Sketch Plan
Charlotte Schneider
Kentucky Heritage Commission
Frankfort, Kentucky
August 1978

CITY, TOWN

Frankfort

UNITED STATES DEPARTMENT OF THE INTERIOR NATIONAL PARK SERVICE

NATIONAL REGISTER OF HISTORIC PLACES

0692531

STATE

Kentucky

RECEIVED

NOV 2 9 1978

MAR 1

INVENTORY -- NOMINATION FORM DATE ENTERED SEE INSTRUCTIONS IN HOW TO COMPLETE NATIONAL REGISTER FORMS TYPE ALL ENTRIES -- COMPLETE APPLICABLE SECTIONS NAME HISTORIC Dr. Nathan Gaither House AND/OR COMMON same 2 LOCATION STREET & NUMBER 100 South High Street NOT FOR PUBLICATION CITY, TOWN CONGRESSIONAL DISTRICT VICINITY OF Columbia STATE COUNTY CODE CODE 021 Adair 001 Kentucky CLASSIFICATION **CATEGORY OWNERSHIP STATUS PRESENT USE** ___DISTRICT __PUBLIC X_OCCUPIED _AGRICULTURE __MUSEUM X BUILDING(S) X PRIVATE __UNOCCUPIED __COMMERCIAL __PARK __STRUCTURE __BOTH __WORK IN PROGRESS __EDUCATIONAL X_PRIVATE RESIDENCE __SITE **PUBLIC ACQUISITION** ACCESSIBLE __ENTERTAINMENT __RELIGIOUS _OBJECT __IN PROCESS X_YES: RESTRICTED __GOVERNMENT _SCIENTIFIC __BEING CONSIDERED ___YES: UNRESTRICTED __INDUSTRIAL __TRANSPORTATION __NO MILITARY __OTHER: 4 OWNER OF PROPERTY NAME Mrs. Mary H. Patteson STREET & NUMBER 100 South High Street CITY, TOWN STATE VICINITY OF Columbia Kentucky LOCATION OF LEGAL DESCRIPTION REGISTRY OF DEEDS, ETC. Adair County Courthouse STREET & NUMBER 500 Public Square CITY, TOWN STATE Columbia Kentucky 6 REPRESENTATION IN EXISTING SURVEYS TÎTLE Survey of Historic Sites in Kentucky DATE __FEDERAL _XSTATE __COUNTY __LOCAL 1971 DEPOSITORY FOR SURVEY RECORDS Kentucky Heritage Commission



CONDITION

CHECK ONE

CHECK ONE

 $\underline{\underline{X}}$ GOOD

__FAIR

__DETERIORATED
__RUINS

__UNEXPOSED

__UNALTERED X_ALTERED

XORIGINAL SITE
__MOVED DATE_____

DESCRIBE THE PRESENT AND ORIGINAL (IF KNOWN) PHYSICAL APPEARANCE

The Dr. Nathan Gaither House (see photo 1) is located on the northwest corner of High and Main (Greensburg) Streets in Columbia, Kentucky. The structure is situated on a rise facing Main Street and is two blocks northwest of the Adair County courthouse. Columbia, with a population of approximately 3300, is the seat of government for this south central Kentucky county.

Erected ca. 1814, the Dr. Nathan Gaither House is a one and one-half story, five-bay, ell-shaped structure laid in Flemish bond on the facade and common bond on the sides and rear. Nine-over-six pane windows with jack arches pierce the main facade, and flanking the exterior end chimneys are small, gable windows. The most striking element is the rather Palladian treatment of the frontispiece, created by the arrangement of the sidelights and the semi-circular fanlight with keystone arch (see photo 2). The narrow, reeded pilasters and the deep, panelled door jamb further enhance the gracefulness of the overall composition.

The original, one-story gallery runs along the south side of the one and one-half story rear ell. Lattice-work has been added between the chamfered posts partially enclosing the porch area, and corner stairs with winders which lead to the attic space above the ell remain in the western end of the gallery. A second gallery extended across the northern portion of the ell. This has been enclosed by the present owner, creating a dining room and kitchen. A screened-porch and carport, neither of which seriously detracts from the house, have been added to the rear of the ell.

The interior consisits of a central hall flanked by what were originally a living room and parlor (see floor plan). An open, dog-leg staircase (see photo 3) revealing a delicate stringer is located at the rear of the hall. The door beneath the stairs now leads to the more recent dining room and adjoining kitchen. Access to the ell may be obtained through the dining room and kitchen or from the southern parlor. The two rooms in the ell are connected by a door located to the south of the fireplaces, and, in addition, each contains a door leading onto the south gallery (see floor plan).

The delicate detail of the original Federal mantles (see photos 4 and 5) may have been the work of local carpenters James and Benjamin McDowell who executed the woodwork in the John Field House (entered on the National Register February 8, 1978). In addition to the mantles the original chair railing, baseboards, and panelled door and window jambs have been retained. The house is in good condition with, at present, the north living room and the second floor serving as apartments.

To the north of the house facing Main Street is a small, one-story, brick structure which dates from the mid-nineteenth century. To the rear of this is another building constructed from the remaining parts of various outbuildings no longer extant. Both of these structures currently serve as apartments.

SPECIFIC DAT	ES ca. 1814	BUILDER/ARCH	HITECT	
1900-	COMMUNICATIONS	INDUSTRY	X POLITICS/GOVERNMENT	OTHER (SPECIFY)
1700-1799 <u>X</u> 1800-1899	ARTCOMMERCE	ENGINEERINGEXPLORATION/SETTLEMENT	MUSIC PHILOSOPHY	THEATERTRANSPORTATION
1600-1699	XARCHITECTURE	EDUCATION	MILITARY	SOCIAL/HUMANITARIAN
1500-1599	AGRICULTURE	ECONOMICS	LITERATURE	SCULPTURE
1400-1499	ARCHEOLOGY-HISTORIC	CONSERVATION	LAW	SCIENCE
PREHISTORIC	ARCHEOLOGY-PREHISTORIC	COMMUNITY PLANNING	LANDSCAPE ARCHITECTURE	RELIGION
PERIOD	AF	REAS OF SIGNIFICANCE CH	IECK AND JUSTIFY BELOW	

STATEMENT OF SIGNIFICANCE

The Dr. Nathan Gaither House, located on Main (Greensburg) Street in close proximity to the county courthouse and public square, is one of the two finest Federal houses remaining in Columbia. (The other notable structure is the John Field House, entered on the National Register February 8, 1978.) The house attains additional historical significance by having been the home of Dr. Nathan Gaither, a prominent local physician and politician.

The Dr. Nathan Gaither House on town lot 14 two blocks north of the courthouse was completed ca. 1814. The diminutive brick structure is a noteworthy expression of the Federal style. The focal point of the facade is the rather Palladian effect created by the arrangement of the sidelights and fanlight surrounding the front door. Further evidence of the master craftmanship employed in the construction of this building is visible in the interior trim, especially the delicately tooled Federal mantles. This work is attributed to local carpenters James and Benjamin McDowell who are known to have been responsible for the construction of the 1812 John Field House.

Born in Rowan County, North Carolina, Nathan Gaither (1788-1862) came to Kentucky in 1808. He attended Bardstown College before beginning his medical studies, first with his cousin, Dr. Edward Gaither of Springfield, Kentucky, and then at the Philadelphia School of Medicine. During this time, Nathan Gaither volunteered to undergo the vaccination for smallpox which had only recently been developed by Dr. Edward Jenner and was still in the experimental stage. Dr. Gaither also served as surgeon in the War of 1812.

By the end of the war, Dr. Gaither had settled permanently in Columbia and for the next twenty years was active in political affairs as well as his medical profession. From 1812 to 1817, he held the position of trustee of the town of Columbia. In addition, he was elected to the Kentucky legislature from 1815 to 1818. Dr. Gaither served two consecutive terms in the United States House of Representatives from 1829 to 1833, during which time he unsuccessfully opposed the building of a turnpike road through Kentucky and the chartering of the Bank of the United States.

(continued)

10 The state of th

9 MAJOR BIBLIOGRAPHICAL REFERENCES

Westerfield, Thomas W., ed. <u>Kentucky Geneology and Biography</u>. Vol. V. Owensboro, Kentucky: Geneological Reference Company, 1975.

"Notes on Adair County." Adair County News, 30 July 1919.

		(contin	ued)
10 GEOGRAPHICAL DA	 TA		
ACREAGE OF NOMINATED PROPERTY.	_		
QUADRANGLE NAMEColum	bia Quadrangle	QUADRANGLE	SCALE 1:24000
	4,1 [0, 7]5, 5,0) ORTHING	ZONE EASTING	NORTHING
EL L		FLil LILLI	
GLI LILI L		н	
VERBAL BOUNDARY DESCRIPTION The house is bounded or		eensburg Road, on the s	outheast by High Street,
and on the southwest and	d northwest by the pr	roperty lines.	
LIST ALL STATES AND COL	UNTIES FOR PROPERTIES	OVERLAPPING STATE OR COUN	ITY BOUNDARIES
STATE	CODE	COUNTY	CODE
STATE	CODE	COUNTY	CODE
ORGANIZATION Kentucky Her STREET & NUMBER	neider, Architectura	DATE August 1 TELEPH	ONE
104 Bridge St	reet	(502) 564-374 STATE	1.
Frankfort		Kentucky	
12 STATE HISTORIC PR	ESERVATION (OFFICER CERTIFICA	ATION
THE EVALUAT	ED SIGNIFICANCE OF THIS	S PROPERTY WITHIN THE STAT	E IS:
NATIONAL	STATE	LOCAL	<u> </u>
As the designated State Historic Presentereby nominate this property for including criteria and procedures set forth by the STATE HISTORIC PRESERVATION OFFICER	usion in the National Regis National Park Service.		
TITLE State Historic Pres	servation Officer	DATE	10-26-16
FOR NPS USE ONLY I HEREBY CERTIFY THAT THIS PRO	PERTY IS INCLUDED IN T		
Lung Cypin	affare-	DATE	3-7-79
ATTEST: KEEPER OF THE NATIONAL BE	ug	DATE	3/1/79
-CHIEF OF RESIDENCE			/ / "

Form No. 10-300a (Rev. 10-74)

UNITED STATES DEPARTMENT OF THE INTERIOR NATIONAL PARK SERVICE

NATIONAL REGISTER OF HISTORIC PLACES INVENTORY -- NOMINATION FORM

FOR NPS	HEE ONL	V				
FUR NES	NOE OUT	🌉 alii, Yara	- 1000	DXXX AVD	. Sw 144	
4 4 5 8	FEMALIA TURAK	Name of Cong.			机环烷酸	
			1 P	Marin K		
RECEIVED	\sim \sim \sim \sim	CIL	8	949 P.M.	S Howa	83.334.33
MECEINER	VUV 6	() ·		얼룩하다.		
	-13/5(A) la s			400. ser	o esta.	
	1 - X (1 - X (2		RA A C		1979	JONE 170
la a la constitu	ายการ ประวัติสหรัฐการ	Olaria.	THE ST	(July)	13/3	
DATE ENT	FRED	Proceeding 1	1. 2006/88			

Dr. Nathan Gaither House CONTINUATION SHEET

ITEM NUMBER

PAGE


2

At the conclusion of his second term in Congress, Dr. Gaither began devoting more time to his medical practice in Columbia. Burdened by security debts, Dr. Gaither was eventually forced to sell his house. However, he continued his medical profession until his death, entering politics only twice in later life to serve as a member of the state constitutional convention of 1850 and as a presidential elector in 1861.

Four other persons have owned the house since Dr. Gaither sold it. The present owner, who rents part of the building, has enclosed one of the galleries and added a porch and a carport onto the rear. However, these alterations have not detracted from the overall architectural integrity of the structure.

UNITED STATES DEPARTMENT OF THE INTERIOR NATIONAL PARK SERVICE

NATIONAL REGISTER OF HISTORIC PLACES INVENTORY -- NOMINATION FORM



Dr. Nathan Gaither House

CONTINUATION SHEET

ITEM NUMBER 9

PAGE 2


Burdette, Ruth Paull. <u>Early Columbia</u>: <u>The Beginnings of a Small Kentucky Town.</u>
Privately printed, 1975.

Collins, Lewis. <u>History of Kentucky</u>, Vols. I and II. Berea, Kentucky: Kentucke Imprints, 1976. (Originally published 1874)

UNITED STATES DEPARTMENT OF THE INTERIOR

NATIONAL PARK SERVICE

NATIONAL REGISTER OF HISTORIC PLACES INVENTORY -- NOMINATION FORM



Dr. Nathan Gaither House
CONTINUATION SHEET Addendum

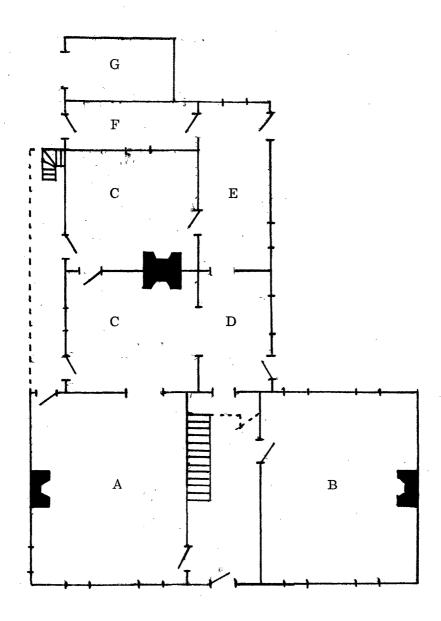
ITEM NUMBER

PAGE

10

Verbal Boundary Description--

Beginning at a point on the northwest corner of Greensburg and High Streets, the boundary runs southwest along the north side of High Street for approximately 125 feet, turns northwest along the rear property line for approximately 100 feet, northeast along the side property line for approximately 125 feet to Greensburg Street, southeast along the east side of Greensburg Street for approximately 100 feet to the point of origin.



Dr. Nathan Gaither House Columbia Adair County Kentucky

Sketch plan Not to scale A - Parlor

B - Living Room

C - Chambers

D - Dining Room

E - Kitchen

F - Porch

G - Carport



Dr. Nathan Gaither House
Columbia
Adair County, Kentucky
Map 2
NOV 2
Sketch Plan
Charlotte Schneider
Kentucky Heritage Commission
Frankfort, Kentucky
August 1978