



APR 15 1978 # 4 East from MONKTON RA behina Belmore (92 Acres) Manor Crest in distance on Markoe Rd



APR 15 1978 North side of Monkton Rd #5 between Inish Are and Markoe Rd. My Lady's Manor estates Lots 1 23 x 5 Belmore (D.Jolle) in background.



APR 15 1978 #6 Houses on Lots 9,10,11 in My Ludy's Manor Estates So. East from Markoz Rd



APR 15 1978 #7 North west from Monkton Ra betweese Patchwork Farms (A. R. Ker) and Belimore (Dirk Tolle) Barns & house of Patchwook in distance



APR 15 1978 Looking North from Monkton Ra Between Patch work farms and Belmore.



James Mead house APR 15 1978 #9 N. Side Shepperd North Meance Rd. 12 + Acres Lot \$\$ on the map



APR 1 5 1978 *Þ Dan Mari House N side Sneppera Ra, Not SM Pearce Ra Approx 10 Acres Lot #3



APR Home of Geo Riepe old York Rd near Balto - Harford Co Line on 80 Acres.



APR 15 1978 + 12 South east toward Monkton R. Station masters House Monkton Hotel Monkton Hall



South West Loward Monkton 10. R. Monkton Hotel L. Ena of Monkton Hall OCT 111977



South west toward Monkton al the " " Monkton Hall Hotel on Rt hidden by trees


APR 1 5 1978



Form No. 10-301a (Pev. 10-7.)

> UNITED STATES DEPARTMENT OF THE INTERIOR NATIONAL PARK SERVICE

NATIONAL REGISTER OF HISTORIC PLACES PROPERTY PHOTOGRAPH FORM



SEE INSTRUCTIONS IN HOW TO COMPLETE NATIONAL REGISTER FORMS TYPE ALL ENTRIES ENCLOSE WITH PHOTOGRAPH

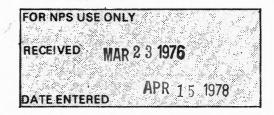
NAME				
HISTORIC	Hutchins House			
AND/OR COM	Sampson's Lot			
LOCAT	ION			
CITY, TOWN	Monkton		COUNTY Baltimore	STATE Maryland
РНОТО РНОТО СПЕДИ	REFERENCE R.M.N. Crosby, M	i.D.	DATE OF PHOTO	Jan. 1975
	all and a second s			
NEGATIVE FILI	Maryland Histori	cal Trust,	21 State Circle,	Annapolis, Md.
	Maryland Histori	cal Trust,	21 State Circle,	Annapolis, Md.
IDENT	Maryland Histori	Jan		Annapolis, Md.



Form No 10-301a (Pev. 10-7.)

> UNITED STATES DEPARTMENT OF THE INTERIOR NATIONAL PARK SERVICE

NATIONAL REGISTER OF HISTORIC PLACES **PROPERTY PHOTOGRAPH FORM**



SEE INSTRUCTIONS IN HOW TO COMPLETE NATIONAL REGISTER FORMS TYPE ALL ENTRIES ENCLOSE WITH PHOTOGRAPH

NAME

HISTORIC

Bridge House

PHOTO CREDIT R.M.N. Crosby, M. D.

AND/OR COMMON

Gwynn-Bacon-Durkee House

LOCATION Monkton

CI	T	٢,	TC)W	N	

X VICINITY OF

Jan. 1975 DATE OF PHOTO

COUNTY

Baltimore

NEGATIVE FILED AT

Maryland Historical Trust, 21 State Circle, Annapolis

IDENTIFICATION

PHOTO REFERENCE

DESCRIBE VIEW, DIRECTION, ETC. IF DISTRICT, GIVE BUILDING NAME & STREET

East (front) facade

PHOTO NO. 2

STATE

Maryland



Form No. 10-301a (Rev. 10-74)

UNITED STATES DEPARTMENT OF THE INTERIOR NATIONAL PARK SERVICE

NATIONAL REGISTER OF HISTORIC PLACES PROPERTY PHOTOGRAPH FORM

FOR NPS	SUSE	ONLY			
			0 0 10	76	
RECEIVE	ED	MAR	2 3 19	/0	
DATEEN	ITERE	b	PR 1	5 1976	

SEE INSTRUCTIONS IN HOW TO COMPLETE NATIONAL REGISTER FORMS TYPE ALL ENTRIES -- ENCLOSE WITH PHOTOGRAPH


1,	NAME				
	HISTORIC	Pearce-Enso	r House	in the second	
	AND/OR COMMON	Upper Crond	all		
2	LOCATION				
, ,	CITY, TOWN MON	kton	VICINITY OF	Baltimore	STATE Maryland
3	PHOTO REI	FERENCE			
	PHOTO CREDIT R	.M.N. Crosby	. M.D.	DATE OF PHOTO	1957
	NEGATIVE FILED AT	Maryland His	torical Trust, 2	1 State Circle	, Annapolis. Md.
4	IDENTIFIC	ATION	8		
	DESCRIBE VIEW, DIREC	CTION, ETC. IF DISTRICT; (GIVE BUILDING NAME & STREET		PHOTO NO.
	Southw	est (front)	facade		3



Form No. 10-301 (Rev. 10-74)

UNITED STATES DEPARTMENT OF THE INTERIOR NATIONAL PARK SERVICE

NATIONAL REGISTER OF HISTORIC PLACES PROPERTY MAP FORM



SEE INSTRUCTIONS IN HOW TO COMPLETE NATIONAL REGISTER FORMS TYPE ALL ENTRIES -- ENCLOSE WITH MAP

1 NAME

HISTORIC

Verdant Valley

AND/OR COMMON

Verdent Balley

2 LOCATION

	CITY, TOWN	Monkton	VICINITY OF	COUNTY Harford	STATE Maryland	
3	MAPRE	FERENCE				
	SOURCE	U.S.G.S. Phoenix 7.5 Minute Series				;
	SCALE	1:2400	DATE 1957			

. 4

REQUIREMENTS

TO BE INCLUDED ON ALL MAPS


- **1. PROPERTY BOUNDARIES**
- 2. NORTH ARROW
- **3. UTM REFERENCES**



Form No. 10-301a (Rev. 10-74)

UNITED STATES DEPARTMENT OF THE INTERIOR NATIONAL PARK SERVICE

NATIONAL REGISTER OF HISTORIC PLACES PROPERTY PHOTOGRAPH FORM



SEE INSTRUCTIONS IN HOW TO COMPLETE NATIONAL REGISTER FORMS TYPE ALL ENTRIES --IENCLOSE WITH PHOTOGRAPH

1,	NAME HISTORIC	Partridge House			
	AND/OR COMMON	Fruitful Valley			and the second
2	LOCATIO	N			•
6	CITY, TOWN	Monkton	VICINITY OF	COUNTY Baltimore	state Maryland
3	PHOTO RI	EFERENCE			
	PHOTO CREDIT	RM.N. Crosby,	M.D.	DATE OF PHOTO	Jan. 1975
	NEGATIVE FILED AT	Maryland Histo	rical Trust,	21 State Circle	e, Annapolis, Md.
4	IDENTIFIC DESCRIBE VIEW, DIF	CATION RECTION, ETC. IF DISTRICT, GIVE	BUILDING NAME & STREI	ET	PHOTO NO.



Form No. 10-301a (Rev. 10-74)

UNITED STATES DEPARTMENT OF THE INTERIOR NATIONAL PARK SERVICE

NATIONAL REGISTER OF HISTORIC PLACES **PROPERTY PHOTOGRAPH FORM**

FOR NPS US	E ONLY			
		407	<u> </u>	
RECEIVED	MAR	2 3 197	D	
DATE ENTER	ED.	APR 1	5 1978	

SEE INSTRUCTIONS IN HOW TO COMPLETE NATIONAL REGISTER FORMS TYPE ALL ENTRIES -- ENCLOSE WITH PHOTOGRAPH

1	NAME				
	HISTORIC	Breezewood			
	AND/OR COMMO	N			
2	LOCATIO	DN			
	CITY, TOWN	MonktonVICINIT	Baltimore	Maryland	
3	РНОТО I	REFERENCE			
	PHOTO CREDIT	R.M.N. Crosby, M.D.	DATE OF PHOTO	Jan.75	1
	NEGATIVE FILED	Maryland Historical T	rust, 21 State Circle	, Maryland	. 1.6
4		ICATION	and the second		
		DIRECTION ETC. IS DISTRICT GIVE BUILDING N	AME & STREET	PHOTO NO.	

DESCRIBE VIEW, DIRECTION, ETC. IF DISTRICT, GIVE BUILDING NAME & STREET

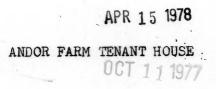


-	UNITED STATES DEPARTMENT OF TH NATIONAL PARK SERVICE	Maryland	COUNTY Baltimore					
1.	NATIONAL REGISTER OF HISTO							
	PROPERTY PHOTOGRAPH FO	FOR NPS USE OF	NLY					
	(Type all entries - attach to or enclose with photograph)		ENTRY NUMBER	DATE				
CON	COMMON: Bridge over Big Gunpowder River, Monkton							
-								
	2. LOCATION STREET AND NUMBER: Monkton Road over Big Gunpowder							
CITY OR TOWN: Monkton								
STA	Maryland	CODE COUNTY:	Baltimore	COD				
1		CARLES CONTRACTOR		 				
3. PHC	TO REFERENCE		PHOTO CREDIT: Dr. R. M. N. Crosby					
			*					
O PHO								
DA	DTO CREDIT: Dr. R. M. N. Cros	by	State Circle, Anna	apol:				
A. IDE	OTO CREDIT: Dr. R. M. N. Cros TE OF PHOTO: January 1975 GATIVE FILED AT: Maryland Historica NTIFICATION	by	State Circle, Anna	apol:				
A. IDE	OTO CREDIT: Dr. R. M. N. Cros TE OF PHOTO: January 1975 GATIVE FILED AT: Maryland Historica	by 1 Trust, 21	State Circle, Anna	apol:				

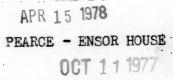


UNITED STATES DEPARTMENT OF THE INTERIOR NATIONAL PARK SERVICE	Maryland					
NATIONAL REGISTER OF HISTORIC PLACES	Baltimore					
PROPERTY PHOTOGRAPH FORM	FOR NPS USE ONLY					
(Type all entries - attach to or enclose with photograph)	APR 15 1000	DATI				
NAME Original Marker Stone, 1791 Survey	49 1078					
соммон:	10					
AND/OR HISTORIC:						
LOCATION		<u>ata da</u>				
Southwest of Corbett Road	Southwest of Corbett Road					
CITY OR TOWN:						
STATE: CODE COUNTY:	1.2	COD				
PHOTO REFERENCE	4	1.00				
PHOTO CREDIT: Dr. R. M. N. Crosby						
DATE OF PHOTO: January 1975						
NEGATIVE FILED AT: Maryland Historical Trust, 21 Sta	te Circle, An	napo				
4 IDENTIFICATION						
DESCRIBE VIEW, DIRECTION, ETC.						
Viewed from northwest.						
1 Charge of Laplace and the Control of Contr						









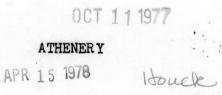


BRIDGE HOUSE APR 15 1978 Durkee










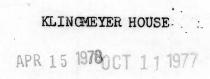






APR 1 5 1978 HOLMES - LAFLEY HOUSE . OCT 11 1977








BELLEFIELD APR 15 1978 Desterlund



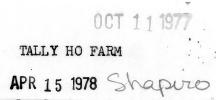




APR 15 1978

ALMONY'S TAVERN

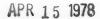












OCT 1 1 1977

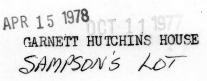
CODD HOUSE



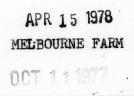
APR 1 5 1978 MONKTON HALL

OCT 11









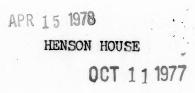




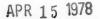


OCT 1 1 1977 Taylor





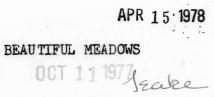




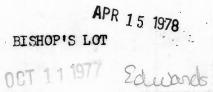
MeINTOSH TENANT HOUSE





















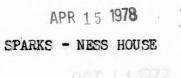


MONKTON MILL

AND MILLER'S HOUSE

APR 15 1978










APR 15 1978 onstable

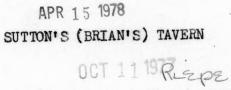














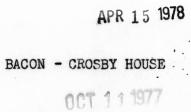




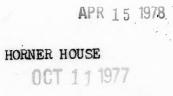


















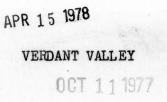


APR 15 1978 OCT 1 1 1977 MANOR VIEW FARM Patterson











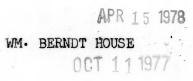




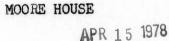






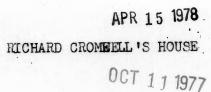






OCT 1 1 197







APR 15 1978 GUILD HOUSE 00111



