# **National Register of Historic Places Continuation Sheet**

SUPPLEMENT	ARY LISTING RECORD
NRIS Reference Number: 09000493	Date Listed: 06/29/2009
Property Name: Laroe Family Homestead H	listoric District
County: Lake	State: FL
	ter of Historic Places in accordance with the attached llowing exceptions, exclusions, or amendments, certification included in the nomination
Signature of the Keeper	<u>U/27/20</u> 7 Date of Action
Amended Items in Nomination:	
Section 5: Classification	
The classification of this property is hereby	changed to "District."
The property is best classified as a district (a function, but related in their historic associa	as the name indicates). The resources are disparate i tion.
The Florida State Historic Preservation Offi	ce was notified of this amendment.

Nominating Authority (without nomination attachment)

NPS Form 10-900 (Rev. 10-90

#### **United States Department of the Interior National Park Service**

### NATIONAL REGISTER OF HISTORIC PLACES REGISTRATION FORM

MAY 27 2009

RECEIVED 22809

-0018

This form is for use in nominating or requesting determinations for individual properties and districts.

Register of Historic Places Registration Form (National Register Bulletin 16A). Complete each item by marking "x" in the appropriate bex or by entering the information requested. If any item does not apply to the property being documented, enter "N/A" for "not applicable." For functions, architectural classification, materials, and areas of significance, enter only categories and subcategories from the instructions. Place additional entries and narrative items on continuation sheets (NPS Form 10-900a). Use a typewriter, word processor, or computer, to complete all items.

1 Name of Property	
1. Name of Property	
historic name <u>LAROE FAMILY HOMESTEAD HISTOR</u>	IC DISTRICT
other names/site number <u>FMSF#LA33548</u>	
2. Location	
street & number 3430 West County Road 44 & 2891 East	Orange Avenue N/A not for publication
city or town <u>Eustis</u>	
state Florida code FL cour	tv <u>Lake</u> <u>code</u> <u>069</u> <u>zip code</u> <u>32726</u>
3. State/Federal Agency Certification	
As the designated authority under the National Historic Preserva ☐ request for determination of eligibility meets the documentatic Historic Places and meets the procedural and professional requi ☐ meets ☐ does not meet the National Register criteria. I recor ☐ nationally ☐ statewide ☐ locally. (☐ See continuation shee	on standards for registering properties in the National Register of rements set forth in 36 CFR Part 60. In my opinion, the property mmend that this property be considered significant
Barbara C. Mattick DSHPO Signature of certifying official/Title Date	5/15/2009
Florida Department of State, Division of Historical Res State or Federal agency and bureau	ources, Bureau of Historic Preservation
In my opinion, the property ☐ meets ☐ does not meet the Natio comments.)	nal Register criteria. (□See continuation sheet for additional
Signature of certifying official/Title Date	
State or Federal agency and bureau	
4. National Park Service Certification	
I hereby certify that the property is:  Per entered in the National Register  See continuation sheet	Signature of the Keeper Date of Action  4/29/2009
☐ determined eligible for the National Register ☐ See continuation sheet.	
☐ determined not eligible for the National Register ☐ See continuation sheet.	
removed from the National Register.	
other, (explain)	

LaRoe Family Homestead Histori Name of Property	ic District	Lake Co., FL County and State			
5. Classification				-	
Ownership of Property (Check as many boxes as apply)	Category of Property (Check only one box)	Number of Resou (Do not include any pre	rces within Prope	r <b>ty</b> in the count)	
☐ private ⊠ public-local	buildings     district	Contributing	Noncontribut	ting	
☐ public-State ☐ public-Federal	☐ site ☐ structure ☐ object	9	2	buildings	
		0	0	sites	
		0	2	structures	
		0	0	objects	
		9	4	total	
Name of related multiple pro (Enter "N/A" if property is not part of		Number of contril	buting resources p onal Register	previously	
"N	/A"	0			
6. Function or Use				_	
Historic Functions (Enter categories from instructions)		Current Functions (Enter categories from instr	ructions)		
DOMESTIC: single dwelling	10.00 A 100 a a a a a a a a a a a a a a a a a a	DOMESTIC: single dw	elling		
INDUSTRY: manufacturing facili		INDUSTRY: manufactu	ring facility		
AGRICULTURE: animal facility,	storage	VACANT		_	
7. Description					
Architectural Classification (Enter categories from instructions)		Materials (Enter categories from	n instructions)		
Late 19th & 20th Century Revival/	Colonial Revival	foundation CONC	CRETE		
Other: Industrial		walls <u>CONCRET</u>	E		
Other: Agricultural		roof METAI			

Narrative Description (Describe the historic and current condition of the property on one or more continuation sheets.)

LaRoe Family Homestead Historic District	Lake Co., FL
Name of Property	County and State
8. Statement of Significance	
Applicable National Register Criteria (Mark "x" in one or more boxes for the criteria qualifying the property for National Register listing.)	Areas of Significance (Enter categories from instructions)
	SOCIAL HISTORY
a significant contribution to the broad patterns of our history.	ARCHITECTURE
☐ <b>B</b> Property is associated with the lives of persons significant in our past.	
C Property embodies the distinctive characteristics of a type, period, or method of construction or represents the work of a master, or possesses high artistic values, or represents a significant and distinguishable entity whose components lack individual distinction.	Period of Significance
marriada distribusion.	1941-1945
□ D Property has yielded, or is likely to yield information important in prehistory or history.	1949
Outtonia Complianations	Significant Dates
Criteria Considerations (Mark "x" in all the boxes that apply.)	1931
, , , , , , , , , , , , , , , , , , ,	1949
Property is:	
□ A owned by a religious institution or used for religious purposes.	Significant Person N/A
☐ B removed from its original location.	
	Cultural Affiliation
C a birthplace or grave.	N/A
D a cemetery.	
☐ E a reconstructed building, object, or structure.	Architect/Builder
☐ <b>F</b> a commemorative property.	Builder: Brown, Albert
☐ <b>G</b> less than 50 years of age or achieved significance	Builder: Madison, Fred
within the past 50 years	
Narrative Statement of Significance (Explain the significance of the property on one or more continuation sheets.)	
9. Major Bibliographical References	
Bibliography Cite the books, articles, and other sources used in preparing this form on one or Previous documentation on file (NPS):	more continuation sheets.)  Primary location of additional data:
<ul> <li>□ preliminary determination of individual listing (36 CFR 36) has been requested</li> <li>□ previously listed in the National Register</li> <li>□ previously determined eligible by the National Register</li> <li>□ designated a National Historic Landmark</li> <li>□ recorded by Historic American Buildings Survey</li> </ul>	State Historic Preservation Office
recorded by Historic American Engineering Record	#

LaRoe Family Homestead Historic District  Name of Property	Lake Co., FL County and State
10. Geographical Data	
Acreage of Property approx. 5 acres	
UTM References (Place additional references on a continuation sheet.)  1	
Zone Easting Northing Zone 2 See c	Easting Northing Ontinuation sheet
Verbal Boundary Description (Describe the boundaries of the property on a continuation sheet.)	
Boundary Justification (Explain why the boundaries were selected on a continuation sheet.)	
11. Form Prepared By	
name/title <u>Laurie, Murray/Robert O. Jones, Historic Preservationist</u>	
organization Bureau of Historic Preservation	date <u>May 2009</u>
street & number 500 South Bronough Street	telephone <u>850-245-6333</u>
citv or town Tallahassee state FL	zip code <u>32399-0250</u>
Additional Documentation	
Submit the following items with the completed form:  Continuation Sheets	
Maps .	
A USGS map (7.5 or 15 minute series) indicating the property's loc	ation.
A Sketch map for historic districts and properties having large acre	eage or numerous resources.
Photographs	
Representative black and white photographs of the property.	
Additional items (check with the SHPO or FPO for any additional items)	
Property Owner (Complete this item at the request of SHPO or FPO.)	
name Kenneth LaRoe and Earl Eugene and Cordella LaRoe	
street & number 22449 Lake Seneca Road	telephone 352-357-5377

Paperwork Reduction Act Statement: This information is being collected for applications to the National Register of Historic Places to nominate properties for listing or determine eligibility for listing, to list properties, and amend listings. Response to this required to obtain a benefit in accordance with the National Historic Preservation Act, as amended (16 U.S.C. 470 et seq.).

state FL

32736

zip code

Estimated Burden Statement: Public reporting burden for this form is estimated to average 18.1 hours per response including time for reviewing instructions, gathering and maintaining data, and completing and reviewing the form. Direct comments regarding this burden estimate or any aspect of this form to the Chief, Administrative Services Division, National Park Service, P.O. Box 37127, Washington, DC 20013-7127; and the Office of Management and Budget, Paperwork Reductions Projects (1024-0018), Washington, DC 20503.

city or town

Eustis

United States Department of the Interior National Park Service

## NATIONAL REGISTER OF HISTORIC PLACES CONTINUATION SHEET

Section number _	7	_ Page _	1	LAROE FAMILY HOMESTEAD
_				HISTORIC DISTRICT, LAKE
				COUNTY, FLORIDA

#### **SUMMARY**

The LaRoe Family Homestead Historic District is a complex of buildings located at the northwest corner of East Orange Avenue and West County Road 44 in Lake County, Florida. The nine buildings on the approximately five-acre parcel include a home built prior to the LaRoe's occupation (1880/1929), two buildings associated with poultry raising, a barn, three outbuildings, a residence and machine shop built in 1931, and a machine shop built in 1949. Noncontributing buildings and structures within the district include a pole barn, open carport, a swimming pool, and a barn built after the period of significance.

#### **SETTING**

The LaRoe Family Homestead Historic District is located on an approximately five-acre site owned by the LaRoe family on the eastern outskirts of Eustis, in Lake County. The area has essentially been rural until recently, but is undergoing development to the north and east. The house and machine shop constructed in 1931 face east and are set back from County Road 44 (sometimes called the DeLand Road) about 85 feet. The 1929 residence and 1949 machine shop face East Orange Avenue. The additional buildings are located in an informal arrangement to the north and west of these buildings. The property is level and is heavily wooded, with unpaved driveways and parking areas.

#### Buildings Contributing to the LaRoe Homestead Historic District

Clarence LaRoe House (Albert Brown house ca 1880/1929)
Poultry Brooder Building (ca1920)
Barn/Garage (ca 1900)
Stable (ca1900)
Shed (construction date unknown)
Small Chicken House (ca1937)
Earl and Fern LaRoe House (1931)
Original LaRoe Machine Shop (1931)
Second LaRoe Machine Shop (1949)

## NATIONAL REGISTER OF HISTORIC PLACES CONTINUATION SHEET

Section number	7	Page	2	LAROE FAMILY HOMESTEAD
				HISTORIC DISTRICT, LAKE
				COUNTY, FLORIDA

The Clarence LaRoe House (Albert Brown House) is a two-story wood frame, American Foursquare house located at 2891 East Orange Avenue (Photo #1). It was initially built by Albert L. Brown ca1880 but a second story and wrap-around porch was added in 1929. In 1929 Brown also added a continuous in-filled foundation of rock-faced concrete blocks fabricated on site. Clarence LaRoe and his family occupied the house in 1941.

Four large gables of equal size intersect with the brick chimney in the center of the metal roof. The front door is on the southwest façade. The local pine weatherboard exterior has been covered with vinyl siding. Fenestration on the second floor consists of evenly spaced six-over-six double-hung sash windows on each elevation. The one-story porch that wraps around three sides of the house was enclosed in 1970.

The interior walls and twelve-foot-high ceilings of the original rooms on the first floor still have the unpainted, bead-board pine paneling from ca1880. On the second floor the massive brick chimney that rises to the center of the roof is exposed on one wall of the master bedroom. The unfinished attic reveals the complex structure of the roof, which has four gables of equal size arranged around the central chimney. The basement, located below grade at the southwest section of the house, has a concrete floor and unfinished ceiling.

Albert Brown died in 1938 at the age of 68, and his wife, Hila, died in 1941. The house was acquired by Clarence, the oldest son of Earl and Fern LaRoe, in 1941. Clarence LaRoe, a machinist like his father, raised his family in the house during World War II and participated in the family's involvement with 4-H Club and Youth Agricultural Programs. The home is now owned by Earl Eugene LaRoe, the son of Clarence and Cordella LaRoe.

The **Poultry Brooder Building** is rectangular and built by Albert Brown ca1920 to raise poultry (Photo #2). It is located to the west of the Clarence LaRoe House. The lower section of the walls is of rock-faced concrete blocks similar to that of the adjacent residence. Weatherboard siding covers the upper portion of the walls. The metal roof has a monitor that extends the length of it. Originally a simple frame structure, Brown added rock-faced stone to the lower part of the exterior around 1929 when he used the same material as a base for his home. The building is in a state of disrepair with the metal roof rusted and the windows boarded up. Some of the original equipment is still inside of the

<sup>&</sup>lt;sup>1</sup> Interviews: Elta LaRoe Busby and Glen LaRoe, daughter and son of Earl and Fern LaRoe, June, 2007.

United States Department of the Interior National Park Service

## NATIONAL REGISTER OF HISTORIC PLACES CONTINUATION SHEET

Section number	7	Page	3	LAROE FAMILY HOMESTEAD
				HISTORIC DISTRICT, LAKE
				COUNTY, FLORIDA

building which was not available for inspection. Brown's brooder building was primarily for hatching fancy show chickens. He also manufactured animal feed in this structure, a practice continued by the LaRoes, who used the building for a time to raise chickens.

A frame **Barn/Garage** is to the west of the Clarence LaRoe House, and was built ca1900 by Albert Brown (Photo #3). He used it as a carriage house and barn. Later the LaRoes used it as a garage, storage of chicken feed and other agricultural materials. The roof, which has intersecting gables, is of metal, and the walls are clad in weatherboard siding. Three sets of double doors are on the east side, and a loading platform and two single doors are on the west side of the building, which is in a dilapidated condition.

A **Stable**, located north/west of the Barn/Garage is a narrow, rectangular frame building (Photo #4). Albert Brown built it around 1900. The LaRoe children stabled their horses in the building. It is in dilapidated condition and used for storage.

A Shed built by Brown at an unknown date is located to the west of the Earl and Fern LaRoe House (Photo #5). The LaRoes, who raised cattle and other livestock on pastures on adjacent land, used it for storage of feed and equipment. The frame building with a rusted metal roof is in dilapidated condition.

A Small Chicken House built in 1937 by the LaRoes is a square, brick building with partially open sides and a metal surfaced gable roof (Photo #6). Elta LaRoe, the daughter of Earl and Fern LaRoe, and some of the family's grandchildren raised poultry, rabbits, and other livestock as part of their 4-H Club activities. The building is in a dilapidated condition.

The **Earl and Fern LaRoe House** is a two story Colonial Revival Style home constructed in 1931 (Photo #7). It has a symmetrical façade, and the main block of the house is almost square, measuring 30 feet by 28 feet. On the façade a balanced fenestration consists of two paired windows on either side of the entrance at the first story, and two paired windows above them on the second story. The main entrance door is arched to match the curved wooden hood with brackets over the porch. It has a one-story solarium measuring 16 feet by 20 feet on the south side, set back four feet from the front and rear house walls (Photo #8). The side-gabled roof of the house is covered in metal, and a single brick chimney is placed near the center, slightly to the rear of the roofline. The roof of the solarium is also

United States Department of the Interior National Park Service

## NATIONAL REGISTER OF HISTORIC PLACES CONTINUATION SHEET

Section number	7	Page	4	LAROE FAMILY HOMESTEAD
_				HISTORIC DISTRICT, LAKE
				COUNTY, FLORIDA

gabled. The exterior of the building is of stuccoed concrete block with rock-faced concrete block quoins. Most of the original four-over-one wood-frame, double-hung sash windows remain. Fenestration on the other elevations is irregular. The house has a full basement and an attic. The basement is not evident from the east of the house as sand was built-up after the house was constructed to create the effect of the house being set on a rise. A door to the basement on the north side of the house opens to a stairway to the basement. The west elevation reveals a single door and two garage-style doors that also provide access to the area under the solarium (Photo #9). The exterior walls of the basement on the west are of rock-faced concrete blocks like the quoins. The concrete blocks were fabricated on site using fine washed sand from Lake Eustis.<sup>2</sup>

On the interior the original oak floors, plaster walls and ceilings remain. The living room extends across the entire east side of the house (Photo #10). An arched opening leads from the living room to the dining room in the southwest (Photo #11). The kitchen has the original wood cabinets and built-in storage units (Photo #12). The stairs at the north end of the living room lead to the four bedrooms and the bathroom on the second floor. The bathroom has the original tile floor. The stairs to the second floor continue up to the partially finished attic, used occasionally as an extra bedroom. The LaRoe family installed an unusual heating system in the house. A coal-burning furnace was installed in the basement, which has a concrete floor, and pipes were integrated into the interior spaces leading up to the attic, where they were vented into the brick chimney built into the attic. There are no fireplaces in the LaRoe House; heat was distributed to each room through vents from the furnace in the basement. In addition to this integrated heating system, the LaRoes also installed a solar water heating system. A large water tank placed on the originally flat roofed solarium supplied hot water to the kitchen and upstairs bathroom. A leak eventually developed in this system and it has been removed.

<sup>&</sup>lt;sup>2</sup> The contractor/builder specified fine, washed Lake Eustis sand for the fabrication of the blocks and the stucco used in the house. LaRoe Family papers.

United States Department of the Interior National Park Service

### NATIONAL REGISTER OF HISTORIC PLACES CONTINUATION SHEET

Section number	7	Page	5	LAROE FAMILY HOMESTEAD
				HISTORIC DISTRICT, LAKE
				COUNTY, FLORIDA

The solarium was enlarged to the south in 1960 and the original flat roof of the solarium has been replaced with a low-pitched gable roof. The original furnace has been replaced. The house has recently been restored to its original historic appearance and is in good condition.

The original LaRoe Machine Shop, built in 1931, is a one-story masonry building that measures 28' x 30' and has a side gabled metal roof (Photo #13). The exterior walls are of smooth concrete block with rock-faced concrete block quoins on the corners. Three wooden doors (two are folding) are fitted between concrete piers on the east façade. These resemble the doors in the west elevation of the 1931 house. There is a single door on the south elevation and a matching one on the north side of the building (Photo #14). Two large wooden doors that slide in flush with the building are placed at the west to open the building. One-over-one double hung sash windows are arranged on the sides and rear walls and under the gables on the sides. The unfinished interior has exposed beams and a concrete floor. The shop is presently used for storage and no longer functions as a machine shop. A metal standing seam roof has replaced the original asphalt shingled roof.

The second **LaRoe Machine Shop** was built in 1949, and is a large masonry vernacular industrial shop measuring 106 feet by 85 feet. It is built of concrete blocks and faces South Orange Avenue (Photo #15). A standing seam metal gable roof covers the higher two-story central section, and one-story shed roofed side sections that extend to the east and west. The south elevation of the building is reinforced with flat concrete pilasters on either side of the doors that extend from the ground to the roof. Beneath the eaves of the gable roof is a clerestory section filled with metal-framed windows. The same windows are installed along all sides of the shed-roofed sections (Photo #16). Large sliding metal doors at both gable ends open fully (Photo #17). There is one large door and three small doors in the south elevation, two in the north, and single doors on the east and west sides.

The shop floor is of poured concrete. The open steel truss framework and reused train track rails support the roof. A steel "I" beam running north/south along the east half of the work area provides a chain hoist for lifting heavy objects (Photo #18). An enclosed office with a small bathroom is located in the southeast corner of the shop, and a tool and parts storage area is located in the southwest corner. Another bathroom with an adjacent shower room is located north of the office to serve the main shop area. The rest of the shop is

### United States Department of the Interior National Park Service

### NATIONAL REGISTER OF HISTORIC PLACES CONTINUATION SHEET

Section number	7	Page	6	LAROE FAMILY HOMESTEAD
•				HISTORIC DISTRICT, LAKE
				COUNTY, FLORIDA

open (Photo #19). At present, a large number of metalworking machines used by the LaRoe family from the 1930s to the present are still in place.

The building was damaged several years ago during a hurricane and the roof has been replaced. Thorough repairs on the interior and exterior have been recently accomplished.

#### NONCONTRIBUTING RESOURCES

A 1948 open pole barn is north of the 1949 LaRoe Machine Shop (Photo #20). It has a metal roof and is divided into sections with shelving for storage. Corrugated metal encloses the west and east ends of the structure. Although the building is over fifty years old, it is unrelated to the significant historic activities.

A non-historic <u>swimming pool</u> surrounded by a chain link fence is located northwest of the Clarence LaRoe House (Photo #21).

A non-historic open carport is south of the Clarence LaRoe House (Photo #22).

An open <u>pole barn</u> with a metal roof is located on the north end of the LaRoe property, near County Road 44. It was constructed in the 1980s, and is used for storage (Photo #23).

**United States Department of the Interior National Park Service** 

## NATIONAL REGISTER OF HISTORIC PLACES CONTINUATION SHEET

Section number _	8	Page	1	LAROE FAMILY HOMESTEAD
				HISTORIC DISTRICT, LAKE
	_			COUNTY, FLORIDA

#### **SUMMARY**

The LaRoe Family Homestead Historic District is nominated to the National Register for its local significance under Criteria A and C in the areas of Social History for the family's activities during World War II and association with the Office of War Information, and Architecture for the 1931 house, and 1949 machine shop. During World War II, the LaRoes, including the women of the family, operated a machine shop on the property that made parts for military aviation. Photographs of their small shop appeared in national media as part of the Office of War Information publicity program and help document their contribution to the war effort. The family's Youth Agricultural Extension activities taught children animal husbandry skills and greater self reliance during the war years. Included in the LaRoe Homestead district is their 1931 machine shop, the Earl and Fern LaRoe House, Clarence LaRoe House, four farm buildings, and a shed. The 1931 house is an excellent example of a Colonial Revival Style house. Built after World War II, the 1949 machine shop is nominated for its industrial architecture. The period of significance is 1931; 1942 – 1945; and 1949.

#### **HISTORIC CONTEXTS**

#### **Lake County and Eustis**

The original homesteaders in Eustis staked their claims in 1875. By 1880, railroads were extended into the region, further stimulating growth and development. Lake County evolved from the subdivision of larger counties, and was created as a separate county in 1887 by combining former sections of Orange County and Sumter County. Tavares was named the county seat the following year. Drawn by the healthful climate and natural attractions of the Lake Region, affluent northerners moved to Eustis and the town expanded and prospered. Sawmills and millworks were kept busy supplying materials for construction and many citrus groves were established. Eustis was first incorporated in 1883 and re-incorporated in 1887 when it became part of Lake County. The city continued to flourish, despite the devastating freezes of the late 19<sup>th</sup> century that decimated the orange industry. The local paper, *The Semi-Tropical*, recorded the thriving commercial life of the city in 1885 along Bay Street and Magnolia Avenue. Many of the early buildings

<sup>&</sup>lt;sup>1</sup> William T. Kennedy,, Ed. *History of Lake County, Florida: Narrative and Biographical*. (Tavares, FL: Lake County Historical Society, 1988) 51-52

### NATIONAL REGISTER OF HISTORIC PLACES CONTINUATION SHEET

Section number	8	_ Page _	2	LAROE FAMILY HOMESTEAD
		_		HISTORIC DISTRICT, LAKE
				COUNTY, FLORIDA

still stand and contribute to the Downtown Eustis Historic District, listed on the National Register of Historic Places in 2002. Docks and boathouses were built on the shores of Lake Eustis and as many as fifty yachts called Eustis homeport. *The Semi-Tropical* covered regattas, golfing, theatricals, and other sports and entertainment. In the early 20<sup>th</sup> century Ferran Park (NR 1994) was created on the east shore of Lake Eustis, adjacent to the business district, and a band shell was erected. This became the center of social and recreational activities and events such as the annual George Washington Day festival in February, at the height of the tourist season. The citrus industry revived and packing houses shipped millions of boxes of oranges to northern markets. In 1923, The Fountain Inn opened a luxurious Mediterranean Revival Style hotel built Frank D. Waterman, who was head of the Waterman Fountain Pen Company. The Depression had an adverse effect on the tourist sector in the 1930s, and little new building was seen in the older residential and business districts of Eustis during the next few decades. During World War II, an Army Signal Corps base was established at the Lake County Fairgrounds in Eustis, and occupied buildings built in 1938-1939 by the WPA.

The citrus growing industry grew in Central Florida after the railroad system expanded into the interior of the state in the late nineteenth century and it became possible to efficiently ship citrus to northern markets. In the 1880s, early settlers in Lake County planted orange trees as soon as their land was cleared, shipping crates of citrus from the depot built in downtown Eustis. Despite freezes in the 1890s that destroyed some groves, trees were replanted and citrus production remained one of the mainstays of the Lake Region economy, until severe freezes in the 1950s again killed orange trees by the thousands.

#### World War II in Florida

World War II directly affected Floridians in many ways. More than a quarter of a million Floridians served in the military and Florida farms and groves contributed their agricultural

<sup>&</sup>lt;sup>2</sup> City of Eustis Downtown Historic District, National Register of Historic Places nomination, 2002.

<sup>&</sup>lt;sup>3</sup> The Semi-Tropical. Eustis, Florida. Various issues between 1880-1890 in the collection of the Eustis Public Library.

<sup>&</sup>lt;sup>4</sup> Kennedy, 56.

<sup>&</sup>lt;sup>5</sup> "Lake County Fair, Eustis". Brochure, Eustis Historical Society Collection.

<sup>6</sup> http://dhr.dos.state.fl.us/facts/history/summary/

<sup>&</sup>lt;sup>7</sup> Frank W. Savage. "Pioneering in Florida." And "Lake County Citrus Breeding." *Lake County Then and Now.*, July, 1958.

## NATIONAL REGISTER OF HISTORIC PLACES CONTINUATION SHEET

Section number	8	Page _	3	LAROE FAMILY HOMESTEAD
				HISTORIC DISTRICT, LAKE
				COUNTY, FLORIDA

products to the war effort. Civilians found employment in the military bases, shipyards and other industries that expanded during the war. The population observed rationing, supported war-bond drives, and gathered materials for supply packages for troops. Florida's good flying weather and flat terrain made it ideal for pilot training schools, and by the end of the war forty airfields were in operation. Military training programs also took over many facilities originally built for the tourism and education, such as resort hotels and college campuses. The civilians observed blackouts, and learned that enemy submarines were detected offshore and that coastal patrols guarded the Florida beaches. Following the war, many of the servicemen who had spent time in Florida during their military training settled permanently with their families, creating a building boom in the state. 8

The Office of War Information was a United States government agency during the war from June 1942 until September 1945. The office coordinated the release of domestic war news using radio, posters, and coordinating with newspapers, magazines, and motion pictures. They aimed to promote patriotism, and to recruit women into war related work. During 1942 and 1943, the office contained two photographic units whose photographers documented the country's mobilization during the early years of the war, concentrating on such topics as aircraft factories and women in the workforce. The Office of War Information photography branch, formed in 1942, evolved from the Farm Service Administration established by President Franklin Roosevelt in 1937 to document domestic life in America during the Depression. Congressional opposition to some of the office's domestic operations resulted in curtailed funds and some restrictions placed on their work for the remainder of the war.

#### The LaRoe Family Homestead

Earl and Fern LaRoe were married in Texas in 1914. They moved to Eustis, Florida, in the 1920s because Fern LaRoe's parents had settled there and Earl LaRoe found work as an automobile mechanic. They had four sons and a daughter, and after renting a house from Albert L. Brown east of Eustis, they purchased a large lot just north of the house built by Brown ca1880. Fern Crooks LaRoe, who had grown up in Cleveland, Ohio, planned the

<sup>&</sup>lt;sup>8</sup> Charlton W. Tebeau. "A History of Florida." (Miami: Univeristy of Miami, 1980), 416-421.

<sup>&</sup>lt;sup>9</sup> Carl Fleischhauer and Beverly W. Brannan. *Documenting America*, 1935-1943. (Berkeley, University of California Press, 1988) 1-6.

### NATIONAL REGISTER OF HISTORIC PLACES CONTINUATION SHEET

Section number	8	Page	4	LAROE FAMILY HOMESTEAD
				HISTORIC DISTRICT, LAKE
				COUNTY, FLORIDA

new house the family built on the property in 1931 based on the design of one in Cleveland. According to the LaRoe family, the total construction cost was \$4,000.<sup>10</sup> In addition to the two-story house, the LaRoes also built a one-story shop to the north of the house in 1931. It was used as a machine and repair shop for Earl LaRoe's business. Earl LaRoe, like his father before him, was a skilled blacksmith. He specialized in auto repair, but would take on almost any machining task and taught his four sons his trade. The LaRoes lived a semi-rural life on the outskirts of Eustis, raising a variety of livestock (chickens, rabbits, horses, and cattle) and taking an active part in 4-H and other programs sponsored by the Florida Farm Bureau. Clarence LaRoe dedicated more than thirty years of his life to working with the Lake County Fair and Livestock Show and to 4-H youth activities, beginning in the 1930s. Members of the LaRoe family still live in the two houses and have been honored over the years for their continued support of agriculture in Florida.<sup>11</sup>

#### ARCHITECTURAL CONTEXT

#### **Colonial Revival**

After the celebration of the nation's centennial in 1876, passion for early American culture, particularly for the architectural legacy of the colonial period, swept the country. This resulted in the revival of interest in the style of 18<sup>th</sup> century Georgian and Federal Style homes with their three-bay symmetrical facades and classical decorative elements. <sup>12</sup> The Colonial Revival house, which was popular throughout the United States until the 1940s (and has never really gone out of favor), had distinctive identifying features: a symmetrical façade, a centered front door accentuated with a decorative crown or pediment, and windows with double-hung sashes with multi-pane glazing. This house type was rarely a historically correct copy of an early American dwelling, but lent itself well to free interpretation and vernacular variations. The two-story adaptation with a side-gabled roof with a chimney placed at the center was particularly popular as it easily accommodated side wings and additions. The Colonial Revival Style lent itself equally well to wooden and masonry homes.

<sup>&</sup>lt;sup>10</sup> The contractor/builder was Fred Madison. His typed, but undated and unsigned, specifications are part of the LaRoe Family Papers.

Margie LaRoe. "LaRoe Family Agragrian and Animal Husbandry Uses for LaRoe Historic District Buildings." Manuscript in LaRoe Family collection, January, 2009.

<sup>&</sup>lt;sup>12</sup> Herbert Gottfried and Jan Jennings. *American Vernacular Design*, 1870-1940. (New York: Van Nostrand Reinhold, 1985) 190.

United States Department of the Interior National Park Service

## NATIONAL REGISTER OF HISTORIC PLACES CONTINUATION SHEET

Section number	8	Page	5	LAROE FAMILY HOMESTEAD
				HISTORIC DISTRICT, LAKE
				COUNTY, FLORIDA

#### **Industrial Architecture**

The need for large spaces to manufacture, assemble, and store modern industrial products in the eighteenth and twentieth centuries led designers of industrial buildings to adopt a rectangular plan that provided the generous interior dimensions needed for machine shops, train stations, and warehouses, with a high central section extending along the entire roofline and forming a clerestory set with windows that provided additional lighting and ventilation. Examples of similar buildings in Florida can be viewed in photographs of the Daytona Beach Boat Works, the machine shop built by the US Navy in Green Cove Springs in the 1940s, and the Gibbs Gas Engine Company machine shop in Jacksonville.<sup>13</sup>

#### **HISTORIC SIGNIFICANCE**

The LaRoe Machine Shop became an active part of the war effort in 1942, when Earl LaRoe secured a contract from the DeLand Pool. The Pool was a complex of small manufacturing and fabricating shops in Central Florida organized by Vearne C. Babcock, head of Babcock Aircraft Corporation of DeLand. Babcock's first contract was for assembly-stands on which airplane motors could be assembled. The plans called for worm gears and drives, which Babcock could not produce. They turned the job over to Earl LaRoe whose first small contract was accomplished on time to the exact specifications. LaRoe took on more and more orders. This involved acquiring specialized machinery, which was added to the equipment already installed in the shop. <sup>14</sup> [Figures 11-15]

Three of the LaRoe sons enlisted in the Army Air Corps and were stationed in the Pacific for most of the war, so Earl LaRoe depended on his oldest son, Clarence, a family man not subject to the draft, and his wife Fern; his sister Ruby LaRoe Laurence; and a few older men with machining experience. The activities of the LaRoe Machine Shop, particularly the role played by the women of the family, caught the attention of the Office of War Information who coordinated the media to present material that reflected American values

The Florida Photographic Collection revealed numerous examples of early to mid-twentieth century buildings of similar configuration in Florida. Major national manufacturers also used this type of building for machine shops, which the LaRoe family would also have known about.

<sup>&</sup>lt;sup>14</sup> "Babcock Aircraft Corporation Puts DeLand on Industrial Map." *The Miami Citizen*, April 15, 1943. 19. (LaRoe Papers) Interview with Elta LaRoe Busby, June 20, 2007; Interview with Glen LaRoe, June 29, 2007.

### NATIONAL REGISTER OF HISTORIC PLACES CONTINUATION SHEET

Section number	er <u>8</u>	Page	6	LAROE FAMILY HOMESTEAD
				HISTORIC DISTRICT, LAKE
				COUNTY, FLORIDA

and domestic support of defense mobilization. <sup>15</sup> A professional photographer, Howard R. Hollem, was sent to Central Florida to take photographs that could be distributed to the media to show different aspects of the nation's hometown defense production. In 1942, Hollem took a number of black and white photographs of the shop, the family working in the shop, and of the LaRoe's home life [Figures 1&2]. He also took pictures of the family matriarch, Mrs. Katy LaRoe, who moved from Texas to Florida, to take over the role of cooking and caring for the family [Figure 3]. "Four Generations for Defense" was one photo heading, and "Grandmothers, U. S. A." (image of Ruby Laurence and Fern LaRoe at the lathe) appeared in the *New York Herald Tribune* [Figure 4]. Photographs of Fern LaRoe; her sister-in-law, Ruby; her daughter-in-law, Edna LaRoe; and "Granny" Katy LaRoe appeared in a number of national publications. <sup>17</sup> These photographs are now a part of the collection of the Library of Congress in the Print and Photograph Collection.

Mrs. LaRoe and her family were active in Youth Agricultural Extension activities and raised rabbits, chickens, pigs, horses, and cattle on their property during the war years in addition to their industrial activities.<sup>18</sup> The program was intended to teach greater self-reliance for children and citizens during the war years when resources were scarce. The LaRoe family's continued activities in these areas and support agricultural facilities were a natural advantage.

Mrs. Fern LaRoe received a commendation FOR PATRIOTIC SERVICE from the Florida Agricultural Extension Service, signed by Governor Spessard Holland, September 15,

Allan M. Winkler. The Politics of Propaganda: The Office of War Information, 1942-1945. (New Haven: Yale University Press, 1978), 1, 31, 34, 71. The Office of War Information (OWI) was established by an Executive order of June 13, 1942, "in recognition of the right of the American people and of all other peoples opposing the Axis oppressors to be truthfully informed about the common war effort." Records of the Office of War Information are held in the National Archives

<sup>&</sup>lt;sup>16</sup> "Four Generations for Defense: Sunday Sentinal-Star, Orlando, May 3, 1942. "Grandmothers U. S. A. New York Herald Tribune, Picture News, September 6, 1942 and in The Florida Times Union, June 22, 1942. The photo also appeared on the front page of the Columbus (Ohio) Evening Dispatch, September 4, 1942. (LaRoe Papers).

Photographs of the LaRoe shop appeared in *The Ladies Home Journal*, June, 1943; *World at War*, October, 1942; *Look*, October 1943; *Women in War Work*, 1943; and *Popular Science*, May, 1943 (Clippings in the LaRoe Papers).

Elta LaRoe Busby interview, June 20, 2007. In 1978 a new pavilion was named for Clarence LaRoe at the fairgrounds in Eustis, and in 2007, Earl Eugene and Cordella LaRoe were named to the 4-H Hall of Fame for their work helping young people in the 4-H programs over the years.

## NATIONAL REGISTER OF HISTORIC PLACES CONTINUATION SHEET

Section number _	8	_ Page _	7	LAROE FAMILY HOMESTEAD
		_		HISTORIC DISTRICT, LAKE
				COUNTY, FLORIDA

1942, that read "by assisting rural families to participate more effectively in war emergency work." While members of the LaRoe family in Eustis were carrying out their wartime activities, the three younger sons, Jim, Forest, and Glen were serving in the Air Force in the Pacific. Joseph Busby, the husband of Elta, their only daughter, also served in the Pacific. Near the end of the war, the LaRoes received notice that their son, Jim, who had been captured by the Japanese, had died. After being forced to work as a mechanic in the Philippines, Jim LaRoe and other prisoners being transported to Japan were lost at sea when the ship sank on October 24, 1944. <sup>19</sup>

After World War II the LaRoe's business activities returned to local services. In 1949, Earl LaRoe and his three remaining sons, Clarence, Forest and Glen, and grandson Earl Eugene, with the help of Fern LaRoe as the bookkeeper and office manager, built a large new machine shop on their property facing East Orange Avenue, and moved their equipment and operation to the new location [Figures 5&6]. They designed and installed irrigation systems for citrus groves, built specialized grove trucks, parts for packing houses, and docks for the growing recreational fishing interests in the Lake Region. In 1939, Earl LaRoe had designed and built a farm chopper that was displayed by the Florida Agricultural Extension Service at the Citrus Exposition. Subsequently, this equipment was fabricated in the shop for area citrus growers.<sup>20</sup>

#### ARCHITECTURAL SIGNIFICANCE

The 1949 LaRoe Machine Shop is architecturally significant at the local level. This building plan utilizing a central two-story high open space with gable roof and one-story side wings with shed roofs is found historically in industrial shops and barns throughout the country. The flexible interior space lent itself to various industrial work and storage arrangements. The form is often referred to as a monitor barn type that historically was used for housing horses and cattle, and storage of hay or machinery. The high central area maximized interior light and ventilation. The LaRoes' machine shop with concrete floor, block perimeter walls, steel trusses supported by tall round steel posts provided a wide central work space. The LaRoes' design with its continuous banks of clearstory windows lit their central work space, and office, storage, and restrooms were located within the side wings. The LaRoes utilized early twentieth century railroad rails for some of the beams

<sup>&</sup>lt;sup>19</sup> Etta-LaRoe Busby Interview

<sup>&</sup>lt;sup>20</sup> Eugene LaRoe, interview, October 30, 2007.

**United States Department of the Interior National Park Service** 

## NATIONAL REGISTER OF HISTORIC PLACES CONTINUATION SHEET

Section number	8	Page	8	LAROE FAMILY HOMESTEAD
_				HISTORIC DISTRICT, LAKE
				COUNTY, FLORIDA

within the shop. An overhead crane rail runs across one side of the central space. The integrity of the machine shop is high, and the building was thoroughly refurbished recently after withstanding a hurricane. The LaRoes continued to operate an active business from the building for the next few decades and still have an active occupational license.

The 1931 Earl and Fern LaRoe House is an excellent example of the Colonial Revival Style with Bungalow elements. The tasteful and quality craftsmanship of the LaRoes is exhibited in the concrete block home with smooth plastered exterior walls contrasted to the rusticated block quoins and foundation. The porch hoods with thick brackets and the multi-light arched front door adds a gravity to the symmetrical façade, a hallmark of the style. The 3/1 wooden sash windows and exposed rafter ends, the stairway's large square newel and square stock balusters, and natural wood kitchen cabinets show a bungalow influence. The level of integrity of the house is quite high.

## NATIONAL REGISTER OF HISTORIC PLACES CONTINUATION SHEET

Section number _	9	_ Page _	1	LAROE FAMILY HOMESTEAD
				HISTORIC DISTRICT, LAKE
				COUNTY, FLORIDA

#### **BIBLIOGRAPHY**

- "Babcock Aircraft Corporation Puts DeLand on Industrial Map." *The Miami Citizen*, April 15, 1943.
- Bolles, Marie. "LaRoe Machine Shop Is Real Example of Family Business." *Eustis Lake Region News*. June 15, 1950.
- City of Eustis Downtown Historic District. Nomination to the National Register of Historic Places, 2002.
- Fleischhauer, Carl, and Beverly W. Brannan, eds. *Documenting America*, 1935-1943. Berkeley: University of California Press, 1988.
- "Four Generations for Defense: Sunday Sentinal-Star, Orlando, May 3, 1942.
- Gottfried, Herbert, and Jan Jennings. *American Vernacular Design*, 1870-1940. New York: Van Nostrand Reinhold, 1985.
- "Grandmothers U.S.A." New York Herald Tribune, Picture News, September 6, 1942.
- Kennedy, William T., Ed. *History of Lake County, Florida: Narrative and Biographical*. Tavares, Florida: Lake County Historical Society, 1988.
- "Lake County Fair, Eustis." Brochure, Eustis Historical Society Collection.
- LaRoe, Margie "LaRoe Family Agrarian and Animal Husbandry Uses for LaRoe Historic District Buildings." Manuscript in LaRoe Family Papers, January, 2009.
- LaRoe Family Papers. Margie LaRoe, archivist. Eustis, Florida.
- Library of Congress, Print and Photograph Collection. Farm Security Administration: Office of War Information Black and White Negatives, 1935-1945.

### United States Department of the Interior National Park Service

## NATIONAL REGISTER OF HISTORIC PLACES CONTINUATION SHEET

Section number _	9	Page _	2	LAROE FAMILY HOMESTEAD HISTORIC DISTRICT, LAKE COUNTY, FLORIDA
McAlester, Virginia, Alfred A. Kn			A Field	d Guide to American Houses. New York:
Savage, Frank W. ".  County Then		_		'Lake County Citrus Breeding." Lake
The Semi-Tropical. I collection.	Eustis nev	wspaper, var	ious iss	ues, 1885-1890. Eustis Public Library
Tebeau, Charlton. A	History o	of Florida.(	Coral G	ables, University of Miami Press, 1980.
Winkler, Allan M. 7 1945. New H			-	The Office of War Information, 1942- 1978.
INTERVIEWS				
Busby, Elta LaRoe I	nterviewe	ed by Murra	y D. La	urie, June 20, 2007.
LaRoe, Glen, Margie 2007, Eustis,		Gene LaRo	e. Inter	viewed by Murray D. Laurie, June 29,
OTHER http://dhr.dos.state.fl	.us/facts/	<u>history/sum</u>	mary/	

http://www.floridamemory.com/OnlineClassroom/FloridaWWII/history.cfm

### **United States Department of the Interior National Park Service**

### NATIONAL REGISTER OF HISTORIC PLACES CONTINUATION SHEET

Section number	10	_ Page _	1	LAROE FAMILY HOMESTEAD
				HISTORIC DISTRICT, LAKE
				COUNTY, FLORIDA

#### **VERBAL BOUNDARY DESCRIPTION**

According to the Lake County Property Appraiser the LaRoe properties are described as:

NW 1/4 OF SE 1/4 OF NW 1/4 W OF HWY 44A--LESS S 300 FT OF E 570 FT NW 1/4 OF SE 1/4 OF NW 1/4-- ORB 3067 PG 9 ORB 3211 PG 1185 and

S 300 FT OF E 570 FT OF NW 1/4 OF SE 1/4 OF NW 1/4 W OF HWY 44-A--LESS R/W HWY 44-- ORB 420 PG 663

Parcel numbers 07-19-27-0002000002902 and 07-19-27-000200003500 1443202

#### **BOUNDARY JUSTIFICATION**

The property is historically associated with the LaRoe Family Homestead Historic District.

### NATIONAL REGISTER OF HISTORIC PLACES CONTINUATION SHEET

Section number _	Photo	Page	1	LAROE FAMILY HOMESTEAD
_				HISTORIC DISTRICT, LAKE
				COUNTY, FLORIDA

#### PHOTOGRAPHIC LIST

- 1. LaRoe Family Homestead Historic District, 3430 County Road 44A and 2755 and 2891 East Orange Avenue, Eustis
- 2. Lake County, Florida
- 3. Murray D. Laurie
- 4. January, 2009
- 5. Murray D. Laurie, Gainesville
- 6. Clarence LaRoe House, south façade, facing east
- 7. Photo 1 of 23

Information for items 1-5 is the same for all photographs.

- 6. Poultry Brooder Building, east elevation, facing northwest
- 7. Photo 2 of 23
- 6. Barn/Garage, southeast elevation, facing northwest
- 7. Photo 3 of 23
- 6. Stable, northwest elevation, facing south
- 7. Photo 4 of 23
- 6. Shed, east elevation, facing west
- 7. Photo 5 of 23
- 6. Small Chicken House, east elevation, facing northwest
- 7. Photo 6 of 23
- 6. Earl & Fern LaRoe House, northeast corner, facing southwest
- 7. Photo 7 of 23
- 6. Earl & Fern LaRoe House, southeast corner, facing northwest
- 7. Photo 8 of 23

## NATIONAL REGISTER OF HISTORIC PLACES CONTINUATION SHEET

Section number _	Photo	Page	2	LAROE FAMILY HOMESTEAD
				HISTORIC DISTRICT, LAKE
				COUNTY, FLORIDA


- 6. Earl & Fern LaRoe House, west elevation, facing southeast
- 7. Photo 9 of 23
- 6. Earl & Fern LaRoe House, living room, facing west
- 7. Photo 10 of 23
- 6. Earl & Fern LaRoe House, living room, facing east
- 7. Photo 11 of 23
- 6. Earl & Fern LaRoe House, kitchen, facing south
- 7. Photo 12 of 23
- 6. 1931 Machine Shop, east elevation, facing northwest
- 7. Photo 13 of 23
- 6. 1931 Machine Shop, south elevation, facing north
- 7. Photo 14 of 23
- 6. 1949 Machine Shop, south elevation, facing north
- 7. Photo 15 of 23
- 6. 1949 Machine Shop, east elevation, facing southwest
- 7. Photo 16 of 23
- 6. 1949 Machine Shop, north elevation, facing southeast
- 7. Photo 17 of 23
- 6. 1949 Machine Shop interior, facing north
- 7. Photo 18 of 23
- 6. 1949 Machine Shop interior, facing north
- 7. Photo 19 of 23
- 6. 1948 Pole Barn (non-contributing), south elevation, facing east
- 7. Photo 20 of 23

### **United States Department of the Interior National Park Service**


## NATIONAL REGISTER OF HISTORIC PLACES CONTINUATION SHEET

Section number _	Photo	_ Page _	3	LAROE FAMILY HOMESTEAD
				HISTORIC DISTRICT, LAKE
				COUNTY, FLORIDA

- 6. Swimming Pool (non-contributing), facing northeast
- 7. Photo 21 of 23
- 6. Carport (non-contributing), facing southeast
- 7. Photo 22 of 23
- 6. Storage Barn (non-contributing), facing east
- 7. Photo 23 of 23



**Figure 1 : TITLE:** De Land, Florida. De Land pool of small machine shops forming a sub-contracting group for war production. April 1942, by Howard R. Hollem. **CALL NUMBER:** LC-USW3- 056268-C [P&P]



**Figure 2:** TITLE: De Land pool. La Roe shop. Interior of the La Roe garage shop at Eustis, Florida, showing the precision machines on which the La Roe family is turning out vital parts for a million dollar pool war contract centering at De Land, Florida. April 1942, by Howard R. Hollem. **ALL NUMBER:** LC-USE6-D-005420 [P&P]



**Figure 3:** TITLE: De Land pool. La Roe shop. Seventy-five-year-old Mrs. Katie La Roe, great-grandmother of the family, does the cooking for the La Roe production group at Eustis, Florida to give other members of the family more time for war work in their garage machine shop. The La Roe family forms an important unit in the De Land, Florida industrial. April 1942, photograph by Howard R. Hollem. **CALL NUMBER:** LC-USE6- D-005422 [P&P]

(Mrs. Katie LaRoe is posed in the northwest corner of the kitchen. The cabinets are still in place.)



Figure 4: TITLE: De Land pool. La Roe shop. Two grandmothers who are keeping up the production schedule of the La Roe's family shop at Eustis, Florida in processing vital parts for the De Land pool. At the left is Mrs. Ruby Laurence, Mr. La Roe's sister who came down from the north for a visit and stayed south to work on war production. At right is Mrs. LaRoe. April 1942, by Howard R. Hollem CALL NUMBER: LC-USE6-D-005425 [P&P] See also same image used in Picture News, New York Herald Tribune




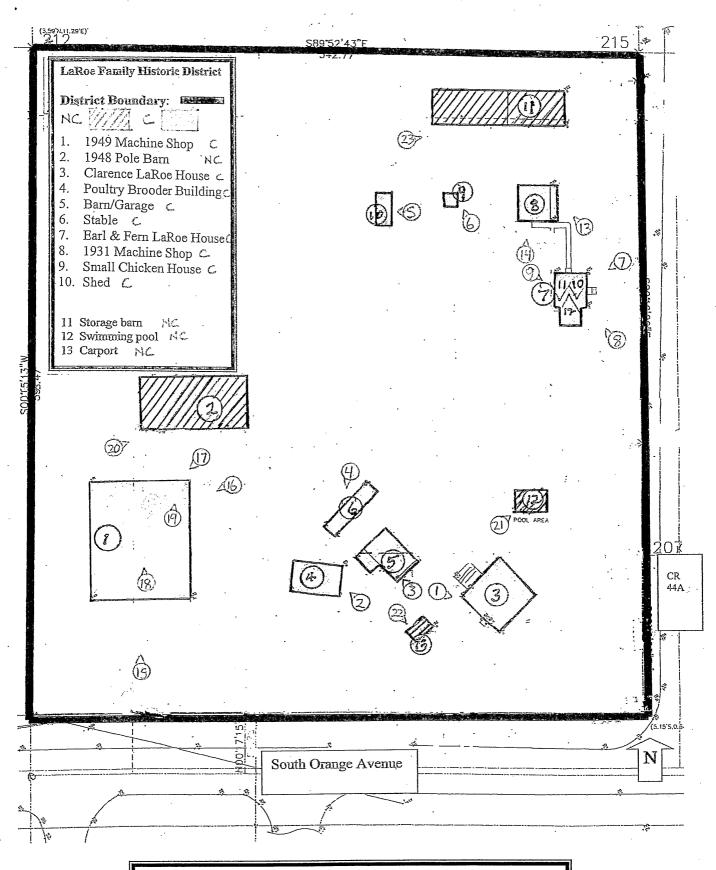


Figure 5: 1949 Shop under construction




'igure 6: Circa 1950 photo of interior of 1949 machine shop with Mr. and Mrs. LaRoe, three sons and one grandson. (Grandson Gene, far right, and his sons are the present owners)





LAROE FAMILY HOMESTEAD HISTORIC DISTRICT Lake County, Florida

NATIONAL REGISTER SITE BOUNDARY AND PHOTO DIAGRAM



Site Map #2

LaRoe Family Homestead Historic District

(The two LaRoe parcels (1443202 and 1443211) are marked by the broken lines.)