


> UNITED STATES DEPARTMENT OF THE INTERIOR NATIONAL PARK SERVICE

NATIONAL REGISTER OF HISTORIC PLACES PROPERTY PHOTOGRAPH FORM




SEE INSTRUCTIONS IN HOW TO COMPLETE NATIONAL REGISTER FORMS TYPE ALL ENTRIES -- ENCLOSE WITH PHOTOGRAPH

| 1 | NAME | | | | | | | |
|---|-----------------|---------------------------------|--------------------|----------|-----------|--|--|--|
| | HISTORIC | SEQUOYAH'S CABIN | | | | | | |
| | AND/OR COM | Mon Sequoyah's Cabin | | | | | | |
| 2 | LOCAT | TION | | | | | | |
| | CITY, TOWN | | VICINITY OF | Oklahoma | Sequevan | | | |
| 3 | PHOTO REFERENCE | | | | | | | |
| | PHOTO CREDI | | | | July 1975 | | | |
| | NEGATIVE FIL | EDAT Historic Sites Sur | vey, Washington, D |).C. | | | | |
| 4 | IDENT | IFICATION | | | | | | |
| | DESCRIBE VIE | W. DIRECTION, ETC. IF DISTRICT, | PHOTO NO. | | | | | |
| 7 | View of t | he actual cabin fro | er | 1 | | | | |



> UNITED STATES DEPARTMENT OF THE INTERIOR NATIONAL PARK SERVICE

NATIONAL REGISTER OF HISTORIC PLACES PROPERTY PHOTOGRAPH FORM



SEE INSTRUCTIONS IN HOW TO COMPLETE NATIONAL REGISTER FORMS TYPE ALL ENTRIES -- ENCLOSE WITH PHOTOGRAPH

| NAME | | | | |
|--------------|---------------------|-------------------------|-------------------|--------------------|
| HISTORIC | SEQUOYAH'S C | ABIN | | |
| AND/OR COM | MON Sequoyah's C | abin | | |
| LOCAT | ION | | | |
| CITY, TOWN | | VICINITY OF | STATE Oklahoma | соинтү Sequoyah |
| РНОТС | REFEREN | CE | | |
| PHOTO CREDIT | Joseph Scott | Mendinghall | DATE OF PHOTO | July 1975 |
| | DAT Histori | c Sites Survey, Washing | | |


IDENTIFICATION

DESCRIBE VIEW. DIRECTION. ETC. IF DISTRICT. GIVE BUILDING NAME & STREET Sequoyah's Cabin 1855 addition, looking southeast. PHOTO NO. 2



> UNITED STATES DEPARTMENT OF THE INTERIOR NATIONAL PARK SERVICE

NATIONAL REGISTER OF HISTORIC PLACES PROPERTY PHOTOGRAPH FORM




SEE INSTRUCTIONS IN HOW TO COMPLETE NATIONAL REGISTER FORMS TYPE ALL ENTRIES -- ENCLOSE WITH PHOTOGRAPH

| NAME | | | | |
|---------------|--|-----------------------|---------------|------------------------|
| HISTORIC | SEQUOYAH'S CABIN | | | |
| AND/OR COMM | ION Sequoyah's Cabin | | | 0.0 |
| LOCAT | ION | | | |
| CITY, TOWN | - | VICINITY OF | Oklahoma | Sequeyah |
| PHOTO CREDIT | REFERENCE Joseph S. Mendinghall | | DATE OF PHOTO | ⁹ July 1975 |
| NEGATIVE FILE | DAT Historic Sites Survey | , Washington, I | o.c. | |
| IDENTI | FICATION | | | |
| | /, DIRECTION, ETC. IF DISTRICT, GIVE B | UILDING NAME & STREET | | РНОТО NO. 3 |
| Landı | mark Plaque, looking s | outh | | |



> UNITED STATES DEPARTMENT OF THE INTERIOR NATIONAL PARK SERVICE

NATIONAL REGISTER OF HISTORIC PLACES PROPERTY PHOTOGRAPH FORM



SEE INSTRUCTIONS IN HOW TO COMPLETE NATIONAL REGISTER FORMS TYPE ALL ENTRIES -- ENCLOSE WITH PHOTOGRAPH

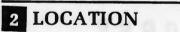
1 NAME

HISTORIC

SEQUOYAH'S CABIN

AND/OR COMMON

Sequoyah's Cabin



CITY, TOWN

VICINITY OF

Oklahoma

Sequoyah

PHOTO REFERENCE

PHOTO CREDIT

Joseph Scott Mendinghall

DATE OF PHOTO July 1975

NEGATIVE FILED AT

Historic Sites Survey, Washington, D.C.

IDENTIFICATION

DESCRIBE VIEW, DIRECTION, ETC. IF DISTRICT, GIVE BUILDING NAME & STREET View of the park from highway 101, looking east

PHOTO NO. 4